PROPOSED SILTY SAND AND QUARTZITIC SANDSTONE PEBBELS MINE ON A PORTION OF PORTION 2 OF THE FARM BONNE ESPERANCE 83, TULBAGH, WESTERN CAPE PROVINCE

FINAL BASIC ASSESSMENT REPORT



JANUARY 2025

REFERENCE NUMBER: WC30/5/1/3/2/10352MP

PREPARED FOR:

Power Construction (Pty) Ltd PO Box 129, Blackheath 7580

Tel: 021 907 1374

E-mail: nbezuidenhout@powergrp.co.za



PREPARED BY:

Greenmined Environmental Unit MO1, Office No 37 AECI Site, Baker Square Paardevlei De Beers Avenue Somerset West 7130

Tel: 021 851 2673 Cell: 084 5855706 Fax: 086 546 0579

E -mail: sonette.s@greenmined.co.za



EXECUTIVE SUMMARY

The Applicant, Power Construction (Pty) Ltd has applied for environmental authorization (EA) and a mining permit to extract silty sand and quartzitic sandstone pebbles from Portion 2 of the Bonne Esperance Farm 83 in Tulbagh, Western Cape Province. The proposed mining operation spans approximately 5 hectares over an undisturbed area of the farm, which is occasionally used for agricultural purposes.

The mining activity is planned to supply construction materials to regional projects, including the Berg and Zen Wind Farms, as well as other infrastructure developments in the Gouda and Tulbagh areas. The operation is anticipated to last a minimum of two years, with an option for an additional three-year extension. Earth-moving equipment will be used to excavate the in-situ materials, which will be hauled to an on-site mobile crushing and screening plant for processing into various grades. Once processed, materials will be stockpiled and subsequently transported to clients via tipper trucks. All activities will occur within the boundaries specified in the mining permit.

This project aims to enhance the local construction supply chain, supporting ongoing and future infrastructure projects in the area. By establishing a reliable local source of high-quality construction materials, the borrow pit will help reduce transportation costs, improve efficiency, and contribute to the economic growth and development of the region.

The proposed project triggers listed activities in terms of the National Environmental Management Act, 1998 (Act 107 of 1998) and the Environmental Impact Assessment Regulations 2014 (as amended 2017) and therefore requires an environmental impact assessment (basic assessment process) that assess project specific environmental impacts and alternatives, consider public input, and propose mitigation measures, to ultimately culminate in an environmental management programme that informs the competent authority (Department of Mineral Resources and Energy) when considering the environmental authorisation. This report, the Draft Basic Assessment Report, forms part of the departmental requirements and presents the first report of the EIA process.

Site Alternative 1 (Preferred and Only Site Alternative):

Site Alternative 1 (S1) (Preferred Alternative and only site alternative): The applicant has applied for a 5-hectare mining permit to extract silty sand and quartzitic sandstone pebbles on Portion 2 of the farm Bonne Esperance 83, located in Tulbagh, Western Cape Province. The proposed mining site is situated on an undisturbed area of the farm, which is currently used for wheat fields and occasional cattle grazing. This location was chosen as the preferred site due to its minimal disturbance to active

farming areas and its natural concentration of high-quality sandstone pebbles, essential for the project.

Alternative areas on the farm were considered but found unsuitable due to environmental and agricultural concerns. These areas either support sensitive renosterveld vegetation or have better agricultural potential, making them less appropriate for mining activities. Additionally, they lack the quality and concentration of sandstone pebbles required, further confirming Site Alternative 1 as the most viable and preferred option.

An alternative layout for the borrow pit, has been assessed in the pre application phase – Site Alternative 2 but not found viable as explained below.

Site Alternative 2:

Site Alternative 2 (S2) was evaluated for the proposed mining activity but was found unsuitable due to environmental and practical concerns. Unlike Site Alternative 1, which is located on an inactive part of the farm used for wheat fields and occasional cattle grazing, Site Alternative 2 lacks both the environmental stability and the concentration of high-quality silty sand and quartzitic sandstone pebbles required for the project.

While technically feasible to develop a borrow bit at Site Alternative 2, the associated environmental impact and potential disturbances are significantly higher, with no substantial benefit justifying the use of this site over Site Alternative 1. Therefore, Site Alternative 1 remains the only viable option, offering minimal ecological disruption and ample resources necessary for mining activities.

No-go Alternative:

The removal of silty sand and quartzitic sandstone pebbles from the borrow pit will provide a reliable source of construction materials for nearby infrastructure projects, including the Berg and Zen Wind Farm projects and other regional developments. Establishing this borrow pit will contribute to the upgrading and maintenance of infrastructure in the Gouda and Tulbagh areas, creating efficiencies and reducing supply chain costs for construction projects. Without this local source, the construction industry would face limited supply options, potentially driving up costs due to longer transportation distances and reduced material diversity. Utilizing the borrow pit resources can therefore play a vital role in supporting regional growth and sustainability, reducing construction timelines, and making infrastructure development more cost-effective.

Public Participation Process:

In accordance with the timeframes stipulated in the EIA Regulations, as amended, the Draft Basic Assessment Report was compiled and will be distributed for comment and perusal to the I&AP's and stakeholders. A 30-day commenting period, ending 14 January 2025, was allowed for perusal of the documentation and submission of comments. The comments received on the DBAR were incorporated into this Final Basic Assessment Report (FBAR) to be submitted for decision making to DMRE.

During this public participation process the relevant stakeholders and I&AP's were informed of the project by means of an advertisement in Witzenberg Herald on 15 November 2024, and two on-site notices will be placed at visible locations, one on the farm boundary fence at the entrance, and another at the Gouda Public Library.

Basic Assessment Report:

The basic assessment report identifies the potential positive and negative impacts that the proposed activity will have on the environment and the community as well as the aspects that may impact on the socio-economic conditions of directly affected persons and proposes possible mitigation measure that could be applied to modify / remedy / control / stop the identified impacts.

The key finding of the environmental impact assessment entail the following:

Topography:

- The natural topography of the proposed excavated area can be described lies in a region characterized by diverse topography, encompassing flat plains, rolling hills, and mountainous terrain. Positioned near the foothills of the Obiekwa and Winterhoek mountain ranges, Gouda is situated within the Breede River Valley, a notable geographic feature known for its fertile agricultural land and scenic landscapes.
- The area surrounding Gouda predominantly consists of low-lying, gently undulating plains which are utilized extensively for agriculture, especially for grain farming and vineyards. These plains are bordered by steep, rugged mountains that rise dramatically from the valley floor, creating a picturesque contrast and adding to the area's scenic value. The topography is also shaped by the Berg River, which flows northward and provides an essential water source, supporting both agricultural and ecological needs in the region.
- The site lies at an elevation of approximately 100 meters above sea level. This elevation places it
 within the relatively low-lying Breede River Valley, which is bordered by dramatic mountainous terrain

that influences the region's microclimates and landscape. The valley itself is characterized by flat to gently rolling plains, ideal for agriculture, with fertile soils supporting extensive grain farming and vineyards.

- The surrounding landscape includes the Obiekwa and Winterhoek mountain ranges to the east, with peaks reaching elevations of up to 1,500 meters above sea level, creating a stark contrast to the lowland plains where Gouda is situated. To the west of Gouda, the terrain begins to rise gradually as it approaches the foothills of the Elandskloof Mountains, with elevations climbing to around 500 meters above sea level. This varied elevation results in a range of slopes and microclimates that are essential to the agricultural productivity of the area.
- The Berg River, an important water source for agriculture, traverses the region and supports the unique ecosystems associated with this topography. The mixture of lowland plains and mountainous areas, along with the river valleys, creates a distinct and diverse landscape that shapes the economic and ecological characteristics of Gouda and its surrounding areas in the Western Cape.

Visual Characteristics:

• The viewshed analysis indicated that the proposed mining operation for silty sand and quartzitic sandstone pebbles will have a low visual impact. Although the mining area will be visible from the public road (R44), approximately 2.5 km away, the temporary nature and small scale of the excavation activities mean that the impact will be minimal. The mining will involve equipment similar to that used in farming operations, further blending into the agricultural landscape. Following successful rehabilitation of the site upon closure of the mine, no lasting visual impact is anticipated.

Air and Noise Quality:

• The proposed activity will contribute the emissions mechanical mining equipment to the receiving environment for the duration of the operational phase. Should the permit holder implement the mitigation measures proposed in this document and the EMPR the impact on the air quality of the surrounding environment is deemed to be of low significance and compatible with the current land use. The potential impact on the noise ambiance of the receiving environment is expected to be of low significance and representative of the traffic of the surrounding area.

Geology and Soil:

• The geology of the proposed borrow pit site is primarily composed of phyllite shale, schist, and greywacke from the Porterville Formation within the Malmesbury Group. Some areas are covered by alluvium, terrace gravel, and talus deposits on the midslopes. The site's soil classification falls within

the Db48 land type, characterized by moderately deep, medium-textured soils with a fairly uniform composition. These soils are generally suited for rainfed crop production but have limitations such as a high stone content, which reduces their water-holding capacity and may impact productivity in drier periods.

• According to the Agriculture Assessment Report (Appendix M), the specialist concluded that with effective mitigation measures, including careful soil management, erosion control, and post-mining rehabilitation, the impact on agricultural productivity can be minimized. These steps are essential to restoring the land for agricultural use and preserving its economic and ecological value within the region. Overall, while the proposed mining activities may temporarily alter the agricultural landscape, proper rehabilitation and management will allow for the sustainable use of the land in the future. Therefore, from an agricultural impact point of view, it is recommended that the development be approved.

Hydrology:

- The proposed application falls within a critical hydrological region characterized by its proximity to the Berg River, a key water resource that supports agriculture, industry, and ecological needs. The Department of Water and Sanitation (DWS) classifies the area within the Berg-Olifants Water Management Area (WMA), one of South Africa's primary water management regions. This WMA is managed to ensure sustainable water supply and quality, balancing the needs of urban development, agriculture, and conservation.
- The Berg River, originating in the Franschhoek Mountains and flowing northward, is the primary
 catchment area for Gouda. This river and its tributaries serve as an essential source of water, with
 Gouda specifically located within the Lower Berg sub-catchment. Water flow in this region is seasonal
 and influenced by winter rainfall, contributing to the river's variable flow rates and necessitating
 efficient water management.
- The proposed project does require a Water Use Authorisation in terms of Section 39 of the National Water Act, 1998 (Act No 36 of 1998). As per the Risk Matrix Assessment (please see Appendix M1). The assessment process indicated low-risk impacts, it's crucial to note that it was conducted without on-site verification. Given the potential for unforeseen ecological consequences, particularly regarding vegetation disturbance, water quality degradation, and sediment runoff, a cautious approach is necessary.
- Although the project may qualify for General Authorisation, it is imperative to implement robust mitigation measures and consider additional on-site verification to minimize environmental impact and ensure sustainable development. A non-prioritised man-made wetland is located within 500m of the

site. This wetland appears to be a small dam system considering the surrounding landscape characteristics, it is possible that the wetland system could extend into the site footprint. Although the extensive history of agricultural farming on the site would suggest that the wetland unit is likely to be highly degraded. Any water required for the implementation of the project will be sourced from a registered source and transported to site. Water required for the implementation of the project will be sourced from an authorised source and transported to site. Additionally, the farm owner has implemented stormwater management trenches alongside the crop fields, which border the proposed mining area. These trenches effectively manage stormwater flow and prevent runoff from affecting the mining site. Consequently, the mining activities will have no impact on these stormwater systems or surrounding agricultural land.

 All water required for the project will be sourced from an authorised source and transported to the site. This approach and the absence of nearby water impacts were confirmed by the Risk Matrix Assessment (refer to Appendix M1).

Mining, Biodiversity and Groundcover:

- Ground-truthing confirmed that the proposed mining footprint is located in an undisturbed and inactive area of the farm, currently used for wheat fields and occasional cattle grazing. This area has low agricultural potential due to its rocky surface, making it suitable for mining. Access to the mining site will be provided via an existing gravel road off the R44, with an additional entrance road of approximately 250 meters and internal haul roads to be constructed for site access. Haul roads will be extended as open-cast mining progresses and will be rehabilitated as part of the final site reinstatement.
- Trucks transporting materials will use the R44 for deliveries. With the applicant's commitment to
 implementing the mitigation measures proposed in the Environmental Management Programme
 (EMPr), the impact on vegetation and ground cover, as well as on current wheat and grazing activities,
 is anticipated to be of low significance.

Fauna

• Various small mammals and reptiles are likely to occur on the property. The fauna at the site will not be impacted by the proposed mining activities as they will be able to move away or through the site, without being harmed. Workers should be educated and managed to ensure that no fauna at the site is harmed. At this stage no resident protected or red data faunal species could be identified within the earmarked footprint. If the mining permission is approved, the farm owner will be contacted before the start of any activities to ensure the safety of the workers and the animals on the site. Workers will be informed and managed to ensure that no fauna at the site is harmed. The proposed mining area

has previously been used for cattle grazing; however, to prevent any potential incidents, the farm owner has agreed to move the cattle out of this area prior to the start of mining activities. This measure will help ensure the safety of both the cattle and workers on-site. No poaching or hunting of animals will be allowed. All construction vehicles must adhere to a low-speed limit (<40km/h) to avoid collisions with susceptible species such as snakes and tortoises. Trenches and deep excavations should not be left open for extended periods of time as fauna may fall in and become trapped in them. Trenches which are exposed should contain soil ramps allowing fauna to escape the trench.

Cultural and Heritage Environment:

Should the Applicant implement the mitigation measures proposed in the EMPr the impact of the proposed activity on the surrounding area in general is deemed to be of low significance. In light of this, a Heritage Impact Assessment was not deemed necessary by the heritage specialist.

Site Specific Infrastructure:

No infrastructure has been established on the property that can be affected by the proposed development.

During the environmental impact assessment process, the feasibility of the proposed site was assessed to identify fatal flaws that are deemed as severe as to prevent the activity continuing or warrant a site or project alternative. The outcome of the assessment showed that should the mitigation measures and monitoring programmes proposed in this document be implemented, no fatal flaws could be identified that prevents the activity continuing.

Environmental Management Programme (EMPR)

The EMPR provides a description of the impact management outcomes and closure objectives. It presents the impacts to be mitigated in their respective phases as well as stipulates the mitigation measures to be applied on site.

The financial provision amount that will be necessary for the rehabilitation of damages caused by the operation, both sudden closures during the normal operation of the project and at final, planned closure gives a sum of R 206 265,35.

LIST OF ABBREVIATIONS

BGIS Biodiversity GIS

ABSA Aquatic Biodiversity Specialist Assessment

CARA Conservation of Agricultural Resources Act, 1983 (Act No. 43 of 1983)

CBA Critical Biodiversity Area

DBAR Draft Basic Assessment Report

DEDEAT Department of Economic Development, Environmental Affairs and Tourism

DMRE Department of Mineral and Resources and Energy

DoT Department of Transport

DWS Department of Water and Sanitation

EA Environmental Authorisation

EAP Environmental Assessment Practitioner

ECO Environmental Control Officer

EIA Environmental Impact Assessment

EIA Regulations Environmental Impact Assessment Regulations, 2014 (as amended 2017)

EISC Ecological Importance and Sensitivity Category

EMPR Environmental Management Programme

FBAR Final Basic Assessment Report

FEL Front-end-loader

FSBP Western Cape Biodiversity Plan

GDP Gross Domestic Product

GNR Government Notice

I&AP's Interested and Affected Parties

MHSA Mine Health and Safety Act, 1996 (Act No. 29 of 1996)

MP Mining Permit

MPRDA Minerals and Petroleum Resources Development Act, 2002 (Act No. 28 of

2002)

NEMA National Environmental Management Act, 1998 (Act No. 107 of 1998)

NEM: AQA National Environmental Management: Air Quality Control Act, 2004 (Act No.

39 of 2004)

NEM:BA National Environmental Management: Biodiversity Act, 2004 (Act No. 10 of

2004)

NEM: WA National Environmental Management: Waste Act, 2008 (Act No. 59 of 2008)

NFEPA National Freshwater Ecosystem Priority Areas

NHRA National Heritage Resources Act, 1999 (Act No 25 of 1999)

NRTA National Road Traffic Act, 1996 (Act No. 93 of 1996)

NWA National Water Act, 1998 (Act No. 36 of 1998)

PCB's Polychlorinated Biphenyl

PCO Pest Control Officer

PPE Personal Protective Equipment
PSM Palaeontological Sensitivity Map

RA Risk Assessment

REC Recommended Ecological Category

S1 Site Alternative 1

SAHRA South African Heritage Resources Agency

SAHRIS South African Heritage Resources Information System

SAMBF South African Mining and Biodiversity Forum

USBM US Bureau of Mines

WMA Water Management Area

WULA Water Use Licence Application

TABLE OF CONTENTS

PART A	20
SCOPE OF ASSESSMENT AND BASIC ASSESSMENT REPORT	20
CONTACT PERSON AND CORRESPONDENCE ADDRESS	20
a) Details of: Greenmined Environmental	20
i) Details of the EAP	20
ii) Expertise of the EAP	20
(1) The qualifications of the EAP	20
(2) Summary of the EAP's past experience	20
b) Location of the overall Activity.	21
c) Locality map	21
d) Description of the scope of the proposed overall activity	22
i) Listed and specified activities	24
iii) Description of the activities to be undertaken	
e) Policy and Legislative Context	38
f) Need and desirability of the proposed activities.	
g) Motivation for the overall preferred site, activities and technology alternative	
h) Full description of the process followed to reach the proposed preferred alternatives w	
the site	53
i) Details of the development footprint alternatives considered	53
ii) Details of the Public Participation Process Followed	55
iii) Summary of issues raised by I&APs	61
iv) The Environmental attributes associated with the alternatives	76
(1) Baseline Environment	76
(a) Type of environment affected by the proposed activity	76
(b) Description of the current land uses	91
(c) Description of specific environmental features and infrastructure on the site	92
(d) Environmental and current land use map.	. 104
 Impacts and risks identified including the nature, significance, consequence, extent, duration and probability of the impacts, including the degree to which these impacts 	. 104
vi) Methodology used in determining and ranking the nature, significance, consequent extent, duration and probability of potential environmental impacts and risks;	
vii) The positive and negative impacts that the proposed activity (in terms of the initial layout) and alternatives will have on the environment and the community that may be	
affected	
viii) The possible mitigation measures that could be applied and the level of risk	
ix) Motivation where no alternative sites were considered	. 134
x) Statement motivating the alternative development location within the overall site	. 135

	Full description of the process undertaken to identify, assess and rank the impacts and activity will impose on the preferred site (In respect of the final site layout plan) through of the activity.	h the
j)	Assessment of each identified potentially significant impact and risk	. 148
k)	Summary of specialist reports	. 154
I)	Environmental impact statement	. 160
i)) Summary of the key findings of the environmental impact assessment;	. 160
ii	i) Final Site Map	. 164
	ii) Summary of the positive and negative impacts and risks of the proposed activity a dentified alternatives;	
	Proposed impact management objectives and the impact management outcomes lusion in the EMPr;	
n)	Aspects for inclusion as conditions of Authorisation	. 181
o)	Description of any assumptions, uncertainties and gaps in knowledge	. 181
p)	Reasoned opinion as to whether the proposed activity should or should not be authors 181	rised
i)	Reasons why the activity should be authorised or not	. 181
ii) Conditions that must be included in the authorisation	. 181
q)	Period for which the Environmental Authorisation is required.	. 181
r)	Undertaking	. 181
s)	Financial Provision	. 182
ij) Explain how the aforesaid amount was derived	. 182
ii	Confirm that this amount can be provided from operating expenditure	. 182
t)	Specific Information required by the competent Authority	. 182
	Compliance with the provisions of sections 24(4)(a) and (b) read with section 24 (3)(and (7) of the National Environmental Management Act (Act 107 of 1998). The EIA report must include the:	t
	(1) Impact on the socio-economic conditions of any directly affected person	
	(2) Impact on any national estate referred to in section 3(2) of the National Heritage Resources Act.	
u)	Other matters required in terms of section 24(4)(a) and (b) of the Act	. 185
PART E	3	. 188
ENVIR	ONMENTAL MANAGEMENT PROGRAMME REPORT	. 188
1. [DRAFT ENVIRONMENTAL MANAGEMENT PROGRAMME	. 188
a)	Details of the EAP,	. 188
b)	Description of the Aspects of the Activity	. 188
c)	Composite Map	. 188
d)	Description of impact management objectives including management statements	. 188
ij) Determination of closure objectives	. 188

	II)	Volume and rate of water use required for the operation	192
	iii) Has a water use licence has been applied for?	192
	iv) Impacts to be mitigated in their respective phases	194
	e)	Impact Management Outcomes	211
	f)	Impact Management Actions	215
	i)	Financial Provision	228
		(1) Determination of the amount of Financial Provision	228
		(a) Describe the closure objectives and the extent to which they have been aligned to the baseline environment described under the Regulation	
		(b) Confirm specifically that the environmental objectives in relation to closure have been consulted with landowner and interested and affected parties	228
		(c) Provide a rehabilitation plan that describes and shows the scale and aerial extent the main mining activities, including the anticipated mining area at the time of closure	
		(d) Explain why it can be confirmed that the rehabilitation plan is compatible with the closure objectives.	
		(e) Calculate and state the quantum of the financial provision required to manage an rehabilitate the environment in accordance with the applicable guideline	
		(f) Confirm that the financial provision will be provided as determined	236
		chanisms for monitoring compliance with and performance assessment against	
	envi	ironmental management programme and reporting thereon, including	
	g)	Monitoring of Impact Management Actions	237
	h)	Monitoring and reporting frequency	237
	i)	Responsible persons	237
	j)	Time period for implementing impact management actions	237
	k)	Mechanisms for monitoring compliance	237
	l) aud	Indicate the frequency of the submission of the performance assessment/environme it report.	
	m)	Environmental Awareness Plan	247
	i) eı	Manner in which the applicant intends to inform his or her employees of any nvironmental risk which may result from their work	247
	ii) eı	Manner in which risk will be dealt with in order to avoid pollution or the degradation of nvironment.	
	n)	Specific information required by the Competent Authority	249
2	. U	NDERTAKING	250
LIS	ΤΟΙ	F FIGURES	
(Pty	/) Ltd	: Satellite view of the proposed mining permit area (red polygon) of Power Construction (image obtained from Google Earth)	
rıgı	are 2	: Operation Plan of the proposed site	24

Figure 3: Satellite view showing the existing access road (orange line) to the proposed mining are	a
(red polygon)	. 29
Figure 4: Photos showing the existing entrance into the mining area	. 30
Figure 5: Satellite view showing the position of Site Alternative 1 (red polygon) with the viable	
access road (orange line) within the surrounding landscape	. 54
Figure 6: Statistical representation of the temperatures for the Tulbagh region (Chart obtained fror	m
https://www.worldweatheronline.com/tulbagh-weather-averages/western-cape/za.aspx)	. 76
Figure 7: Statistical representation of the precipitation for the Tulbagh region (Chart obtained from	
https://www.worldweatheronline.com/tulbagh-weather-averages/western-cape/za.aspx)	.77
Figure 8: Statistical representation of the wind speed for the Tulbagh region (Chart obtained from	
https://www.worldweatheronline.com/tulbagh-weather-averages/western-cape/za.aspx)	.77
Figure 9: Elevation profile showing the topography between the proposed mining footprint (yellow	1
ine) and the town of Gouda. (Image obtained from Google Earth)	
Figure 10: Geology map of the area around the proposed quarry (blue polygon). (Image obtained	t
	.80
Figure 11: Map showing the proposed mining footprint (purple polygon) and Klein Berg River.	
(Image obtained from BGIS)	.81
Figure 12: The Mining and Biodiversity importance map with the proposed mining footprint indicat	:ed
by the purple polygon. Light brown – moderate biodiversity importance, moderate risk for mining,	
ight brown – moderate biodiversity Importance, moderate risk for mining (image obtained from the	е
- I	. 82
Figure 13: Western Cape Biodiversity Conservation Plan showing the mining area (yellow polygor	,
(Image obtained from BGIS Map Viewer – Western Cape Conservation Plan)	. 83
Figure 14: National vegetation cover map showing the mining area within the Swartland Alluvium	
Fynbos threatened terrestrial ecosystem (FFa 3) (light pink) Swartland Shale Renosterveld	
threatened terrestrial ecosystem (FRs 9) (Grey). (Image obtained from BGIS Map Viewer – Natior	
J 1/	. 85
Figure 15: Screenshot from the SAHRIS palaeo-sensitivity map showing the location of the	
proposed mining area (yellow polygon) Background colours indicate the following degrees of	
sensitivity: red = very highly sensitive; orange/yellow = high; green = moderate; blue = low; grey =	
nsignificant/zero. (Source: https://sahris.sahra.org.za/map/palaeo)	
Figure 16: 2021 Ward Demarcation/Location of Drakenstein Municipality (ward 31 is applicable to	
this application. (Information extracted the Drakenstein Local Municipality Integrated Developmen	
,	.88
Figure 17: Household Composition by Ethnic Group (Information extracted the Drakenstein Local	
Municipality Integrated Development Plan – 2024/25 Amendment.) - Source: Quantec Research,	
2023	.88
Figure 18: Socio-Economic (Information extracted the Drakenstein Local Municipality Integrated	
Development Plan – 2024/25 Amendment.) - Source: Quantec Research, 2023	
Figure 19: Gross Value Added per Economic Sector within Drakenstein - Source: Statistics South	
	.90
Figure 20: Elevation profile of the proposed mining footprint (Image obtained from Google Earth).	93
Figure 21: Viewshed of the proposed mining footprint where the green shaded areas show the	
positions from where the mining area (Proposed mining area) will be visible. (Image obtained from	
	.94
Figure 22: The Mining and Biodiversity importance map with the proposed mining footprint indicat	.ea
by the purple polygon. Light brown – moderate biodiversity importance, moderate risk for mining,	_
ight brown – moderate biodiversity Importance, moderate risk for mining (image obtained from the	
BGIS Map Viewer – Mining Guidelines).	
Figure 23: Various photos representative of the proposed development site and surrounds, which	
aim to show the site-specific vegetation and its condition. A and B represent the farmland plant community type "variant A" information obtained from the Terrestrial Biodiversity Impact	
· · · · · · · · · · · · · · · · · · ·	100
NOOCOUNTE I NOOTE I ANDUNIUM IVIL I	· UU

as well as ge	ant communities that were observed in the proposed development site and surreneral site ecology and other relevant information information obtained from todiversity Impact Assessment Report (Appendix M2),	he
LIST OF TA	ABLES	
Table 1: Locat	tion of the proposed project	21
Table 2: Listed	d and specified activities triggered by the associated mining activities	24
	Coordinates of the proposed mining footprint	
	y and Legislative Context	
Table 5: Need	and desirability determination.	41
Table 6: GPS	Coordinates of Site Alternative 1 (preferred and only site alternative)f the I&AP's and stakeholders that were notified of the proposed silty sand and quartziti	53
	bbles mine project	
	comparing the required methods with the public participation process of this project	
	mary of issues raised by IAPs	
Table 10: Aqu	atic characteristics of the greater study area	81
Table 11: Land	d uses and/or prominent features that occur within 500 m radius of S1	91
	le to be used to obtain an overall rating of severity, taking into consideration the various	
	eria for the rating of duration	
	eria for the rating of extent / spatial scale.	
	mple of calculating overall consequence.	
	eria for the rating of frequency	
Table 17: Crite	eria for the rating of probability	117
Table 18: Exa	mple of calculating overall likelihood	117
	ermination of overall environmental significance.	
	cription of environmental significance and related action required.	
	essment of each identified potentially significant impact and risknmary of specialist reports	
	ntial negative impacts with a low-medium or higher significance/risk	
	posed impact management objectives and the impact management outcomes for inclus	
EMPR		166
Table 25: Impa	act to be mitigated in their respective phases	194
	act Management Outcomes	
	act Management Actions	
	culation of closure cost hanisms for monitoring compliance with and performance assessment against the EMF	
	eon	
LIST OF AF	PPENDICES	
Appendix A	Regulation 2.2 Mine Plan	
Appendix B	Locality and Surrounding Land Use Map	
Appendix C	Site Activities Map	
Appendix D	Screening Report	
Appendix E	Rehabilitation Plan	
Appendix F	Proof of Public Participation	
Appendix G	Supporting Impact Assessment	
Appendix I	Financial and Technical Ability	
Appendix I	Invasive Plant Species Management Plan	
Appendix J	Photographs of the site	
Appendix K	CV and Experience Record of EAP	
Appendix L	Closure / Rehabilitation Plan	

Appendix M Agriculture Impact Assessment
Appendix M1 DWS Risk Matrix Assessment

Appendix M2 Terrestrial Biodiversity Impact Assessment

Appendix M3 Notice of intent to develop

Appendix M4 Land Use Planning Application

Appendix N Site Sensitivity Report



BASIC ASSESSMENT REPORT And

ENVIRONMENTAL MANAGEMENT PROGRAMME REPORT

SUBMITTED FOR ENVIRONMENTAL AUTHORIZATION IN TERMS OF THE NATIONAL ENVIRONMENTAL ACT, 1998 AND THE NATIONAL ENVIRONMENTAL MANAGEMENT WASTE ACT, 2008 IN RESPECT OF LISTED ACTIVITIES THAT HAVE BEEN TRIGGERED BY APPLICATIONS IN TERMS OF THE MINERAL AND PETROLEUM RESOURCES DEVELOPMENT ACT, 2002 (MPRDA) (AS AMENDED).

NAME OF APPLICANT: Power Construction (Pty) Ltd

TEL NO: Tel: 021 907 1374

FAX NO: N/A

POSTAL ADDRESS: PO Box 129, Blackheath 7580

PHYSICAL ADDRESS: Corner of Strand (R102) and Wimbledon Roads,

Blackheath

FILE REFERENCE NUMBER SAMRAD: WC30/5/1/3/2/10352MP

IMPORTANT NOTICE

In terms of the Mineral and Petroleum Resources Development Act (Act 29 of 2002) as amended), the Minister must grant a prospecting or mining right if among others the mining "will not result in unacceptable pollution, ecological degradation or damage to the environment".

Unless an Environmental Authorisation can be granted following the evaluation of an Environmental Impact Assessment and an Environmental Management Programme report in terms of the National Environmental Management Act (Act 107 of 1998) (NEMA), it can be concluded that the said activities will not result in unacceptable pollution, ecological degradation or damage to the environment.

In terms of section 16(3)(b) of the EIA Regulations, 2014, any report submitted as part of an application must be prepared in a format that may be determined by the Competent Authority and in terms of section 17(1)(c) the competent Authority must check whether the application has taken into account any minimum requirements applicable, or instructions or guidance provided by the competent authority to the submission of applications.

It is therefore an instruction that the prescribed reports required in respect of applications for an environmental authorisation for listed activities triggered by an application for a right or a permit are submitted in the exact format of, and provide all the information required in terms of, this template. Furthermore, please be advised that failure to submit the information required in the format provided in this template will be regarded as a failure to meet the requirements of the Regulation and will lead to the Environmental Authorisation being refused.

It is furthermore an instruction that the Environmental Assessment Practitioner must process and interpret his/her research and analysis and use the findings thereof to compile the information required herein. (Unprocessed supporting information may be attached as appendices). The EAP must ensure that the information required is placed correctly in the relevant sections of the Report, in the order, and under the provided headings as set out below, and ensure that the report is not cluttered with un-interpreted information and that it unambiguously represents the interpretation of the applicant.

OBJECTIVE OF THE BASIC ASSESSMENT PROCESS

The objective of the basic assessment process is to, through a consultative process-

- (a) determine the policy and legislative context within which the proposed activity is located and how the activity complies with and responds to the policy and legislative context;
- (b) identify the alternatives considered, including the activity, location, and technology alternatives;
- (c) describe the need and desirability of the proposed alternatives,
- (d) through the undertaking of an impact and risk assessment process inclusive of cumulative impacts which focused on determining the geographical, physical, biological, social, economic, heritage, and cultural sensitivity of the sites and locations within sites and the risk of impact of the proposed activity and technology alternatives on these aspects to determine:
 - (i) the nature, signification, consequence, extent, duration, and probability of the impacts occurring to; and
 - (ii) the degree to which these impacts -
 - (aa) can be reversed.
 - (bb) may cause irreplaceable loss of resources; and
 - (cc) can be managed, avoided or mitigated.
- (e) through a ranking of the site sensitivities and possible impacts the activity and technology alternatives will impose on the sites and location identified through the life of the activity to
 - (i) identify and motivate a preferred site, activity and technology alternative.
 - (ii) identify suitable measures to manage, avoid or mitigate identified impacts; and
 - (iii) identify residual risks that need to be managed and monitored.

PART A

SCOPE OF ASSESSMENT AND BASIC ASSESSMENT REPORT

1. CONTACT PERSON AND CORRESPONDENCE ADDRESS

a) Details of: Greenmined Environmental

In terms of the National Environmental Management Act, 1998 (Act No. 107 of 1998) (NEMA) the proponent must appoint an independent Environmental Assessment Practitioner (EAP) to undertake the Environmental Impact Assessment (EIA) of any activities regulated in terms of the Act. Power Construction (Pty) Ltd appointed Greenmined Environmental to undertake the study needed. Greenmined Environmental has no vested interest in Power Construction (Pty) Ltd or the proposed project and declares its independence as required by the Environmental Impact Assessment Regulations, 2014 (as amended April 2017) (EIA Regulations).

i) Details of the EAP

Name of the Practitioner: Mrs Sonette Smit (Senior Environmental Consultant)

Tel No.: 021 851 2673 Fax No.: 086 546 0579

E-mail address: sonette.s@greenmined.co.za

EAP Registration No: 2020/2467

ii) Expertise of the EAP.

(1) The qualifications of the EAP

(with evidence).

Mrs. S Smit has sixteen years of experience in environmental legal compliance audits, (GIS) geographic information system, mining right and permit applications and applications for environmental authorisations & Water use applications. Please find full CV attached in Appendix K.

(2) Summary of the EAP's past experience.

(In carrying out the Environmental Impact Assessment Procedure)

Sonette Smit is an Environmental Consultant with 17 years' experience in the environmental sector. She specialized in the last 12 years in the mining sector where she conducted mining related reports and programs. She has also been involved in several other environmental and water use application projects where

she compiled environmental management plans, environmental impact assessments, environmental audits, IWULA's/IWWMP's.

Mrs. S Smit is a registered Environmental Assessment Practitioner (registration no: 2020/2467) with EAPASA (Environmental Assessment 19 Practitioners Association of South Africa) since 2020. See a list of past projects attached as Appendix K.

b) Location of the overall Activity.

Table 1: Location of the proposed project.

Table 1. Legalien et line proposed project.				
Farm Name:	Portion 2 of the farm Bonne Esperance 83, Tulbagh, Western Cape Province.			
Application area (Ha)	5 ha			
Magisterial district:	Tulbagh			
Distance and direction from the nearest town	±11 km northwest of Gouda. Using the R44, head northwest for approximately 11.2km. Turn right on the gravel road towards Naledi Resort. Continue for 3.1km. The entrance to the proposed mining area will be found on the right.			
21-digit Surveyor General Code for each farm portion	C0750000000008300002			

c) Locality map

(show nearest town, scale not smaller than 1:250000).

The requested map is attached as Appendix B.



Figure 1: Satellite view of the proposed mining permit area (red polygon) of Power Construction (Pty) Ltd (image obtained from Google Earth).

d) Description of the scope of the proposed overall activity.

Provide a plan drawn to a scale acceptable to the competent authority but not less than 1:10 000 that shows the location, and area (hectares) of all aforesaid main and listed activities, and infrastructure to be placed on site

Power Construction (Pty) Ltd applied for a mining permit to mine 5 ha of a portion of portion 2 of the farm Bonne Esperance 83, Tulbagh, Western Cape Province.

The proposed mining footprint will be 5 ha and will be developed over an inactive area of the farm occasionally used for agriculture (wheat fields / cattle grazing). The mining method will make use of loading insitu material by means of earth moving equipment. Areas to be opened at any given time will be approximately 1 – 1,5ha whereafter it will be rehabilitated before moving on to the next section. The material will be loaded and hauled to the mobile crushing / screening plant where it will be screened to various sized stockpiles and transported to clients via tipper trucks. The silty sand and quartzitic sandstone pebbles will be stockpiled until it is transported from site. All mining related activities will be contained within the approved mining permit boundaries.

The proposed mining area is approximately 5 ha is extent and the applicant, intents to win material from the area for at least 2 years with a possible extension of another 3 years. The silty sand and quartzitic sandstone pebbles to be removed from the borrow pit will be used for construction industry in the vicinity by providing material to the Berg and Zen Wind Farm projects and other related and non-related projects in the area. The proposed borrow pit will therefore contribute to the upgrading / maintenance of infrastructure and building contracts in and around the Gouda / Tulbagh area.

The mining activities will consist out of the following:

- Stripping and stockpiling of topsoil (whatever minimal soil material can be stripped from the rocky terrain);
- Excavating / Loading of insitu material;
- Crushing and screening;
- Stockpiling and transporting;
- Sloping and landscaping upon closure of the site; and replacing the topsoil (whatever minimal soil material can be stripped from the rocky terrain).

The mining site will contain the following:

- Excavating / loading equipment;
- Earth moving equipment;
- Mobile Crushers;
- Access Roads:
- Site office (Container);
- Site vehicles;
- Parking area for visitors and site vehicles;
- Ablution facilities (Chemical toilets).

The proposed project will not require any additional electricity connections, as power will be supplied, when needed, by generators. All diesel storage will be below the threshold as mentioned in the EIA regulations of the National Environmental Management Act, 1998 (Act No 107 of 1998) as amended.

Access to the proposed mining area will be via an existing gravel road of the R44. An entrance road (250m) and internal/haul roads will be constructed to access the mining area.

Haul roads will be extended as the open cast mining progress and will be rehabilitated as part of the final reinstatement of the area. Trucks delivering the materials to the destinations will make use of the R44.

Any water required for the implementation of the project will be sourced and transported to site.



Figure 2: Operation Plan of the proposed site.

See attached as Appendix C a copy of the site activities map for the proposed project.

i) Listed and specified activities

Table 2: Listed and specified activities triggered by the associated mining activities

NAME OF ACTIVITY (E.g. For prospecting – drill site, site camp, ablution facilities, accommodation, equipment storage, sample storage, site office, access route etc etc E.g. for mining – excavations, blasting, stockpiles, discard dumps or dams, Loading, hauling and transport, Water supply dams and boreholes, accommodation, offices, ablution, stores workshops, processing plant, storm water control, berms, roads, pipelines, power lines, conveyors, etcetc)	Aerial extent of the activity Ha or m ²	ACTIVITY Mark with an X where applicable or affected	APPLICABLE LISTING NOTICE (GNR 324, GNR 325, GNR 326 OR GNR 327)	
Demarcation of site with visible beacons.	5 ha	N/A	Not listed	
Stripping and stockpiling of topsoil (whatever minimal soil material can be stripped from the rocky terrain).	Mining Area 5 ha Access Road ±250m	X	GNR 983 Listing Notice 1 Activity 21: Any activity including the operation of that activity which requires a mining permit in terms of section 27 of the Mineral and Petroleum Resources Development Act, as well as any other applicable activity as contained in this Listing Notice or in Listing Notice 3 of 2014, required to exercise the mining permit.	
Excavation, loading and hauling to the processing area.	±1 ha	X		
Stockpiling and transportation of material from site	±0,5 ha	Х		
Sloping and landscaping upon closure of the mining area.	5 ha	×	N/A	

iii) Description of the activities to be undertaken

(Describe Methodology or technology to be employed, including the type of commodity to the prospected/mined and for a linear activity, a description of the rout of the activity)

Project Overview

Power Construction (Pty) Ltd is proposing an open-cast mining operation on a 5-hectare section of Bonne Esperance Farm 83 in Tulbagh, Western Cape. The target materials, silty sand and quartzitic sandstone pebbles, are intended to support construction projects in the region, including the Berg and Zen Wind Farms, and other infrastructure developments in Gouda and Tulbagh.

The mining activities will consist out of the following:

- Stripping and stockpiling of topsoil (whatever minimal soil material can be stripped from the rocky terrain);
- Excavating / Loading of insitu material;
- Crushing and Screening
- Stockpiling and transporting;
- Sloping and landscaping upon closure of the site; and replacing the topsoil (whatever minimal soil material can be stripped from the rocky terrain).

The mining site will contain the following:

- Excavating / loading equipment;
- Earth moving equipment;
- Mobile Crusher
- Access Roads:
- Site office (Container);
- Site vehicles;
- Parking area for visitors and site vehicles;
- Ablution facilities (Chemical toilets).

Commodity and Extraction Method

The operation will extract silty sand and quartzitic sandstone pebbles, prized for their durability and suitability as concrete aggregates and road base materials. Mining will employ open-cast methods, using earth-moving equipment to excavate and transport materials. These will be processed on-site at a mobile crushing and screening plant to produce various aggregate sizes for construction purposes. Each section of up to 1-1.5 hectares will be mined and rehabilitated before moving to the next.

Site Access and Transportation

Access to the site will utilize an existing gravel road from the R44, with minimal additional infrastructure required. A 250-meter entrance and internal haul roads will be constructed to facilitate material movement within the site. Tipper trucks will transport materials along these internal roads and use the R44 to reach delivery destinations. The transport plan minimizes impact on surrounding areas, utilizing low-speed limits and dust control measures to protect local fauna.

Environmental Management and Rehabilitation

An Environmental Management Programme (EMPr) is in place to mitigate dust, manage vegetation, and reduce environmental disruption. This includes ongoing rehabilitation, with topsoil replacement (whatever minimal soil material can be stripped from the rocky terrain) to restore the site after each section is mined. Upon completion, a final rehabilitation phase will be conducted before a closure application is submitted to the Department of Mineral Resources and Energy (DMRE), ensuring compliance with section 43(4) of the MPRDA, 2002, and Government Notice 940 of NEMA, 1998.

Project Phases

Should the MP be issued, and the mining of silty sand and quartzitic sandstone pebbles be allowed, the proposed project will comprise of activities that can be divided into three key phases (discussed in more detail below) namely the:

The project consists of three key phases:

Site Establishment: Involves marking the mining area, clearing vegetation, and stockpiling topsoil (whatever minimal soil material can be stripped from the rocky terrain). Necessary machinery and equipment will be introduced to the site.

Operational Phase: Extraction of silty sand and quartzitic sandstone pebbles via opencast mining. Materials will be screened and stockpiled for transport to clients.

Decommissioning and Rehabilitation: Includes site landscaping, top dressing, and removal of all infrastructure and waste. Weed and invasive species clearing will occur as mandated by the National Environmental Management: Biodiversity Act (NEMBA). Following rehabilitation, a closure application will be submitted in compliance with the MPRDA and NEMA regulations.

- Rehabilitation of the surface area shall entail landscaping, levelling, top dressing, land preparation, seeding (if required), and weed / alien clearing.
- All infrastructures, equipment, and other items used during the mining period will be removed from the site (section 44 of the MPRDA).
- Waste material of any description, including receptacles, scrap, rubble, and tyres, will be removed entirely from the mining area and disposed of at a recognised landfill facility. It will not be permitted to be buried or burned on the site.
- [A] holder of waste must, within the holder's power, take all reasonable measures
 to manage waste in such a manner that it does not endanger health or the
 environment or cause a nuisance through noise, odour or visual impacts.
- Weed / Alien clearing will be done in a sporadic manner during the life of the mining activities. Species categorised as weeds according to the National Environmental Management: Biodiversity Act (Act No. 10 of 2004) [NEMBA] Alien and Invasive Species Regulation GNR 598 and 599 of 2014 Species regarded as need to be eradicated from the site on final closure.
- Final rehabilitation shall be completed within a period specified by the Regional Manager. Once the mining area was rehabilitated, the mining permit holder will submit a closure application to the DMRE in accordance with section 43(4) of the MPRDA, 2002. The Closure Application will be submitted in terms of Regulation 62 of the MPRDA, 2002, and Government Notice 940 of NEMA, 1998 (as amended).

Table 3: GPS Coordinates of the proposed mining footprint.

	DEGREES, MINUTES, SECONDS		DECIMAL DEGREES	
NUMBER	LAT (S)	LONG (E)	LAT (S)	LONG (E)
Α	33°13'29.816"S	19°0'11.045"E	-33.224949°S	19.003068°E
В	33°13'31.53"S	19°0'18.173"E	-33.225425°S	19.005048°E
С	33°13'39.889"S	19°0'15.642"E	-33.227747°S	19.004345°E
D	33°13'38.658"S	19°0'9.623"E	-33.227405°S	19.002673°E
Е	33°13'46.715"S	19°0'7.974"E	-33.229643°S	19.002215°E
F	33°13'46.661"S	19°0'7.787"E	-33.229628°S	19.002163°E
G	33°13'29.816"S	19°0'11.045"E	-33.224949°S	19.003068°E
Α	33°13'29.816"S	19°0'11.045"E	-33.224949°S	19.003068°E

The proposed project will not require any additional electricity connections, as power will be supplied, when needed, by generators. All diesel storage will be below the threshold as mentioned in the EIA regulations of the National Environmental Management Act, 1998 (Act No 107 of 1998) as amended.

Any water required for the implementation of the project will be sourced from authorised sources.

PHASES OF THE PROJECT

1. Site Establishment Phase:

Site establishment entails the demarcation of the mining boundaries, clearance of vegetation and stripping and stockpiling of topsoil (whatever minimal soil material can be stripped from the rocky terrain if needed) from the mining area. The proposed mining site lacks significant topsoil, as it is characterized by a rocky terrain previously under cultivation for wheat. Due to the minimal natural topsoil layer, any rehabilitation efforts will not involve extensive topsoil replacement. Instead, rehabilitation will focus on redistributing whatever minimal soil material can be stripped during mining operations. This approach ensures that the disturbed areas are stabilized and prepared for future agricultural use or natural vegetation, while adhering to the limited soil resources available on-site. Followed by the introduction of the mining equipment as detailed below:

Demarcation of Mining Boundaries:

Pursuant to receipt of an Environmental Authorisation (EA) and Mining Permit (MP), and prior to site establishment, the boundaries of the mining area will be demarcated with visible beacons.

Access Road:

Access to the proposed mining area will be via an existing gravel road of the R44. An entrance road (250m) and internal/haul roads will be constructed to access the mining area.

Haul roads will be extended as the open cast mining progress and will be rehabilitated as part of the final reinstatement of the area. Trucks delivering the materials to the destinations will make use of the R44.



Figure 3: Satellite view showing the existing access road (orange line) to the proposed mining area (red polygon).



Figure 4: Photos showing the existing entrance into the mining area.

Clearing of Vegetation:

No bush clearing will be required for the proposed mining operations, as the site is minimally vegetated at present. The proposed 5-hectare mining footprint is situated in an inactive portion of the farm, which is occasionally used for agriculture, primarily wheat cultivation and cattle grazing. The area lacks significant topsoil, as it is characterized by rocky terrain with minimal soil coverage.

The method of mining will involve the direct loading of in-situ material using earth-moving equipment. Excavations will be limited to a maximum depth of 2 meters, avoiding the need for extensive disruption to the surface layer. Any soil material stripped from the rocky terrain will be stockpiled and redistributed during rehabilitation to stabilize the disturbed areas and promote recovery.

Given the site's rocky nature and limited topsoil, rehabilitation efforts will not include extensive topsoil replacement. Instead, the available soil will be strategically redistributed to prepare the area for potential future use, such as low-potential agricultural activities or natural vegetation regrowth. This approach prioritizes landform stabilization and erosion control, ensuring that the site remains safe and suitable for sustainable land use post-mining.

Topsoil Stripping:

Upon removal of vegetation, topsoil stripping will be limited to only the areas required during the operational phase of the activity. Normal practice involves removing the complete A-horizon, or topsoil layer, typically the top 100-200 mm of soil rich in organic matter. In cases where the topsoil layer is not clearly defined, the top 300 mm of soil would be stripped. Stripped topsoil is typically stockpiled in a berm no higher than 1.5 m along the boundary of the mining area, kept safe from contamination, flooding, or movement. If not naturally vegetated within six months, the berm would be seeded with indigenous grasses to stabilize the soil, preventing erosion and maintaining its viability for rehabilitation.

However, the proposed mining site lacks significant topsoil, as it is primarily rocky and cultivated for wheat. Given the minimal natural topsoil, rehabilitation will not involve extensive topsoil replacement. Instead, efforts will focus on redistributing whatever minimal soil material can be stripped from the rocky terrain. This approach aims to stabilize disturbed areas and prepare them for potential future agricultural use or natural regrowth, given the limited soil resources available on-site.

Introduction of Mining Machinery:

The mining site will contain the following:

- Excavating equipment;
- Earth moving equipment;
- Mobile crushing and screening plants;
- Site vehicles:

The Applicant will not construct/establish any permanent infrastructure (such as a workshop or storage facilities) within the permitted mining area.

2. Operational Phase:

During the operation phase, applicant will make use of loading insitu material by means of earth moving equipment. Areas to be opened at any given time will be approximately 1 – 1,5ha whereafter it will be rehabilitated before moving on to the next section. The material will be loaded and hauled to the mobile crushing / screening plant where it will be screened to various sized stockpiles and

transported to clients via tipper trucks. The silty sand and quarzitic sandstone pebbles will be stockpiled until it is transported from site. The contractor will make use of permanent employees, and any additional employees required will be sourced from the surrounding area and daily be transported to site. All activities will be contained within the boundaries of the site.

The mining activities will consist out of the following:

- Stripping and stockpiling of topsoil (whatever minimal soil material can be stripped from the rocky terrain);
- Excavating / Loading of insitu material;
- Crushing and Screening
- Stockpiling and transporting;
- Sloping and landscaping upon closure of the site; and replacing the topsoil (whatever minimal soil material can be stripped from the rocky terrain).

Water Use:

There is no need for washing of minerals for the proposed project. Dust generated on the access road will as far as possible be managed through alternative dust suppression methods to prevent the use of water for dust suppression.

These measures will include a combination of the following:

- The speed of all mining equipment/vehicles will be restricted to 40 km/h on the internal farm road to minimize dust generation;
- When the truck leaves the mining area it will be covered (e.g. shade cloth material) to minimise windblown dust from the loads;
- The Applicant will attempt to lessen denuded areas (dust source) to the absolute minimum.

Under very windy/dusty conditions the permit holder might have to substitute the above-mentioned dust suppression methods with the spraying of water, in that instance, water will be sourced from authorised sources and transported by water truck to moisten the problem area. The water truck driver will receive the necessary training to prevent water wastage. Should additional water be required at any stage of the process, water will be sourced from an authorised source and transported to site.

Electricity:

The proposed project will make use of generators for power supply.

Waste Handling:

Due to the nature of the project, the small scale of the proposed operation, and the fact that no permanent infrastructure will be established, very little to no general waste will be generated as a direct result of the mining activities. Any waste generated during the operational phase, will be contained in a sealable refuse bin that will be removed from site and incorporated in an approved waste disposal system of the contractor.

Likewise, very little (if any) generation of hazardous waste is expected. Hazardous waste will mainly be the result of accidental spillages or breakdowns. Such contaminated areas will be cleaned up immediately (within two hours of the occurrence) and contaminated soil will be contained in designated hazardous waste containers to be removed daily to the hazardous waste storage area at a designated off-site workshop where it will be disposed of as part of the hazardous waste by a registered hazardous waste handling contractor.

The chemical toilets, to be placed on site, will be serviced by a registered contractor.

Servicing and Maintenance:

No workshop or wash bay will be established on site. Only minor servicing and emergency repairs of mining related equipment/machinery will take place if needed. No bulk storing of fuel (>30 000 I) will take place on site, and any chemicals needed at the site will be stored in accordance with the product specific safety data sheet specifications in temporary containers/secured cages.

Regular vehicle maintenance, repairs and services may only take place in a demarcated service area. If emergency repairs are needed on equipment not able to move to a workshop / service area, drip trays must be present. All waste products must be disposed of in a 200-litre closed container/bin to be

removed from the emergency service area to the workshop in order to ensure proper disposal.

A bio-remediation product, e.g oil cap, may be used to treat hydrocarbon spills. Treated soil may then be reused.

Decommissioning Phase:

The decommissioning phase will focus on restoring the 5-hectare borrow pit progressively, with rehabilitation occurring in sections of 1 to 1.5 hectares as mining proceeds. The primary closure objective is to render the site safe and suitable for agricultural use. With no buildings or infrastructure requiring demolition, rehabilitation will concentrate on stabilizing the landform and ensuring adequate drainage. The existing access road will be adapted as a drainage pathway to prevent water accumulation within the excavation area, guiding water flow naturally according to the surrounding topography.

In accordance with the DMRE's minimum closure objectives, the decommissioning will also involve clearing the processing area, removing stockpiled materials (which will not be further required by the landowner), site infrastructure, and equipment, and landscaping the disturbed areas. Since restoring the borrow pit to its original topography with fill material is impractical, the rehabilitation plan is to create a modest landscape feature. Unlike quarry benching, which is unnecessary in a borrow pit, the area will be contoured to blend with the natural landscape. Due to the limited topsoil, rehabilitation will prioritize redistribution of any available soil material. (see Appendix L for the Closure Plan).

The decommissioning activities will therefore consist of the following:

- Sloping and landscaping the borrow pit;
- Removing all stockpiled material (which will not be further required by the landowner):
- Removing all mining machinery and equipment from site;
- Landscaping all disturbed areas and replacing the topsoil (available soil) and
- Controlling/monitoring the invasive plant species.

The future land use of the proposed area will revert back to its previous state. The current state of the area is inactive previously used for agriculture (wheat fields / cattle grazing).

The applicant will comply with the minimum closure objectives as prescribed by the DMRE and detailed below:

Rehabilitation of the excavated area:

Rehabilitation of the proposed mining site will prioritize stabilizing and preparing disturbed areas for potential agricultural use or natural regrowth, considering the minimal topsoil available. Key elements of this plan are as follows:

Rehabilitation Process:

The operation will proceed in staged sections of approximately 1–1.5 hectares, with each section undergoing rehabilitation immediately after completion of mining activities in that area. Earthmoving equipment will handle in-situ material during operations, ensuring that disturbed areas are minimized. Given the rocky, low-topsoil nature of the site, topsoil recovery will be limited to stripping whatever minimal soil can be recovered from the rocky terrain. This soil will be stockpiled temporarily for later redistribution.

Topsoil Redistribution:

Although the site lacks substantial topsoil, any minimal amount of soil material recovered will be returned to its original depth after profiling the excavated areas with acceptable contours and erosion control measures. This redistribution will help stabilize the soil, reduce erosion, and foster natural regrowth or future agricultural use.

Erosion Control and Profiling:

Excavated areas will be contoured and graded to prevent erosion and promote natural water flow. These erosion control measures will also help prevent sediment runoff into nearby areas and support the overall stability of the rehabilitated sections.

Waste Management:

No waste material will be allowed to be deposited within the excavated areas. This will help maintain the integrity of the rehabilitated landscape and prevent any contamination that could hinder vegetation growth or future agricultural use.

Future Land Use Preparation:

This rehabilitation approach is tailored to prepare the land for either future agricultural use or natural regrowth, aligning with the site's existing land use and minimal soil resources. By focusing on stabilization and basic soil restoration, the site will be left in a condition that allows for flexible land use options post-rehabilitation.

This staged approach will ensure that each section is rehabilitated to acceptable standards before moving on to the next, facilitating a controlled, orderly rehabilitation process with ongoing oversight and soil management as required.

Rehabilitation of plant, office, and service areas:

Stockpiles must be removed during the decommissioning phase, the area ripped, and the topsoil (available soil as described above) returned to its original depth to provide a growth medium.

On completion of operations, all structures or objects shall be dealt with in accordance with section 44 of the Mineral and Petroleum Resources Development Act, 2002 (Act 28 of 2002):

- Where sites have been rendered devoid of vegetation/grass or where soils have been compacted owing to traffic, the surface shall be scarified or ripped.
- The site shall be seeded with a vegetation seed mix adapted to reflect the local indigenous flora (not applicable to this application).

Photographs of the plant, office and service areas, before and during the mining operation and after rehabilitation, shall be taken at selected fixed points and kept on record for the information of the DMRE Regional Manager.

On completion of mining operations, the surface of these areas, if compacted due to hauling and dumping operations, shall be scarified to a depth of at least 200mm and graded to an even surface condition.

If a reasonable assessment indicates that the re-establishment of vegetation is unacceptably slow, the DMRE Regional Manager may require that the soil be analysed and any deleterious effects on the soil arising from the mining operation be corrected and the area be seeded with a seed mix to his or her specification.

Final rehabilitation:

Rehabilitation of the surface area shall entail landscaping, levelling, top dressing, land preparation.

All mining equipment, and other items used during the mining period must be removed from the site (section 44 of the MPRDA).

Waste material of any description, including receptacles, scrap, rubble, and tyres, must be removed entirely from the mining area, and disposed of at a recognized landfill facility. It will not be permitted to be buried or burned on the site.

The management of invasive plant species must be done in a sporadic manner during the life of the mining activities. Species regarded as Category 1a and 1b invasive species in terms of NEM:BA (National Environmental Management: Biodiversity Act 10 of 2004 and regulations applicable thereto) will be eradicated from the site.

Final rehabilitation shall be completed within a period specified by the Regional Manager.

Once the mining area was rehabilitated the permit holder is required to submit a closure application to the Department of Mineral Resources and Energy in accordance with section 43(4) of the MPRDA, 2002 that states: "An application for a closure certificate must be made to the Regional Manager in whose region the land in question is situated within 180 days of the occurrence of the lapsing, abandonment, cancellation, cessation, relinquishment or completion contemplated in subsection (3) and must be accompanied by the prescribed environmental risk report". The Closure Application will be submitted in terms of Regulation 62 of the MPRDA, 2002, and Government Notice 940 of NEMA, 1998 (as amended).

e) Policy and Legislative Context

Table 4: Policy and Legislative Context.

APPLICABLE LEGISLATION AND GUIDELINES USED TO COMPILE THE REPORT (a description of the policy and legislative context within which the development is proposed including an identification of all legislation, policies, plans, guidelines, spatial tools, municipal development planning frameworks and instruments that are applicable to this activity and are to be considered in the assessment process)	REFERENCE WHERE APPLIED	HOW DOES THIS DEVELOPMENT COMPLY AND RESPOND TO THE LEGISLATION AND POLICY CONTEXT. (E.g. in terms of the National Water Act a Water Use License has/has not been applied for)
Conservation of Agricultural Resources Act, 1983 (Act No. 43 of 1983).	Part A(1)(h)(iv)(1)(a) Type of environment affected by the proposed activity: <i>Physical Environment – Geology and Soil.</i> Part A(1)(h)(viii) The possible mitigation measures that could be applied on the level of risk – <i>Management of invader plant species.</i>	The mitigation measures proposed for the site includes specifications of the CARA, 1983.
Mine Health and Safety Act, 1996 (Act No 29 of 1996) read together with applicable amendments and regulations thereto including relevant OHSA regulations.	Part A(1)(h)(viii) The possible mitigation measures that could be applied on the level of risk – Management of Health and Safety Risks.	The mitigation measures proposed for the site includes specifications of the MHSA, 1996
Mineral and Petroleum Resources Development Act, 2002, (Act No. 28 of 2002) read together with applicable amendments and regulations thereto. Section 27	Part A(1)(d) Description of the scope of the proposed overall activity	Application for a mining permit submitted to DMRE-WC. Ref No: WC30/5/1/3/2/10352MP
National Environmental Management Act,1998 (Act No. 107 of 1998) and the Environmental Impact Assessment Regulations, 2014 (as amended) GNR 983 Listing Notice 1 Activity 21: Environmental Impact Assessment Regulations Listing Notice 1 Activity 21: Any activity including the operation of that activity which requires a mining permit in terms of section 27 of the Mineral and Petroleum Resources Development Act, 2002 (Act No. 28 of 2002), as well as any other applicable activity as contained in this Listing Notice or in Listing Notice 3 of 2014, required to exercise the mining permit.	Part A(1)(d)(i) Listed and specified activities.	Application for environmental authorisation submitted to DMRE-WC. Ref No: WC30/5/1/3/2/10352MP
National Environmental Management: Air Quality Control Act, 2004 (Act No 39 of 2004) read together with applicable amendments and regulations thereto specifically the National Dust Control Regulations, GN No R827.	Part A(1)(h)(iv)(1)(a) Type of environment affected by the proposed activity – Air and Noise Quality.	The mitigation measures proposed for the site take into account the NEM: AQA, 2004 and the National Dust Control Regulations.

APPLICABLE LEGISLATION AND GUIDELINES USED TO COMPILE THE REPORT (a description of the policy and legislative context within which the development is proposed including an identification of all legislation, policies, plans, guidelines, spatial tools, municipal development planning frameworks and instruments that are applicable to this activity and are to be considered in the assessment process)	REFERENCE WHERE APPLIED	HOW DOES THIS DEVELOPMENT COMPLY AND RESPOND TO THE LEGISLATION AND POLICY CONTEXT. (E.g. in terms of the National Water Act a Water Use License has/has not been applied for)
	Part A(1)(h)(viii) The possible mitigation measures that could be applied on the level of risk – <i>Dust Handling</i> .	
National Environmental Management Act: Biodiversity Act, 2004 (Act No. 10 of 2004) read together with applicable amendments and regulations thereto.	Part A(1)(h)(iv)(1)(a) Type of environment affected by the proposed activity - Biological Environment Part A(1)(h)(viii) The possible mitigation measures that could be applied on the level of risk - Management of invader plant species.	The mitigation measures proposed for the site includes specifications of the NEM:BA, 2004.
National Environmental Management: Waste Act, 2008 (Act No 59 of 2008) read together with applicable amendments and regulations thereto. NEM: WA, 2008: National norms and standards for the storage of waste (GN 926)	Part A(1)(d)(ii) Description of the activities to be undertaken	The mitigation measures proposed for the site take into account the NEM: WA.
National Heritage Resources Act. 1999 (Act No 25 of 1999).	Part A(1)(h)(iv)(1)(a) Type of environment affected by the proposed activity – Human Environment	The mitigation measures proposed for the site includes specifications of the NHRA, 1999.
National Water Act, 1998 (Act No 36 of 1998) read together with applicable amendments and regulations thereto.	Part A(1)(h)(iv)(1)(a) Type of environment affected by the proposed activity – <i>Hydrology</i> . Part A(1)(h)(viii) The possible mitigation measures that could be applied on the level of risk.	The mitigation measures proposed for the site includes specifications of the NWA, 1998.
Public Participation Guideline in terms of the NEMA EIA Regulations	Part A(1)(h)(ii) Details of the Public Participation Process Followed	Public participation was conducted in accordance with the guidelines published in terms of the NEMA EIA Regulations

f) Need and desirability of the proposed activities.

(Describe Methodology or technology to be employed, including the type of commodity to the prospected/mined and for a linear activity, a description of the rout of the activity)

The increase in building, construction, and road maintenance and renewable energy projects in the vicinity of the property triggered the need of the Applicant to trade with the available silty sand and quartzitic sandstone pebbles from a permitted area. The proposed mining operation will entail the removal of silty sand and quartzitic sandstone pebbles, from an undisturbed area of the farm used for agriculture (wheat fields / cattle grazing).

The extraction of the mineral was determined to be a workable commercial prospect that will help diversify the uses of the site, converting it from idle farmland to small-scale mining.

The project will contribute to the local economy, both directly and indirectly through the multiplier effect that the project presence will create, as equipment and supplies are purchased locally, and wages are spent at local businesses, generating both jobs and income in the area.

The silty sand and quartzitic sandstone pebbles mined from the earmarked area will be sold to the building, construction, road maintenance industry and renewable energy projects in the vicinity of the property. The public will benefit from the planned site's silty sand and quartzitic sandstone pebbles mining since as it will help improve the region's road infrastructure, allowing drivers to pass through the district safely. Road improvement and upkeep are top priorities since they help South Africa's infrastructure network function better.

The need and desirability of the proposed project was assessed in terms of the National Department of Environmental Affairs' Guideline on Need and Desirability (first version published in terms of section 24J of the NEMA in 2014, and second version in 2017). The following table shows the questions that were considered in this regard.

Table 5: Need and desirability determination.

1. SECURING ECOLOGICAL SUSTAINABLE DEVELOPMENT AND USE OF NATURAL RESOURCES		
	How will this development impact on the ecological integrity of the area?	
Question	Response	Level of Desirability
How were ecological integrity considerations taken into account?	This assessment incorporated a comprehensive review of ecological integrity and biodiversity impacts, considering both the current state of the environment and the projected effects of the proposed mining activities. According to the Terrestrial Biodiversity Specialist Assessment (Appendix M1), the overall post-mitigation risk level for mining-related impacts was	Desirable
How will this development disturb or enhance ecosystems and/or result in the loss or protection of biological diversity?	assessed as low. Although the project activities pose low to moderate risks across the construction, operational, and decommissioning phases, all moderate risks can be mitigated to low through the implementation of recommended measures. These include erosion control, dust suppression, and limiting habitat disturbance. By adhering to these mitigation strategies,	
	the development is expected to minimize disturbances to local ecosystems and avoid significant impacts on biodiversity, thus preserving the ecological integrity of the area. This approach aligns with the guideline's objectives, ensuring that potential adverse effects on ecosystems are minimized and that the site's biological diversity is adequately protected throughout the	
	Also refer to: Part A(1)(d)(ii) Description of the activities to be undertaken – Clearing of Vegetation; Part A(1)(h)(iv)(1)(a) Type of environment affected by the proposed activity – Mining and Biodiversity; Part A(1)(h)(iv)(1)(a) Type of environment affected by the proposed activity – Biodiversity Conservation Areas; Part A(1)(h)(iv)(1)(a) Type of environment affected by the proposed activity – Groundcover; Part A(1)(h)(iv)(1)(c) Description of specific environmental features and infrastructure on the site – Site Specific Terrestrial	
	Biodiversity, Conservation Areas and Groundcover, Part A(1)(h)(viii) The possible mitigation measures that could be applied and the level of risk.	

Question	Response	Level of Desirability
	As discussed under $Part A(1)(g)(iv)(1)(a)$. Access to the proposed mining area will be via an existing gravel road of the R44. An entrance road (250m) and internal/haul roads will be constructed to access the mining area. Haul roads will be extended as the open cast mining progress and will be rehabilitated as part of the final reinstatement of the area. Trucks delivering the materials to the destinations will make use of the R44. Should the Applicant implement the mitigation measures proposed in the EMPr the impact of the proposed activity on the vegetation and groundcover in general is deemed to be of low significance.	
How will this development pollute and/or degrade the biophysical environment?	Considering all the findings of this report, no fatal flaws are evident for the proposed project, and development in the study area is considered acceptable. It is the opinion of the specialist that the proposed activities may be favourably considered, on the condition that all prescribed mitigation measures and supporting recommendations are strictly implemented. (Please see Appendix M2).	Highly Desirable
	Also refer to: Part A(1)(h)(viii) The possible mitigation measures that could be applied and the level of risk.	
What waste will be generated by this development?	The general waste to be generated at the mine will mainly consist of paper, plastic, tin, and/or glass from the office, workshop and processing area. All general waste will be contained in sealable refuse bins that will be placed at the office area until it is transported to a recognised general waste landfill site. A recognized contractor will service the chemical toilets and be responsible for the removal of the sewerage to a registered sewerage handling facility.	Highly Desirable
	As mentioned earlier, hazardous waste may result from accidental spillages/breakdowns. Such contaminated areas will immediately (within two hours of occurrence) be cleaned, and the contaminated soil will be contained in a designated hazardous waste container that will be kept in a bunded area with impermeable surface until it is removed from site by a registered	

Question	Response	Level of Desirability
	hazardous waste handling contractor to an approved facility. No waste will be disposed of, buried, burned or treated on the site.	
How will this development disturb or enhance landscapes and/or sites that constitute the nation's cultural heritage?	According to the Notice of Intent to Develop conducted by ASHA Consulting (Pty) Ltd (Appendix M3), the development of the proposed borrow pit on Portion 2 of the Farm Bonne Esperance 83 is expected to have the following impacts on landscapes and sites that constitute the nation's cultural heritage:	Highly Desirable
	Cultural and Historical Significance: The area near Gouda and Saron has historical value, including Saron's mission station established in the mid-19th century.	
	However, the mining site itself is located more than 4 km from this historical core and associated structures. As such, no significant impacts on these historical resources are anticipated.	
	Visual and Natural Landscapes:	
	The mountains east of the site are noted as visually significant cultural features. Nonetheless, the proposed development is relatively small in scale and temporary, suggesting minimal long-term visual disruption to these landscapes.	
	Archaeological and Paleontological Findings: Early Stone Age artefacts were found on-site, but their density is notably low, with only eight artefacts observed. Due to this	
	low density and the absence of significant finds compared to nearby projects, no substantial archaeological impact is expected.	
	Paleontological analysis indicated that the area lies on Quaternary sands and terrace gravels over older metamorphosed rocks of the Porterville Formation. These conditions suggest a very low probability of fossil preservation, thus posing minimal risk to	

Question	Response	Level of Desirability
	paleontological resources. A protocol for accidental fossil finds has been recommended to safeguard any unexpected discoveries during mining.	
	Overall, while the site is proximate to areas of cultural and natural significance, the proposed development is not expected to significantly disturb heritage resources.	
	In light of this, a Heritage Impact Assessment was not deemed necessary by the heritage specialist. (Please see Appendix M).	
How will this development use and/or impact on non-renewable natural resources?	The Gouda Borrow Pit development will impact non-renewable natural resources by providing vital materials like silty sand and quartzitic sandstone pebbles to the Berg and Zen Wind Farm projects, along with other construction, building, and road maintenance projects in the area. This borrow pit, with a resource of at least 80,000 cubic meters, will support these projects while helping to create jobs and boost the local economy. Because it is located close to the wind farm projects, transportation distances for materials are shorter, reducing environmental impact through decreased CO ₂ emissions, dust, road wear, and safety risks. The local economy will benefit directly and indirectly from this project through a "multiplier effect," as locally purchased equipment, supplies, and wages spent at area businesses create additional jobs and income. By improving the availability of road-building materials, this project will also support the public by contributing to the region's road infrastructure, enhancing safety and supporting South Africa's broader infrastructure network. It is foreseen that the mining permit holder could responsibly consume the silty sand and quartzitic sandstone pebbles resource on the property over a period of 5 years.	Desirable
How will this development use and/or impact on renewable natural resources and the ecosystem of which they are part?	It is proposed that approximately 90 000 litres of water will be needed per day during the dry months to manage dust emissions from the proposed operation. As mentioned earlier, the contractor will strive to manage dust generation through alternative suppression methods to restrict water use to the absolute minimum. The contractor will be encouraged to consider the use of	Desirable

Question	Response	Level of Desirability
	non-potable water for mining related activities. The use of solar power should also be considered as an alternative power source to the offices and/or workshops.	
How were a risk-averse and cautious approach applied in terms of ecological impacts?	If the proposed mitigation measures and monitoring programs, as proposed in this document, is implemented, it is believed that ecological impacts should be fully mitigated. Refer to the following sections: Part A(1)(d)(ii) Description of the activities to be undertaken; Part A(1)(h)(i) Details of the development footprint alternatives considered; Part A(1)(h)(iv) The environmental attributes associated with the alternatives; Part A(1)(i) Full description of the process undertaken to identify, assess and rank the impacts and risks the activity will impose on the preferred site (In respect of the final site layout plan) through the life of the activity; Part A(1)(l) Environmental impact statement.	Desirable
How will the ecological impacts resulting from this development impact on people's environmental right?	Should the mining activities be approved the potential visual-, dust-, and noise impacts associated with the proposed activity will be of low significance. If the proposed mitigation measures and monitoring programs, as proposed in this document, is implemented, it is believed that no environmental rights of the surrounding residents/public will be affected by the ecological impacts associated with the proposed activity.	Highly Desirable

Describe	the	linkages	and	depend	encies
between	humar	n wellbei	ng, I	ivelihoods	and
ecosystem services applicable to the area in					
question a	and hov	w the dev	elopm	ent's eco	logical
impacts will result in socio-economic impacts.					

Based on all of the above, how will this development positively or negatively impact on ecological integrity objectives/targets/considerations of the area?

Considering the need to secure ecological integrity and a healthy biophysical environment, describe how the alternatives identified, resulted in the selection of the "best practicable environmental option" in terms of ecological

considerations

If the proposed mitigation measures and monitoring programs, as proposed in this document, is implemented, it is believed that the mining activities will not affect the physical, psychological, cultural or social needs of the community in a negative manner, nor will it impact negatively on the socio-economic status of the area.

Desirable

2. PROMOTING JUSTIFIABLE ECONOMIC AND SOCIAL DEVELOPMENT

What is the socio-economic context of the area?

Question	Response	Level of Desirability
What is the socio-economic context of the area?	Please refer to Heading 2(h)(iv)(1)(a) Socio-economic Environment.	Highly Desirable
Considering the socio-economic context, what will the socio-economic impacts be of the	As mentioned earlier, should this mining permit be approved the applicant will be able to,	

development, and specifically also on the socio- economic objectives of the area?	 Provide employment opportunities. The people/businesses of Gouda / Tulbagh areas will benefit from diversification of silty sand and quartzitic sandstone pebbles sources which will result in competitive product costs. It will also diversify the income of the property as well as potential employees and clients. 	
How will this development address the specific physical, psychological, developmental, cultural and social needs and interests of the relevant communities?	If the proposed mitigation measures and monitoring programs, as proposed in this document, is implemented, it is believed that the mining activities will not affect the physical, psychological, cultural or social needs of the community in a negative manner, nor will it impact negatively on the socio-economic status of the area.	Highly Desirable
Will the development result in equitable impact distribution, in the short- and long-term?	The mining activities proposes to operate in a socially and economically sustainable manner during both the short- and long term.	Highly Desirable
In terms of location, describe how the placement of the proposed development will contribute to the area.	As mentioned above the proposed area is over an undisturbed area of the farm used for agriculture (wheat fields / cattle grazing) with low agricultural potential due to the rocky surface, after consultation with the landowner the application footprint extends into an area with extremely low agricultural potential. The proposed project will not necessitate the loss of agricultural field with high potential to the landowner. Access to the proposed mining area will be via an existing gravel road of the R44. An entrance road (250m) and internal/haul roads will be constructed to access the mining area. Haul roads will be extended as the open cast mining progress and will be rehabilitated as part of the final reinstatement of the area. Trucks delivering the materials to the destinations will make use of the R44. Should the Applicant implement the mitigation measures proposed in the EMPr the impact of the proposed activity on the surrounding area in general is deemed to be of low significance thereby keeping the impact on the receiving environment as low as possible.	Highly Desirable
How were a risk-averse and cautious approach applied in terms of socio-economic impacts?	No negative socio-economic impacts could, at this stage, be identified that cannot be managed through the implementation of mitigation measures.	Highly Desirable
How will the socio-economic impacts resulting from this development impact on people's environmental right?	As mentioned in Heading 3(j)(1) Impact on the socio-economic condition of any directly affected person, the activity may have an impact on the visual characteristics of the surrounding environment and may potentially affect air quality and possibly the noise ambiance of the study area. However, should the mining activities be approved the potential visual-, dust-, and noise impacts associated with the proposed activity will be of low significance. If the proposed mitigation measures and monitoring	Highly Desirable

	programs, as proposed in this document, is implemented, it is believed that no environmental rights of the surrounding residents/public will be affected by the socio-economic impacts associated with the proposed activity	
Considering the linkages and dependencies between human wellbeing, livelihoods and ecosystem services, describe the linkages and dependencies applicable to the area in question and how the development's socio-economic impacts will result in ecological impacts?	If approved the potential visual-, dust-, and noise impacts associated with the proposed activity will be of low significance. If the proposed mitigation measures and monitoring programs, as proposed in this document, is implemented, it is believed that no environmental rights of the surrounding residents/public will be affected by the socio-economic impacts associated with the proposed activity.	Highly Desirable
What measures were taken to pursue the selection of the "best practicable environmental option" in terms of socio-economic considerations?	If the mitigation measures proposed in this document is adhered to, the project entails the mining of a 5ha area. Should the permit application be approved, the project will directly contribute to the socio-economic status of the receiving environment through the employment, and support of the local economy. Please refer to:	Highly Desirable
What measures were taken to pursue environmental justice so that adverse environmental impacts shall not be distributed in such a manner as to unfairly discriminate against any person, particularly vulnerable and disadvantaged persons?	Part A(1)(g)(vii) The positive and negative impacts that the proposed activity and alternatives will have on the environmental and the community that may be affected.	
What measures were taken to pursue equitable access to environmental resources, benefits and services to meet basic human needs and ensure human wellbeing, and what special measures were taken to ensure access thereto by categories of persons disadvantaged by unfair discrimination?	The mining site will (if approved) operate in accordance with, amongst others, the following: CARA, 1983 – to ensure agriculture related compliance; Financial Provision Regulations, 2015 – to ensure compliance in terms of rehabilitation; Mine Health and Safety Act, 1996 (as amended) – to ensure employee safety; MPRDA, 2002 (as amended) – to ensure mining related compliance; NEM: AQA, 2004 – to ensure air quality related compliance; NEM:BA, 2004 – to ensure biodiversity related compliance;	Highly Desirable

·		
What measures were taken to ensure that the responsibility for the environmental health and safety consequences of the development has been addressed throughout the development's life cycle?	NEM: WA, 2008 – to ensure waste related compliance; NEMA, 1998 (as amended) – to ensure environmental related compliance;	
Considering the interests, needs and values of all the interested and affected parties, describe how the development will allow for opportunities for all the segments of the community that is consistent with the priority needs of the local area.	As mentioned earlier, should this mining permit be approved the applicant will be able to, Provide employment opportunities; The people/businesses of Gouda / Tulbagh area will benefit from diversification of silty sand and quartzitic sandstone pebbles sources which will result in competitive product costs. It will also diversify the income of the property as well as potential employees and clients.	Highly Desirable
What measures have been taken to ensure that current and/or future workers will be informed of work that potentially might be harmful to human health or the environment or of dangers associated with the work, and what measures have been taken to ensure that the right of workers to refuse such work will be respected and protected.	The mining activities will be in accordance with the specifications of the Mine Health and Safety Act, 1996. Site management will have daily discussions with the drill rig operators regarding the work to be performed and the environment in which the work will take place. Grievances/concerns can be lodged during the daily site meetings.	Highly Desirable
Describe how the development will impact on job creation in terms of, amongst other aspects?	As mentioned earlier, should this mining permit be approved the applicant will be able to, Provide employment opportunities; The people/businesses of Gouda / Tulbagh area will benefit from diversification of a silty sand and quartzitic sandstone pebbles sources which will result in competitive product costs. It will also diversify the income of the property as well as potential employees and clients.	Highly Desirable

What measures were taken to ensure that the environment will be held in public trust for the people, that the beneficial use of environmental resources will serve the public interest, and that the environment will be protected as the people's common heritage.	Should the mining permit be approved the activities will operate under a valid mining permit issued by the DMRE, as well as a water use authorisation to be issued by the DWS.Compliance of the site with the approved EMPR, EA- and WUL conditions will be reported on as per departmental specifications. Considering this, the proposed activity will take place in an environmentally sustainable manner with the least possible impact on the receiving environment.	Highly Desirable
Are the mitigation measures proposed realistic and what long-term environmental legacy and managed burden will be left.	It is believed that the mitigation measures proposed in this document is realistic and can be implemented (when needed) by the proposed activities. If the proposed mitigation measures and monitoring programs, as proposed in this document, is implemented, the residual impact on the environment is of low significance.	Highly Desirable
What measures were taken to ensure that the costs of remedying pollution, environmental degradation and consequent adverse health effects and of preventing, controlling or minimising further pollution environmental damage or adverse health effects will be paid for by those responsible for harming the environment.	In terms of Section 41 of the MPRDA, 2002 a mining permit holder must submit a financial provision to the DMRE that is sufficient to rehabilitate or manage the negative environmental impacts related to the mining activity.	Highly Desirable
Considering the need to secure ecological integrity and a healthy bio-physical environment, describe how the alternatives identified, resulted in the selection of the best practicable environmental option in terms of socio-economic considerations	Please refer to: Part A(1)(g)(i) Details of the development footprint alternatives considered; Part A(1)(g)(iv)(1)(c) Description of specific environmental features and infrastructure on the site – Site Specific Socio-Economic Environment; Part A(1)(g)(vii) The positive and negative impacts that the proposed activity and alternatives will have on the environmental and the community that may be affected.	Highly Desirable

Describe the positive and negative cumulative
socio-economic impacts bearing in mind the size,
scale, scope and nature of the project in relation
to its location and other planned developments in
the area.

If the proposed mitigation measures and monitoring programs, as proposed in this document, is implemented, it is believed that the mining activities will not cause a cumulative socio-economic impact should the mining permit application be approved, seeing that there are no other rated activities in the vicinity.

Highly Desirable

g) Motivation for the overall preferred site, activities and technology alternative.

The decision to pursue Site Alternative 1 (S1) on Portion 2 of the farm Bonne Esperance 83 as the preferred location for the proposed mining operation was driven by both environmental and practical considerations. S1's selection offers an optimal balance between resource availability and minimal disruption to surrounding land uses, underscoring its status as the most suitable option. The area, located on a currently inactive portion of farmland in Tulbagh, Western Cape, has been chosen for its naturally concentrated deposits of high-quality silty sand and quartzitic sandstone pebbles, critical to the project's success.

Alternative sites on the farm were carefully evaluated, but environmental and agricultural factors made them less feasible. Specifically, these alternatives include areas supporting sensitive renosterveld vegetation or those with higher agricultural potential, making them ecologically and economically inappropriate for mining activities. Additionally, these areas lack the concentrated, high-quality mineral resources required, reaffirming S1 as the only viable option.

An alternative layout, Site Alternative 2 (S2), was also explored but found unsuitable. S2 posed increased environmental risks, with higher potential for disturbances and insufficient mineral quality and quantity to support the project's objectives. While technically feasible, the development of S2 would lead to significant ecological disruption without providing substantial benefits over S1, thus rendering it impractical.

The chosen mining method—utilizing earth-moving equipment to excavate, load, and transport materials—is compatible with S1's landscape and resource composition. Since S1 is already used for wheat farming and occasional cattle grazing, the proposed activity allows for minimal interference with these current land uses while effectively utilizing the site's natural resources. Alternative designs and layouts for the borrow pit were reviewed, but none proved as viable, either due to inadequate resource concentration or incompatibility with the project's requirements.

In conclusion, Site Alternative 1 was selected as the preferred location for its ability to provide the necessary materials while balancing environmental and agricultural concerns. This choice ensures a sustainable approach to mining on the property, meeting the project's needs with minimal impact on surrounding areas.

The environmental impact assessment process assessed the feasibility of the proposed site alternative to identify fatal flaws that are deemed as severe as to prevent the activity continuing or warrant another site or project alternative. The outcome of the assessment showed that should the mitigation measures and monitoring programmes proposed in this document be implemented, no fatal flaws could be identified that prevents the activity continuing. Considering the above, the mining proposal was updated to incorporate the project related mitigation measures and monitoring programmes identified during the assessment process. The preferred development footprint was subsequently finalized and is depicted on the attached site activities plan (Appendix C).

h) Full description of the process followed to reach the proposed preferred alternatives within the site.

NB!! – This section is about the determination of the specific site layout and the location of infrastructure and activities on site, having taken into consideration the issues raised by interested and affected parties, and the consideration of alternatives to the initially proposed site layout.

i) Details of the development footprint alternatives considered.

With reference to the site plan provided as Appendix 4 and the location of the individual activities on site, provide details of the alternatives considered with respect to:

- (a) the property on which or location where it is proposed to undertake the activity;
- (b) the type of activity to be undertaken;
- (c) the design or layout of the activity;
- (d) the technology to be used in the activity;
- (e) the operational aspects of the activity; and
- (f) the option of not implementing the activity.

Site Alternative 1 (S1) (Preferred and Only Site Alternative): Site Alternative 1 entails the mining of an area over an inactive area of the farm used for agriculture (wheat fields / cattle grazing) within the GPS coordinates as listed in the table below:

Table 6: GPS Coordinates of Site Alternative 1 (preferred and only site alternative)

	DEGREES, MINU	JTES, SECONDS	DECIMAL DEGREES		
NUMBER	LAT (S)	LONG (E)	LAT (S)	LONG (E)	
Α	33°13'29.816"S	19°0'11.045"E	-33.224949°S	19.003068°E	
В	33°13'31.53"S	19°0'18.173"E	-33.225425°S	19.005048°E	
С	33°13'39.889"S	19°0'15.642"E	-33.227747°S	19.004345°E	
D	33°13'38.658"S	19°0'9.623"E	-33.227405°S	19.002673°E	
Е	33°13'46.715"S	19°0'7.974"E	-33.229643°S	19.002215°E	
F	33°13'46.661"S	19°0'7.787"E	-33.229628°S	19.002163°E	
G	33°13'29.816"S	19°0'11.045"E	-33.224949°S	19.003068°E	
Α	33°13'29.816"S	19°0'11.045"E	-33.224949°S	19.003068°E	



Figure 5: Satellite view showing the position of Site Alternative 1 (red polygon) with the viable access road (orange line) within the surrounding landscape.

Site Alternative 1 was identified during the assessment phase of the environmental impact assessment, by the Applicant and project team, as the **preferred and only site alternative** due to the following:

- The proposed area was chosen due to the presence its naturally concentrated deposits of high-quality silty sand and quartzitic sandstone pebbles, critical to the project's success.
- Access to the proposed mining area will be via an existing gravel road of the R44. An entrance road (250m) and internal/haul roads will be constructed to access the mining area.
- Haul roads will be extended as the open cast mining progress and will be rehabilitated as part of the final reinstatement of the area. Trucks delivering the materials to the destinations will make use of the R44.

No-go Alternative: The silty sand and quartzitic sandstone pebbles to be removed from the borrow pit will be used for construction industry in the vicinity by providing material to the Berg and Zen Wind Farm projects and other related and non-related projects in the area. The proposed borrow pit will therefore contribute to the upgrading / maintenance of infrastructure and building contracts in and around the Gouda / Tulbagh area, if however, the no-go alternative is implemented the Applicant could not utilise the mineral resource on this property and the construction industry of Gouda /

Tulbagh area will not benefit from diversification of the mineral sources which will escalating product costs. If, however, the no-go alternative is implemented:

- the mineral resource on this land cannot be used by the applicant.
- the proposed employment opportunities will be lost;
- the diversification of silty sand and quartzitic sandstone pebbles sources, which would result in rising product costs, will not be advantageous to the residents or enterprises in the vicinity of the application area.
- The mineral resource on this land cannot be used by the applicant.

In light of this, the no-go alternative was not deemed to be the preferred alternative.

ii) Details of the Public Participation Process Followed

Describe the process undertaken to consult interested and affected parties including public meetings and one on one consultation. NB the affected parties must be specifically consulted regardless of whether or not they attended public meetings. (Information to be provided to affected parties must include sufficient detail of the intended operation to enable them to assess what impact the activities will have on them or on the use of their land.

During this public participation process the relevant stakeholders and I&AP's will be informed of the project by means of an advertisement in Witzenberg Herald on 15 November 2024, and two on-site notices that will be placed at visible locations, one on the farm boundary fence, and another at the at the public library in Gouda.

A notification letter inviting comments on the DBAR over a 30-days commenting period (ending 14 January 2025) was sent to the landowner, neighbouring landowners, stakeholders and other I&AP that may be interested in the project. The comments received on the DBAR were incorporated into the final Basic Assessment Report (FBAR) to be submitted to the DMRE for consideration. The following I&AP's and stakeholders will be informed of the project:

Table 7: List of the I&AP's and stakeholders that were notified of the proposed silty sand and quartzitic sandstone pebbles mine project.

s	URROUNDING LANDOWNERS & INTERESTED AND AFFECTED PARTIES		STAKEHOLDERS
<u>Su</u>	rrounding landowners & lawful occupiers:		Department of Environmental Affairs and Development Planning
	A J DU PLESSIS BOERDERY PTY LTD – Landowner – Portion 2 of the farm Bonne Esperance 83		Department of Social Development
	A J DU PLESSIS TRUST – Portion 1 of the farm Bonne		Department of Economic Development and Tourism;
	Esperance 83		Department of Transport and Public Works;
	GRASKLOOF FAMILIETRUST – Portion 4 of the farm Bonne Esperance 83,		Department of Agriculture;
	BLUE FALCON 140 TRADING PTY LTD – Portion 0 of		Department of Forestry, Fisheries and the Environment;
	the farm 397		Department of Labour - Western Cape Provincial Office;
	A J DU PLESSIS BOERDERY PTY LTD – Portion 0 of the farm Nayoth 458	-	Department of Rural Development and Land Reform - Western Cape District Offices
-	Drakenstein Local Municipality – Portion 0 of the farm Saron 40		Department of Water and Sanitation;
			Department of Social Development
			Department of Labour
			Cape Winelands District Municipality;
			Drakenstein Local Municipality;
			Drakenstein Local Municipality - Ward 31
			Heritage Western Cape
		-	South African Heritage Resources Agency;
			Cape Nature
			Cape West Coast Biosphere Reserve
			South African National Roads Agency

I&AP'S AND STAKEHOLDERS THAT REGISTERED/COMMENTED DURING THE INITIAL NOTIFICATION PERIOD

• No comments received on the draft BAR to be incorporated into the final BAR.

Table 8: Table comparing the required methods with the public participation process of this project.

Re	quirements in terms of NEMA regulation 41	public participation process followed
8	Regulation 41(2)(a): Fixing a notice board at a place conspicuous to and accessible by the public at the boundary, on the fence or along the corridor of- (i) The site where the activity to which the application or proposed application relates is or is to be undertaken; and (ii) Any alternative site.	public accessible areas: Entrance to the farm/site.
	Regulation 41(3): A notice, notice board or advertisement referred to in sub regulation (2) must—	The notices were printed on boards of 60 x 42 cm in Arial font of
	(a) give details of the application or proposed application which is subjected to public participation; and	
	(b) state—	
	(i) whether basic assessment or S&EIR procedures are being applied to the application.	
	(ii) the nature and location of the activity to which the application relates.	
	(iii) where further information on the application or proposed application can be obtained; and	
	(iv) the manner in which and the person to whom representations in respect of the application or proposed application may be made.	
	Regulation 41(4): A notice board referred to in sub regulation (2) must—	
	(a) be of a size of at least 60cm by 42cm; and	

Red	quire	ements in terms of NEMA regulation 41	public participation process followed			
	(b)	display the required information in lettering and in a format as may be determined by the competent authority.				
(i) (ii) (iii) (iv) (v) (vi)	mai	gulation 41(2)(b): giving written notice, in any of the nners provided for in section 47D of the Act, to- the occupiers of the site and, if the proponent or applicant is not the owner or person in control of the site on which the activity is to be undertaken, the owner or person in control of the site where the activity is or is to be undertaken and to any alternative site where the activity is to be undertaken. owners, persons in control of, and occupiers of land adjacent to the site where the activity is or is to be undertaken and to any alternative site where the activity is to be undertaken. the municipal councillor of the ward in which the site and alternative site is situated and any organisation of ratepayers that represent the community in the area. the municipality which has jurisdiction in the area. any organ of state having jurisdiction in respect of any aspect of the activity. any other party as required by the competent authority;	 (i) The Landowner (and Applicant) signed an agreement regarding this project and is kept apprised of the EIA (BA) process. To date, no additional comments were received. (ii) The surrounding landowners were invited to comment on the project and the DBAR. (iii) The Ward Councillor of Ward 31 were invited to comment on the project and DBAR. (iv) Both the Drakenstein Local Municipality and Cape Winelands District Municipality were invited to comment on the project and DBAR. (v) As listed in Table 7 the relevant state departments and entities were invited to comment on the project and DBAR. 			
(i) (ii)	Reg	gulation 41(2)(c): Placing an advertisement in- One local newspaper; or any official Gazette that is published specifically for the purpose of providing public notice of applications or other submissions made in terms of these Regulations.	The project and availability of the DBAR was advertised in Witzenberg Herald on 15 November 2024 in English.			

Re	quirements in terms of NEMA regulation 41	public participation process followed
B	Regulation 41(2)(d): Placing an advertisement in at least one provincial newspaper or national newspaper, if the activity has or may have an impact that extends beyond the boundaries of the metropolitan or district municipality in which it is or will be undertaken	Not applicable, as the proposed activity will not extend beyond the boundaries of the metropolitan or district municipality in which it will be undertaken.
8	Regulation 41(2)(e): Using reasonable alternative methods, as agreed to by the competent authority, in those instances where a person is desirous of but unable to participate in the process due to— (i) illiteracy.	Not applicable to this application
	(ii) disability; or	
	(iii) any other disadvantage.	
8	Regulation 41(5): Where public participation is conducted in terms of this regulation for an application or proposed application, sub regulation (2)(a), (b), (c) and (d) need not be complied with again during the additional public participation process contemplated in regulations 19(1)(b) or 23(1)(b) or the public participation process contemplated in regulation 21(2)(d)	Not applicable to this application.
8	Regulation 41(6): When complying with this regulation, the person conducting the public participation process must ensure that— (a) information containing all relevant facts in respect of the application or proposed application is made available to potential interested and affected parties; and	The DBAR containing all relevant facts in respect of the application was available to potential I&APs for perusal and commenting over a 30-days commenting period. The DBAR was available on the company (Greenmined) website as well as a hard copy in the available upon request. I&AP's will be invited to contact the EAP should additional information be required.
	(b) participation by potential or registered interested and affected parties is facilitated in such a manner that all potential or registered interested and affected parties are provided with a reasonable	

Requirements in terms of NEMA regulation 41	public participation process followed
opportunity to comment on the application or proposed application.	
Regulation 41(7): Where an environmental authorisation is required in terms of these Regulations and an authorisation, permit or licence is required in terms of a specific environmental management Act, the public participation process contemplated in this Chapter may be combined with any public participation processes prescribed in terms of a specific environmental management Act, on condition that all relevant authorities agree to such combination of processes.	Not applicable to this project.

iii) Summary of issues raised by I&APs

(Compile the table summarising comments and issues raised, and reaction to those responses)

Table 9: Summary of issues raised by IAPs on DBAR

Interested and Affected Parties List the name of persons consulted in column, and Mark with an X where those who mu consulted were in fact consulted		Date Comments Received	Issues raised	EAPs response to issues as mandated by the applicant	Section and paragraph reference in this report where the issues and or response were incorporated.
AFFECTED PARTIES	X				
Landowner/s					
A J DU PLESSIS BOERDERY PTY LTD – Landowner – Portion 2 of the farm Bonne Esperance 83	x	The landowner is	s aware of the mining permit application and prov	vided his consent (Please see Appendix F)	
Lawful occupier/s of the land					
N/A					
Landowners or lawful occupiers on	Х				
adjacent properties					
A J DU PLESSIS TRUST – Portion 1 of the farm Bonne Esperance 83	Х	No comments re	ceived on the draft BAR to be incorporated into t	he final BAR.	
A J DU PLESSIS BOERDERY PTY LTD – Portion 0 of the farm Nayoth 458	x	No comments received on the draft BAR to be incorporated into the final BAR.			
GRASKLOOF FAMILIETRUST – Portion 4 of the farm Bonne Esperance 83,	Х	No comments received on the draft BAR to be incorporated into the final BAR.			
BLUE FALCON 140 TRADING PTY LTD – Portion 0 of the farm 397	Х	No comments re	ceived on the draft BAR to be incorporated into t	he final BAR.	
Drakenstein Local Municipality –Portion 0 of the farm Saron 40	Х	No comments received on the draft BAR to be incorporated into the final BAR.			
Municipal councillor					
Cllr. Catherine Maria Jacobs (Ward 31)	Х	No comments re	ceived on the draft BAR to be incorporated into t	he final BAR.	

Interested and Affected Parties List the name of persons consulted in this column, and Mark with an X where those who must be consulted were in fact consulted		Date Comments Received	Issues raised	EAPs response to issues as mandated by the applicant	Section and paragraph reference in this report where the issues and or response were incorporated.
Municipality					
Drakenstein Local Municipality	х	No comments re-	ceived on the draft BAR to be incorporated into the	ne final BAR.	
Cape Winelands District Municipality	х	No comments re-	ceived on the draft BAR to be incorporated into the	ne final BAR.	
Organs of state (Responsible for infrastructure that may be affected Roads Department, Eskom, Telkom, DWA e					
Department of Transport and Public Works	х	No comments received on the draft BAR to be incorporated into the final BAR.			
Department of Public Works and Infrastructure;	Х	No comments received on the draft BAR to be incorporated into the final BAR.			
Eskom	N/A				
Transnet	N/A				
Communities	N/A	No community were identified within the study area.			
Dept. Land Affairs					

Interested and Affected Parties List the name of persons consulted in column, and Mark with an X where those who mu consulted were in fact consulted		Date Comments Received	Issues raised	EAPs response to issues as mandated by the applicant	Section and paragraph reference in this report where the issues and or response were incorporated.
Department of Agriculture; Department of Agriculture Forestry and Fisheries;	X		sceived on the draft BAR to be incorporated into the ceived on the draft BAR to be incorporated into the		
Traditional Leaders	N/A				
Dept. Environmental Affairs					
Department of Environmental Affairs and Development Planning	X	14/01/2025	1. The email notification of 25 November 2024 regarding the availability of the Draft Basic Assessment Report ("BAR") in terms of the Environmental Impact Assessment ("EIA") Regulations, 2014 (as amended) and the water use licence application ("WULA") in terms of the National Water Act, 2008 (Act No. 36 of 1998) ("NWA"), refer. 2. Thank you for the opportunity to provide comments on the Draft BAR and the WULA associated with the mining permit application. Please find consolidated comment from various directorates within the Department on the Draft BAR and Environmental Management Programme ("EMPr") dated November 2024, the Risk Assessment Matrix in support of the WULA, and associated documentation that were available for download from the website of the environmental assessment practitioner ("EAP"). Directorate: Development Facilitation — Ms Adri La Meyer	We acknowledge receipt of your correspondence dated 14 January 2025, containing consolidated comments from various directorates regarding the Draft Basic Assessment Report (BAR) and the Water Use License Application (WULA) for the proposed mining project. We greatly appreciate your participation in the Public Participation Process (PPP) and your detailed feedback. Below, we address each point raised by your directorates. Directorate: Development Facilitation 3. WULA Technical/Motivation Report: We acknowledge the absence of the WULA Technical/Motivation Report and confirm that this will be prepared and submitted to include all required details: o Project Details: Power Construction (Pty) Ltd. o Location and Water Uses Applied For: Portion of Portion 2 of the farm Bonne Esperance 83, Tulbagh, Western Cape Province, working in or near a watercourse/drainage line. o Any Existing Lawful Water Uses on the Property: Not applicable. o WULA Process Undertaken Thus Far: The application is currently in the Enquiries	Part A Section H Section S Section V Section M Part B Section D Table 24 Table 25 Section F Section K Section M Proof of public participation Appendix F

Interested and Affected Parties List the name of persons consulted in this column, and Mark with an X where those who must be	Date Comments Received	Issues raised	EAPs response to issues as mandated by the applicant	Section and paragraph reference in this report where the issues and or response were incorporated.
consulted were in fact consulted				
		Comments on the WULA: 3. It is noted that a WULA Technical/ Motivation Report was not made available on the EAP's website. In the absence of this document, this Directorate is unable to provide detailed comments on the WULA, as the following information normally included in a WULA Technica/ Motivation Report, is lacking: 3.1. Project details. 3.2. Location and water use/s being applied for. 3.3. Any existing lawful water uses on the property. 3.4. WULA process undertaken thus far and registration on e-WULAAS. 3.5. Reports and other technical documents requested by the relevant water use licensing authority. 3.6. Mitigation measures for water use activity/ies. 3.7. Summary of relevant specialist reports. 4. The Section 21(c) and (i) Risk Assessment prepared by Afzelia Environmental Consultants (Pty) Ltd dated 15 November 2024 notes that the WULA relates to water uses identified in terms of section 21 (c) and (i) of the NWA, 1998, as a non-perennial stream is located within 100m of the proposed mining area. It is further indicated that a "non-prioritised wetland" is located within 500m of the site, which is regarded as a small dam system. 4.1. Please note that in the absence of ground- truthing of the proposed mining area, the water use licensing authority may regard the Risk Assessment as incomplete. 4.2. The Risk Assessment concludes that a "site verification (Wetland assessment) must	phase, pending a pre-application meeting. The water use reference is WU40775. o Reports and Other Technical Documents: Not yet relevant; these will be determined following consultation with the DWS. o Mitigation Measures for Water Use Activity: These will be developed based on the outcomes of the pre-application meeting and subsequent specialist input. o Summary of Relevant Specialist Reports: A Desktop Risk Matrix Assessment has been conducted to support the pre-application meeting requirements. Please note that the application is still in its early stages. The WULA technical report will be prepared after completing pre-application discussions and confirming the specific application requirements. This report, required by the Department of Water and Sanitation (DWS), will be submitted during Phase 3 on the e-WULAAS platform. 4.1- 4.3 Site Verification (Wetland Assessment): Acknowledged. Ground-truthing will be undertaken as required, in consultation with the water use licensing authority, to ensure a comprehensive and compliant Risk Assessment. Should site verification be required, all relevant stakeholders, including this Directorate and other registered Interested and Affected Parties (I&APs), will be consulted on the findings. 5. Hydrology and Water Use Authorisation: The hydrology section of the BAR will be updated to accurately reflect the applicable water uses. The erroneous statement on page 85 will also be corrected to align with the need for water use authorization. This matter will be clarified during the preapplication meeting with DWS. A meeting request	

Interested and Affected Parties List the name of persons consulted in this column, and Mark with an X where those who must be consulted were in fact consulted	Date Comments Received	Issues raised	EAPs response to issues as mandated by the applicant	Section and paragraph reference in this report where the issues and or response were incorporated.
		be undertaken to confirm the desktop findings and risk ratings". Should the relevant water use licensing authority require a site verification, then the Department and other registered interested and affected parties (including organs of state) must be consulted again on the findings of the site verification. 4.3. The Risk Assessment was only undertaken for the non-perennial stream. Has it been confirmed by the water use licensing authority that no authorisation is required for development within the regulated area of a watercourse, i.e. 500m radius around the delineated boundary of any wetland? Comments on the Draft BAR: 5. It is recommended that the BAR, specifically the section dealing with hydrology, be updated to include the applicable water uses. Please further be advised that page 85 erroneously indicates that the "proposed project does not require a Water Use Authorisation in terms of Section 39 of the National Water Act, 1998 (Act No 36 of 1998)". This statement is incongruous with statements made elsewhere in the Draft BAR regarding the need for a water use licence (or general authorisation). 6. Should Heritage Western Cape require the undertaking of any heritage-related specialist study based on their review of the Notification of Intent to Develop, such specialist study/ies must be undertaken and released with a Revised Draft BAR for an additional 30-day commenting period. 7. Page 168 of the Draft BAR refers to the Financial and Technical Competence Report (Appendix H) regarding the calculation of the financial provision for rehabilitation. Said Report is	was submitted on 5 December 2024, and we are awaiting confirmation of a date. Directorate: Development Facilitation 6. Heritage-Related Specialist Studies: Should Heritage Western Cape require any specialist studies based on their review of the Notification of Intent to Develop (NID), we will ensure that these studies are undertaken and included in a Revised Draft BAR. Additionally, should this be the case, the Revised Draft BAR will be made available for another 30-day public commenting period, as recommended. 7. Financial and Technical Competence Report Discrepancy: The discrepancy noted between the annual rehabilitation cost of R585,760 and the planned closure cost of R206,265.35 is clarified as follows: The amount of R585,760 represents the annual cost required to manage and rehabilitate the environment as part of ongoing environmental management activities during the project lifecycle. This calculation is detailed in the Financial and Technical Competence Report (Appendix H). The amount of R206,265.35 represents the quantum of the financial provision required to rehabilitate the environment, both for sudden closure during operations and at the planned final closure of the project. This calculation was done in accordance with the applicable guidelines for financial provision. Both amounts are based on different regulatory requirements and serve distinct purposes. The Final Basic Assessment Report will ensure this distinction is clearly articulated. Directorate: Pollution and Chemicals Management 8. Use of Non-Potable Water for Dust Suppression:	

Interested and Affected Parties List the name of persons consulted in this column, and Mark with an X where those who must be consulted were in fact consulted	Date Comments Received	Issues raised	EAPs response to issues as mandated by the applicant	Section and paragraph reference in this report where the issues and or response were incorporated.
		however only available for the review of the EIA competent authority. Page 168 states that "The annual amount required to manage and rehabilitate the environment was estimated to be R 585 760." It is stated in Table 28 of the Draft BAR (calculation of closure cost) that "[T]he amount that will be necessary for the rehabilitation of damages caused by the operation, both sudden closures during the normal operation of the project and at final, planned closure gives a sum total of R 206 265,35." If the annual amount is indicated as R585 760, should the planned closure total not be 2-5 x more than the annual amount? Kindly explain the differences in the two amounts. Directorate: Pollution and Chemicals Management: 8. It is mentioned on page 32 of the Draft BAR that, under very windy/dusty conditions, the applicant/permit holder might have to substitute alternative dust suppression methods with the spraying of water. In this instance, water would be sourced from an "authorised source" and transported by water truck to moisten the problem area. This Directorate recommends the use of nonpotable water for dust suppression activities on internal roads and during mining activities, and the use of potable water must be strictly prohibited. This mitigation measure must be reflected in Table 25 of the Draft BAR related to fugitive dust emission mitigation or written into the EMPr. Directorate: Waste Management – Ms Sinazo Funda: 9. Page 42 of the Draft BAR states that "[T]he general waste to be generated at the mine will mainly consist of paper, plastic, tin, and/or	The recommendation to utilize non-potable water for dust suppression will be reflected in the relevant sections of the BAR and EMPr to ensure compliance. Directorate: Waste Management 9. Recycling at Source: Separate bins for recyclable materials (paper, plastics, metals, and glass) will be provided at the office, workshop, and processing areas to facilitate recycling and reduce landfill waste. 10. Management of Hazardous Waste: The protocols for cleaning hazardous spills and managing contaminated soil will be adhered to and incorporated into the EMPr. 11. Chemical Toilets: Chemical toilets will be serviced by a registered contractor to prevent environmental and health risks, as recommended. Directorate: Air Quality Management 12. Fugitive Dust Emissions: Measures to monitor and mitigate dust emissions will be implemented as per the recommendations in the BAR and EMPr. 13. Noise Mitigation: Noise control measures will be strictly applied during all operational phases, as detailed in the BAR and EMPr. 14. Daylight-Hour Operations: Operations will be limited to daylight hours as detailed in the BAR and EMPr. 15. Compliance with Noise Regulations: Compliance with the Western Cape Noise Control Regulations (Provincial Notice 200/2013) will be ensured and reflected in the relevant sections of the BAR and EMPr. General Comments 16. General Duty of Care: The reminder regarding the general duty of care as per Section 28 of the National Environmental	

Interested and Affected Parties List the name of persons consulted in this column, and Mark with an X where those who must be	Date Comments Received	Issues raised	EAPs response to issues as mandated by the applicant	Section and paragraph reference in this report where the issues and or response were incorporated.
consulted were in fact consulted				
consulted were in fact consulted		glass from the office, workshop and processing area." Since the estimated number of workers in addition to the mine manager were not indicated, it is recommended that where possible and appropriate, the applicant provide separate bins for paper, plastics, metals and glass at the source (office, workshop, and processing areas) for recycling purposes. This segregation will facilitate recycling and reduce the volume of waste being landfilled. 10. The management of hazardous waste primarily arising from accidental spillages refers. Immediate cleanup within two hours of the spill shows a commitment to swift action to manage and mitigate potential environmental impacts. Further, the containment of contaminated soil in designated hazardous waste containers and its daily removal to a specialized off-site workshop for proper disposal, demonstrates adherence to safe waste management protocols. 11. The provision for servicing chemical toilets by a registered contractor ensures that human excrement is managed in a sanitary and environmentally responsible manner. This is critical in preventing and minimizing health risks and potential contamination of ground and surface water resources. Directorate: Air Quality Management – Mr Etienne Roux: 12. Measures to monitor and prevent fugitive dust emissions should be implemented as per the mitigation measures listed on pages 111 and 155 of the Draft BAR and page 187 of the EMPr. 13. Operational activities such as mining, crushing, loading of crushed rock, and	Management Act, 1998, is acknowledged. All reasonable measures will be taken to prevent environmental pollution and degradation. 17. Potential for Additional Information Requests: We understand and accept that additional information or documents may be requested, and we remain committed to fulfilling these requirements. We thank you for taking part in the public participation process as well as your valuable contribution in providing comments. All comments provided will be incorporated into the Final Basic Assessment Report (FBAR) and submitted to the Department of Mineral Resources and Energy (DMRE), Western Cape Province. DEADP will be informed of the DMRE's decision following the review period.	

Interested and Affected Parties	Date Comments	Issues raised	EAPs response to issues as mandated by the applicant	Section and paragraph reference in this report
List the name of persons consulted in this column, and	Received			where the issues and or response were incorporated.
Mark with an X where those who must be consulted were in fact consulted				incorporateu.
		earthmoving equipment may cause significant noise on-site. The noise mitigation measures should be strictly implemented during all phases of the proposed mining activities, as per page 112 of the Draft BAR and the management measures in the EMPr. 14. Page 84 of the Draft BAR states that operations will likely be limited to daylight hours. This recommendation is supported by this Directorate for implementation and inclusion in the EMPr. 15. The generation of noise on-site must comply with the Western Cape Noise Control Regulations gazetted in Provincial Notice 200/2013. This must be included in the section dealing with noise handling on page 112 of the BAR and relevant sections of the EMPr. General comments: 16. Please note that the comments and recommendations do not pre-empt the outcome of the application. No information provided, views expressed and/or comments made by officials should in any way be regarded as an indication or confirmation that additional information or documents will not be requested; or of the outcome of the application submitted to the competent authority. 17. The applicant is reminded of its "general duty of care towards the environment" as prescribed in section 28 of the National Environmental Management Act, 1998 (Act No. 107 of 1998) which states that "Every person who causes, has caused or may cause significant pollution or degradation from occurring, continuing or recurring, or, in so far as such harm to the environment is authorised by law or cannot reasonably be avoided or		

Interested and Affected Parties List the name of persons consulted in to column, and Mark with an X where those who must consulted were in fact consulted			EAPs response to issues as mandated by the applicant	Section and paragraph reference in this report where the issues and or response were incorporated.
		stopped, to minimise and rectify such pollution or degradation of the environment." All precautions should be taken to prevent pollution or degradation of the environment. The Department reserves the right to revise initial comments and request further information based on any or new information received.		
Other Competent Authorities affected				
Department of Labour - Western Cape Provincial Office;	X No comm	ents received on the draft BAR to be incorporated into	the final BAR.	
Department of Public Works and Infrastructure	X 15/01/202	1.The draft Basic Assessment Report dated November 2024 for the proposed mine on the subject property refers. 2.The subject property is 5 km south from Saron, access is off Trunk Road 23, Section 3 (TR02303, R44). 3.Cognisance is taken of the draft Basic Assessment Report which was undertaken for the proposed mining of sand and pebble on a 5ha area. 4.This Branch is not opposed to the issuing of an Environmental Authorisation for the proposal. 5.The Applicant should note to include dust containment measures in the Environmental Management plan.		Proof of public participation Appendix F

Interested and Affected Parties List the name of persons consulted in column, and Mark with an X where those who must consulted were in fact consulted		Date Comments Received	Issues raised	EAPs response to issues as mandated by the applicant	Section and paragraph reference in this report where the issues and or response were incorporated.
Department of Rural Development and Land Reform - Western Cape District Offices	Х	No comments re	No comments received on the draft BAR to be incorporated into the final BAR.		
Department of Water and Sanitation	Х	No comments re	ceived on the draft BAR to be incorporated into the	ne final BAR.	
South African Heritage Resources Agency	Х	No comments re	ceived on the draft BAR to be incorporated into the	ne final BAR.	
Department of Social Development	Х	No comments re	ceived on the draft BAR to be incorporated into the	ne final BAR.	
Department of Economic Development and Tourism;	Х	No comments re	No comments received on the draft BAR to be incorporated into the final BAR.		
Heritage Western Cape	х	6/12/2024	Heritage Western Cape is in receipt of your application for the above matter received. This matter was discussed at the Heritage Officers Meeting held on 10 December 2024. You are hereby notified that, since there is no reason to believe that the proposed development of a 5 hectare mine on Farm 83 Portion 2, Bonne Esperance, Tulbagh will impact on heritage resources, no further action under Section 38 of the National Heritage Resources Act (Act 25 of 1999) is required. However, should any heritage resources, including evidence of graves and human burials, archaeological material and paleontological material be discovered during the execution of the activities above, all works	Thank you for your mail, and comments supplied. All comments will be incorporated and addressed in the Final Basic Assessment Report .	Proof of public participation Appendix F

Interested and Affected Parties List the name of persons consulted in th column, and Mark with an X where those who must be		Issues raised	EAPs response to issues as mandated by the applicant	Section and paragraph reference in this report where the issues and or response were incorporated.
consulted were in fact consulted				
		must be stopped immediately, and Heritage Western Cape must be notified without delay. This letter does not exonerate the applicant from obtaining any necessary approval from any other applicable statutory authority.		
		This decision is valid for 5 years from the date of this decision. This period may be extended on good reason being shown and at the discretion of HWC, provided that application for extension must be made prior to the effluxion of the 5-year period.		
		HWC reserves the right to request additional information as required.		
		Should you have any further queries, please contact the official above and quote the case number.		
Cape Nature	16/01/2025	1.According to the South African Vegetation Map (2018), the proposed mining area historically supported Swartland Shale Renosterveld, a Critically Endangered Vegetation Type and a small area of Swartland Alluvium Fynbos, an Endangered Vegetation Type. However, the area appears to be completely transformed by wheat cultivation and no natural vegetation remains except for small, scattered patches across the farm and areas surrounding the Klein Berg River, South-West of the proposed site.	Thank you for your mail, and comments supplied. All comments will be incorporated and addressed in the Final Basic Assessment Report . As requested please find attached the KML shapefile.	Proof of public participation Appendix F

Interested and Affected Parties List the name of persons consulted in this column, and Mark with an X where those who must be consulted were in fact consulted	Date Comments Received	Issues raised	EAPs response to issues as mandated by the applicant	Section and paragraph reference in this report where the issues and or response were incorporated.
		2. The proposed site is partially situated within an Ecological Support Area (ESA 2: Restore) - which can play an important role in supporting the functioning of Critical Biodiversity Areas (CBAs) and can be vital for delivering ecosystem services. The ESA is mapped due to the presence of a watercourse (non-perennial stream) and where possible, the area should be restored and/or managed to maintain soil and water-related services. 3. According to the Department of Water and Sanitation's (DWS) Risk Matrix Assessment, the proposed site falls within quaternary catchment G10F which forms part of the Berg-Olifants Water Management area (WMA). There is one non-perennial stream within 100m of the proposed mining area, however the stream has been highly canalised and modified to accommodate the surrounding agricultural activities. Additionally, there is one perennial River, the Klein Berg River, which is located about 1km away from the mining footprint and we agree with the freshwater specialist that it is unlikely to be impacted by the project. Nevertheless, silt/sediment traps/barriers should be used where there is a danger of topsoil or material stockpiles eroding and entering downstream drainage lines or other sensitive areas. These sediment/silt barriers should be regularly maintained and cleared to ensure effective drainage of the		

Interested and Affected Parties List the name of persons consulted in this column, and Mark with an X where those who must be	Date Comments Received	Issues raised	EAPs response to issues as mandated by the applicant	Section and paragraph reference in this report where the issues and or response were incorporated.
consulted were in fact consulted				
		areas and runoff water on exposed areas should be controlled. 4.The Terrestrial Biodiversity Impact Assessment confirmed that no areas were found to support indigenous vegetation within the proposed mining footprint and development area and that the threshold for triggering the botanical related NEMA activities is not exceeded. 5.We agree with the mitigation measures set out in the Environmental Management Programme (EMPr) to minimize environmental impact and ensure sustainable development. The mitigation measures of high importance are: a.The mining boundaries must be clearly demarcated, and all operations must be contained to the approved mining area. The area outside the mining boundaries must be declared as a no-go area, and areas of indigenous vegetation communities outside of the direct project footprint, if present, should under no circumstances be fragmented or disturbed further.		
		b.Any erosion problems within the mining area as a result of the mining activities observed must be rectified immediately (within 48 hours) and monitored thereafter to ensure that it does not re-occur.		

Interested and Affected Parties List the name of persons consulted in this column, and Mark with an X where those who must be consulted were in fact consulted	Date Comments Received	Issues raised	EAPs response to issues as mandated by the applicant	Section and paragraph reference in this report where the issues and or response were incorporated.
		c.Mining must be conducted only in accordance with the Best Practice Guideline for small scale mining that relates to storm water management, erosion and sediment control and waste management, developed by the Department of Water and Sanitation (DWS). Clean water (e.g. rainwater) must be kept clean and be routed to a natural watercourse by a system separate from the dirty water system. Furthermore, a storm water management plan must apply for the entire life cycle of the mining activity.		
		6.We recommend that removed topsoil is kept separately from other soils and that no stockpiles are placed near any natural areas. Topsoil stockpiles should be protected from any erosion, pollution or contamination, as the soil must be used again for rehabilitation which should be conducted concurrent to mining - the mining area should be divided into blocks of no larger than 1 hectare and only one block should be mined at a time and rehabilitated as soon as excavation begins on the next block. We also suggest that a qualified Environmental Control Officer (ECO) should be appointed to ensure that the mitigation measures set out by the Terrestrial Biodiversity Impact Assessment and Agriculture Impact Assessment are implemented.		

Interested and Affected Parties List the name of persons consulted in this column, and Mark with an X where those who must be consulted were in fact consulted	Date Comments Received	Issues raised	EAPs response to issues as mandated by the applicant	Section and paragraph reference in this report where the issues and or response were incorporated.
		7.CapeNature does not object to the mining application, provided that adequate avoidance and mitigation measures including rehabilitation will be implemented during the construction and operational phases of the open-cast mine and that the proposed mitigation measures set out in the EMPr are implemented and adhered to. CapeNature reserves the right to revise initial comments and request further information based on any additional information that may be received.		
OTHER AFFECTED PARTIES				
	No comments re	ceived on the draft BAR to be incorporated into the	ne final BAR.	
N/A				
INTERESTED PARTIES				
N/A	No comments re-	ceived on the draft BAR to be incorporated into the	ne final BAR.	

iv) The Environmental attributes associated with the alternatives.

(The environmental attributes described must include socio-economic, social, heritage, cultural, geographical, physical and biological aspects)

(1) Baseline Environment

(a) Type of environment affected by the proposed activity.

(Its current geographical, physical, biological, socio-economic, and cultural character)

This section describes the biophysical, cultural and socio-economic environment that may be affected and the baseline conditions, which are likely to be affected by the proposed mining activity.

PHYSICAL ENVIRONMENT

CLIMATE

According to the weather online website, the application area experiences a Mediterranean climate with warm, dry summers and cool, wet winters. Average temperatures during summer, particularly in January and February, peak around 30°C, while winter temperatures drop to about 8°C at night in June and July. The area typically receives most of its rainfall between May and August, with around five to seven rainy days each month during these colder months. This seasonal rainfall pattern supports the surrounding vineyards and agricultural areas, which benefit from the winter rains and mild, dry summers. Overall, Gouda's climate is pleasant year-round, especially for outdoor activities in spring and autumn.

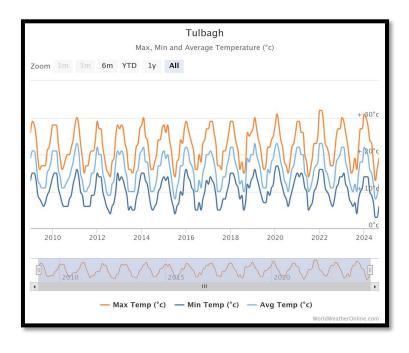


Figure 6: Statistical representation of the temperatures for the Tulbagh region (Chart obtained from https://www.worldweatheronline.com/tulbagh-weather-averages/western-cape/za.aspx).

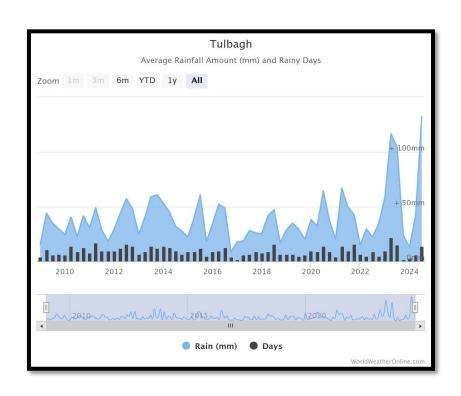


Figure 7: Statistical representation of the precipitation for the Tulbagh region (Chart obtained from https://www.worldweatheronline.com/tulbagh-weather-averages/western-cape/za.aspx).

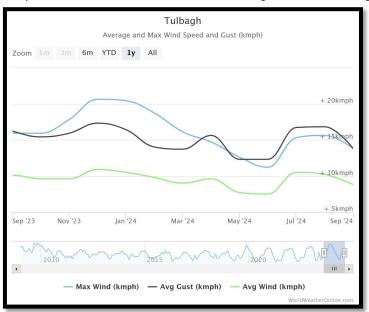


Figure 8: Statistical representation of the wind speed for the Tulbagh region (Chart obtained from https://www.worldweatheronline.com/tulbagh-weather-averages/western-cape/za.aspx).

According to the wind statistics as presented on Windfinder.com the prevalent wind In the Gouda area of the Western Cape, prevailing winds come mainly from the southeast, a pattern typical in the Western Cape due to the influence of the Cape Doctor wind. This southeasterly wind often brings dry, warm weather during summer months. Additionally, the region experiences a westerly influence, particularly in winter, when cold fronts sweep in from the Atlantic Ocean, bringing cooler temperatures and

rain. The combination of southeasterly winds in summer and westerlies in winter creates a mixed wind climate, which also contributes to the effectiveness of wind farms in the area. This southeastern wind pattern is common during most of the year, especially during the warmer months when it brings cooler air from the coast inland. Wind speeds vary based on local weather conditions, but the average wind speed near Gouda is around 10 to 15 knots (roughly 18-28 km/h), with gusts sometimes reaching higher during certain periods.

TOPOGRAPHY

The natural topography of the proposed excavated area can be described lies in a region characterized by diverse topography, encompassing flat plains, rolling hills, and mountainous terrain. Positioned near the foothills of the Obiekwa and Winterhoek mountain ranges, Gouda is situated within the Breede River Valley, a notable geographic feature known for its fertile agricultural land and scenic landscapes.

Moderately undulating plains, adjacent mountains and in river basins. The vegetation is a matrix of low, evergreen shrubland with emergent sparse, moderately tall shrubs and a conspicuous graminoid layer. Proteoid, restioid and asteraceous fynbos types are dominant, with closed-scrub fynbos common along the river courses. Ericaceous and restioid fynbos found in seeps.

The area surrounding Gouda predominantly consists of low-lying, gently undulating plains which are utilized extensively for agriculture, especially for grain farming and vineyards. These plains are bordered by steep, rugged mountains that rise dramatically from the valley floor, creating a picturesque contrast and adding to the area's scenic value. The topography is also shaped by the Berg River, which flows northward and provides an essential water source, supporting both agricultural and ecological needs in the region.

The site lies at an elevation of approximately 100 meters above sea level. This elevation places it within the relatively low-lying Breede River Valley, which is bordered by dramatic mountainous terrain that influences the region's microclimates and landscape. The valley itself is characterized by flat to gently rolling plains, ideal for agriculture, with fertile soils supporting extensive grain farming and vineyards.

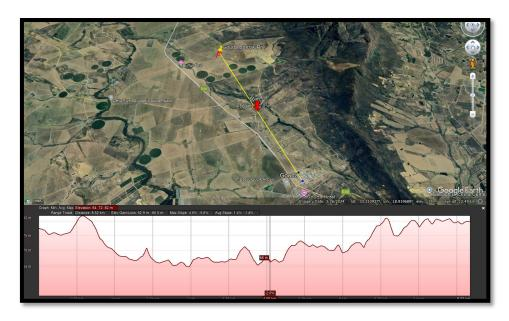


Figure 9: Elevation profile showing the topography between the proposed mining footprint (yellow line) and the town of Gouda. (Image obtained from Google Earth).

VISUAL CHARACTERISTICS

The visual character of the surrounding areas mainly comprises of an inactive agricultural setting with a few mining operations within the vicinity of the area. The aesthetic ambiance of the area is that of a rural area.

AIR AND NOISE QUALITY

The wind patterns in Gouda are somewhat influenced by seasonal variations. According to the wind statistics as presented on Windfinder.com the prevalent wind direction distribution of Gouda is in southeastern direction wind. This pattern is common during most of the year, especially during the warmer months when it brings cooler air from the coast inland. The ambient noise levels of the surrounding area are low with the noise levels of the greater surrounding area are low representing that of a rural area, with the noise levels of the study area (immediate surroundings) impacted by farming operations.

GEOLOGY AND SOIL

The geology of the study area comprises mostly alluvial gravel and cobble fields typically resting over Malmesbury Group schists and phyllites (in the northern part of the area) as well as over Cape Suite granites (in Drakenstein Valley from Wellington to Franschhoek) and on Malmesbury Group sandstones from Simondium to Klipheuwel. Dominant land types Db (soils with prismacutanic and pedocutanic horizons) and Ga (soils with ferrihumic horizon). Soils with a marked clay accumulation, strongly structured and a non-reddish colour. In addition, one or more of vertic, melanic and plinthic soils may be present. Phyllite shale, schist and

greywacke of the Porterville Formation, Malmesbury Group, partly covered by alluvium and terrace gravel. Some talus deposits occur on the midslopes.

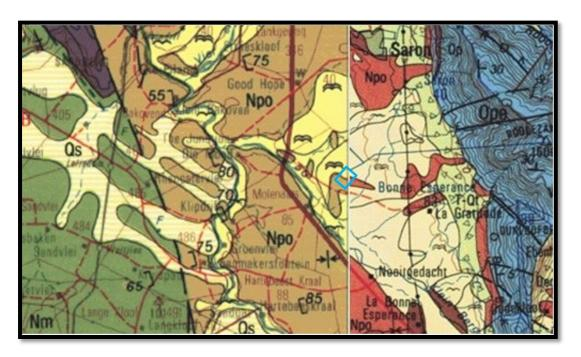


Figure 10: Geology map of the area around the proposed quarry (blue polygon). (Image obtained from the Council for Geoscience)

HYDROLOGY

The proposed application falls within a critical hydrological region characterized by its proximity to the Berg River, a key water resource that supports agriculture, industry, and ecological needs. The Department of Water and Sanitation (DWS) classifies the area within the Berg-Olifants Water Management Area (WMA), one of South Africa's primary water management regions. This WMA is managed to ensure sustainable water supply and quality, balancing the needs of urban development, agriculture, and conservation.

The Berg River, originating in the Franschhoek Mountains and flowing northward, is the primary catchment area for Gouda. This river and its tributaries serve as an essential source of water, with Gouda specifically located within the Lower Berg subcatchment. Water flow in this region is seasonal and influenced by winter rainfall, contributing to the river's variable flow rates and necessitating efficient water management.

The proposed project does require a Water Use Authorisation in terms of Section 39 of the National Water Act, 1998 (Act No 36 of 1998). As per the Risk Matrix Assessment (please see Appendix M1). The assessment process indicated low-risk impacts, it's crucial to note that it was conducted without on-site verification. Given the potential for unforeseen ecological consequences, particularly regarding vegetation

disturbance, water quality degradation, and sediment runoff, a cautious approach is necessary.

Although the project may qualify for General Authorisation, it is imperative to implement robust mitigation measures and consider additional on-site verification to minimize environmental impact and ensure sustainable development. A non-prioritised manmade wetland is located within 500m of the site. This wetland appears to be a small dam system considering the surrounding landscape characteristics, it is possible that the wetland system could extend into the site footprint. Although the extensive history of agricultural farming on the site would suggest that the wetland unit is likely to be highly degraded. Any water required for the implementation of the project will be sources from an authorised source and transported to site. Water required for the implementation of the project will be sourced from an authorised source and transported to site. The use of potable water for dust suppression should be avoided as far as practically possible.

Table 10: Aquatic characteristics of the greater study area

Water Management Area	Berg WMA						
Sub Water Management Area	Upper Berg -						
Quaternary Catchment	G10F						
FEPA Status	The Klein Berg River is located further than 1km from the project area						



Figure 11: Map showing the proposed mining footprint (purple polygon) and Klein Berg River. (Image obtained from BGIS)

BIOLOGICAL ENVIRONMENT

MINING AND BIODIVERSITY

(Information extracted from the Mining and Biodiversity Guideline: Mainstreaming Biodiversity into the Mining Sector, Department of Environmental Affairs, Department of Mineral Resources, Chamber of Mines, 2013)

The Mining and Biodiversity Guideline, compiled by the South African Mining and Biodiversity Forum (SAMBF) provides the mining sector with a practical, user-friendly manual for integrating biodiversity considerations into planning processes and managing biodiversity during the developmental and operational phases of a mine, from exploration through to closure.

When the mining footprint is layered over the Mining and Biodiversity Map, as shown in the figure below, it does not fall over and area of any specified for risk of mining therefore the risk is seen to be insignificant. The Mining and Biodiversity Guideline's describes areas of moderate risk biodiversity importance as: "These areas are of moderate biodiversity value." The guideline notes that environmental screening, the EIA and specialists should focus on confirming the presence and significance of biodiversity features and provide a site-specific basis on which to apply the mitigation hierarchy to inform regulatory decision-making.

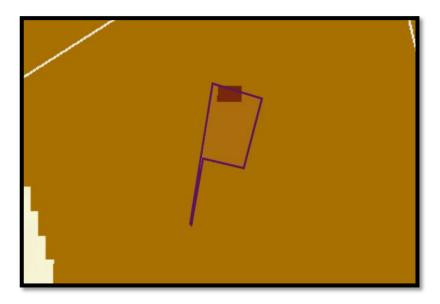


Figure 12: The Mining and Biodiversity importance map with the proposed mining footprint indicated by the purple polygon. Light brown – moderate biodiversity importance, moderate risk for mining, light brown – moderate biodiversity Importance, moderate risk for mining (image obtained from the BGIS Map Viewer – Mining Guidelines).

BIODIVERSITY CONSERVATION AREAS

The Western Cape Biodiversity Plan (WCBP) shows that the proposed mining footprint overlaps a small area within an Ecological Support Area 2: Restore. The category is described to areas that are not essential for meeting biodiversity targets, but that play an important role in supporting the functioning of PAs or CBAs and are often vital for delivering ecosystem services. Restore and/or manage to minimize impact on ecological processes and ecological infrastructure functioning, especially soil and water-related services, and to allow for faunal movement. As well as another small section overlaps areas in a natural condition that are required to meet biodiversity targets, for species, ecosystems or ecological processes and infrastructure.



Figure 13: Western Cape Biodiversity Conservation Plan showing the mining area (yellow polygon). (Image obtained from BGIS Map Viewer – Western Cape Conservation Plan).

GROUNDCOVER

According to Mucina and Rutherford (2012) the vegetation type of the surrounding natural areas is known as the FFa 3 Swartland Alluvium Fynbos. The vegetation is a matrix of low, evergreen shrubland with emergent sparse, moderately tall shrubs and a conspicuous graminoid layer. Proteoid, restioid and asteraceous fynbos types are dominant, with closed-scrub fynbos common along the river courses. Ericaceous and restioid fynbos found in seeps.

Some of the important taxa (^TCape thickets, ^WWetlands) Tall Shrubs: *Diospyros glabra*^T (d), *Olea europaea* subsp. *africana*^T (d), *Psoralea aphylla* (d), *Rhus angustifolia*^T (d), *Dodonaea viscosa* var. *angustifolia*, *Metalasia densa*, *Morella*

cordifolia, Passerina corymbosa, Phylica buxifolia, Protea repens, Rhus incisa^T, Rubus rigidus. Low Shrubs: Cliffortia ferruginea (d), Elytropappus rhinocerotis (d), Eriocephalus africanus var. africanus (d), Leucadendron corymbosum (d), Leucospermum calligerum (d), Passerina truncata subsp. truncata (d), Senecio halimifolius (d), Serruria candicans (d), Athanasia trifurcata, Cliffortia juniperina, C. ruscifolia, Elytropappus gnaphaloides, Euryops pinnatipartitus, Galenia africana, Leucadendron lanigerum var. lanigerum, L. salignum, L. stellare, Oftia africana, Plecostachys serpyllifolia, Stoebe plumosa, Trichocephalus stipularis. Woody Climber: Microloma sagittatum. Herbs: Conyza pinnatifida, Corymbium africanum, Dischisma arenarium, Lebeckia sepiaria. Geophytic Herbs: Pteridium aquilinum (d), Zantedeschia aethiopica^w (d), Geissorhiza imbricata subsp. bicolor^w, G. setacea, Mohria caffrorum, Oxalis goniorrhiza, Spiloxene flaccida. Herbaceous Climber: Dipogon lignosus. Graminoids: Calopsis paniculata (d), Cynodon dactylon (d), Elegia filacea (d), Ficinia brevifolia (d), Ischyrolepis capensis (d), I. tenuissima (d), Juncus capensis (d), Merxmuellera cincta (d), Calopsis rigorata, Cannomois parviflora, Elegia nuta, E. recta, Eragrostis curvula, Pentaschistis curvifolia, P. pallida, Pycreus polystachyos^W, Restio filiformis, Thamnochortus fruticosus, T. punctatus, Willdenowia glomerata, W. incurvata, W. sulcata, W. teres.

Endemic Taxa (Wetlands) Low Shrubs: *Diastella buekii*, *Erica alexandri*, *E. bakeri*, *Marasmodes duemmeri*, *M. undulata*, *Phylica stenopetala*, *Protea mucronifolia*. Succulent Shrub: *Lampranthus schlechteri*. Geophytic Herbs: *Brunsvigia elandsmontana*, *Bulbine monophylla*, *Geissorhiza furva*, *Moraea villosa* subsp. *elandsmontana*.

Conservation Critically endangered. Target 30%. Nearly 10% conserved in the Waterval Nature Reserve, Winterhoek (mountain catchment area) and private reserves such as Elandsberg, Langerug and Wiesenhof Wildpark. More than 75% already transformed for vineyards, olive orchards, pine plantations, urban settlements and by building of the Voëlvlei and Wemmershoek Dams. Alien *Acacia saligna* and *Hakea sericea* are prominent in places. Erosion moderate and very low.

Remarks Previously this was part of renosterveld (e.g. Moll & Bossi 1983, Low & Rebelo 1996), but it is clearly a fynbos type. This unit forms a complicated mosaic with FRs 9 Swartland Shale Renosterveld at its lower extremity, and some of the communities have an ecotonal character, for example where the soils are dominated by clay-rich silts.

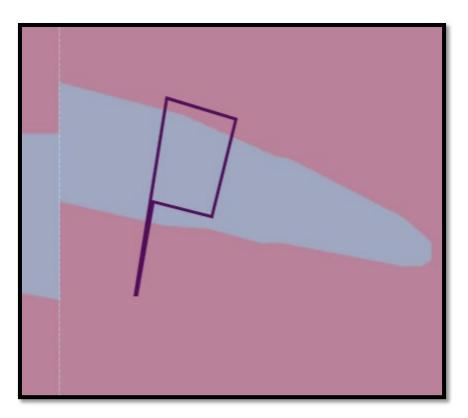


Figure 14: National vegetation cover map showing the mining area within the Swartland Alluvium Fynbos threatened terrestrial ecosystem (FFa 3) (light pink) Swartland Shale Renosterveld threatened terrestrial ecosystem (FRs 9) (Grey). (Image obtained from BGIS Map Viewer – National Vegetation Map).

FAUNA

Various small mammals and reptiles occur are likely to on the property. The fauna at the site will not be impacted by the proposed mining activities as they will be able to move away or through the site, without being harmed. Workers should be educated and managed to ensure that no fauna at the site is harmed. At this stage no resident protected or red data faunal species could be identified within the earmarked footprint. The proposed mining area has previously been used for cattle grazing; however, to prevent any potential incidents, the farm owner has agreed to move the cattle out of this area prior to the start of mining activities. This measure will help ensure the safety of both the cattle and workers on-site. No poaching or hunting of animals will be allowed. All construction vehicles must adhere to a low-speed limit (<40km/h) to avoid collisions with susceptible species such as snakes and tortoises. Trenches and deep excavations should not be left open for extended periods of time as fauna may fall in and become trapped in them. Trenches which are exposed should contain soil ramps allowing fauna to escape the trench.

HUMAN ENVIRONMENT:

CULTURAL AND HERITAGE ENVIRONMENT

The proposed mining footprint was selected over an undisturbed area of the farm with rocky surface used for agriculture (wheat fields / cattle grazing).

The proposed Silty sand and quartzitic sandstone pebbles mining area is located on 5 ha on a portion of portion 2 of the farm Bonne Esperance 83, Tulbagh, Western Cape Province, approximately 11 km northwest of the Gouda Town, Western Cape Province.

The South African Heritage Resources Agency (SAHRA) compiled the Palaeontological (fossil) Sensitivity Map (PSM) to guide developers, heritage officers and practitioners in screening paleontologically sensitive areas at the onset of a project. When the footprint of the earmarked mining area is placed on the PSM, the SAHRIS palaeo-sensitivity map (see https://sahris.sahra.org.za/map/palaeo) the project lies on low sensitivity (blue) rocks and on sands and gravel of unknown palaeosensitivity (white) (as presented in the figure below).

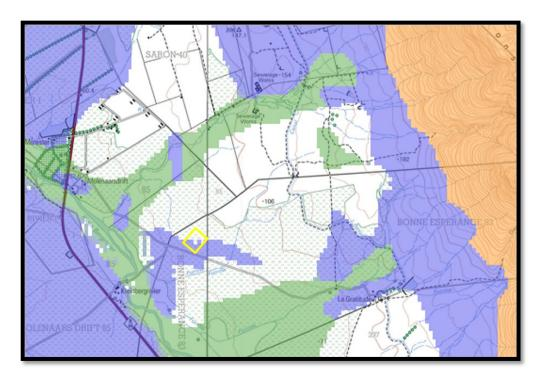


Figure 15: Screenshot from the SAHRIS palaeo-sensitivity map showing the location of the proposed mining area (yellow polygon) Background colours indicate the following degrees of sensitivity: red = very highly sensitive; orange/yellow = high; green = moderate; blue = low; grey = insignificant/zero. (Source: https://sahris.sahra.org.za/map/palaeo).

SOCIO-ECONOMIC ENVIRONMENT

(Information extracted from the Drakenstein Local Municipality Integrated Development Plan – 2024/25 Amendment)

The socio-economic environment of Drakenstein Municipality highlights both its economic strengths and challenges. The municipality has a diverse economy with key contributions from finance, manufacturing, agriculture, and trade, which collectively support economic resilience. The Gross Value Add (GVA) in 2022 was R67 billion, reflecting the municipality's strong financial sector and industrial capacity. However, Drakenstein faces high levels of inequality, with a Gini coefficient of 0.578, partly due to a significant portion of its workforce in low-skilled, low-wage jobs. Unemployment remains a challenge, with an official rate of 18.7% in 2023, though seasonal employment fluctuations suggest the real rate could approach 30%.

The proposed mining area is located within ward 31 of the Drakenstein Local Municipality. Drakenstein Municipality is in South Africa's Cape Winelands District, alongside the Category B municipalities of Stellenbosch, Breede Valley, Witzenberg and Langeberg. The Municipality spans an area of approximately 1 538 km² from Simondium south of the N1 freeway to Saron in the north. Bordered by the Klein Drakenstein, Limiet and Saron Mountain ranges in the east and the agricultural zone to the west of the R45 road, the urban conurbation comprises Paarl, Mbekweni and Wellington, with their respective central business districts in Paarl and Wellington. The outlying hinterland includes smaller rural communities such as Saron and Gouda in the north and Hermon in the mid-west, as well as the adjacent agricultural lands. See the following table for a visual representation of the towns within Drakenstein and its geographic location in the Western Cape Province, South Africa. The Municipality comprises 33 wards.

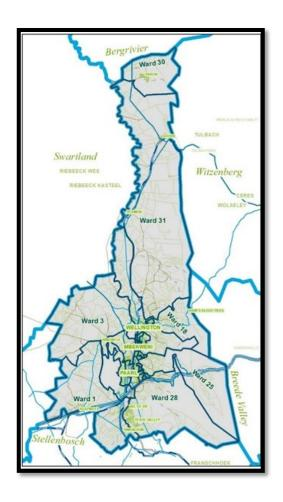


Figure 16: 2021 Ward Demarcation/Location of Drakenstein Municipality (ward 31 is applicable to this application. (Information extracted the Drakenstein Local Municipality Integrated Development Plan – 2024/25 Amendment.)

Population and Household Profile

The population of Drakenstein is 305 281 and the number of households is 76 195. The following table shows the number of households by different ethnic groups. According to Quantec (2023), coloured households represented 54.65% of the total number of households, followed by black African at 28.95%, and white at 16.06%. Indian/Asian households represented the smallest portion of households at 0.34%.

Household Composition by Ethnic Group *Quantec data is regularly updated, and figures may be different from those previously reported.										
No.	Ethnic Group	2019/2020	2020/21	% Share 2020/2021	2021/2022	% Share 2021/2022				
1.	Black	18 838	19 504	28.73%	19 981	28.95%				
2.	Coloured	36 313	37 076	54.62%	37 723	54.65%				
3.	Indian/Asian	225	231	0.34%	234	0.34%				
4.	White	11 056	11 073	16.31%	11 089	16.06%				
Total		66 433	67 883	100%	69 027	100%				

Figure 17: Household Composition by Ethnic Group (Information extracted the Drakenstein Local Municipality Integrated Development Plan – 2024/25 Amendment.) - Source: Quantec Research, 2023.

Economic Profile

According to Quantec Research data (2024), the unemployment rate in Drakenstein in 2023 was 18.7%. However, given the seasonal nature of local employment in the agricultural sector, as well as a too-narrow official definition of unemployment, it is estimated that a more realistic unemployment figure could be close to 30%. In this regard, it is useful to refer to the Gini coefficient, a well-known measure of economic or income inequality. The coefficient ranges from 0 to 1, with 0 representing perfect equality and 1 representing perfect inequality. In 2022/23, the Gini coefficient in the Drakenstein municipal area was recorded by Quantec Research as 0.577, a marginal decrease in inequality compared to a recording of 0.578 in 2021/22. Drakenstein's income inequality can largely be attributed to a growing working age population in low-skilled employment, which typically pays low wages. The table below depicts the socio-economic status of the Municipality, including Gini coefficient data.

No.	Year	Unemployment rate	Youth unemployment	% of working age population in low-skilled employment	Gini coefficient	Illiterate people older than 20 years
1.	2020/21	16.1%	23.8%	30.5%	0.579	11.9%
2.	2021/22	19.7%	28.6%	31.5%	0.578	11.7%
3.	2022/23	18.7%	27.3%	29.7%	0.577	11.8%

Figure 18: Socio-Economic (Information extracted the Drakenstein Local Municipality Integrated Development Plan – 2024/25 Amendment.) - Source: Quantec Research, 2023

Economic Development and Urban Renewal.

Economic development remains a priority for the Municipality. The municipal area has become increasingly populated, with the addition of informal structures and new informal settlements. Consequently, urbanisation and renewal are critical to provide excellent service delivery while managing the increase in informal structures. The Municipality established the Development and Urbanisation Steering Committee (DUSC), which invites prospective developers to invest in the municipal area. As the area becomes more developed, it drives economic growth through job creation. The Municipality also developed an Investment Prospectus with the aim of attracting more investment, which will help grow the economy and, as a result, enable maintenance and expansion of the necessary service delivery for the community. Urbanisation and human settlements are discussed in more detail under PDO 31, while economic development and the role of the DUSC are discussed under PDO 27. These two topics are discussed together because one cannot proceed without the other, allowing the Municipality to adopt a multidisciplinary approach. Economic growth and development

are also monitored monthly through the Section 71 Financial Report. As shown in table 6, the economic sectors that made the largest contributions to the Drakenstein economy in 2022/23 were finance, insurance, real estate, and business services (R7.8 billion); wholesale, retail trade, catering and accommodation (R4.8 billion); manufacturing (R4.6 billion); and community, social and personal services (R3.4 billion). Other sectors that also contributed significantly in 2022/23 included general government (R2.9 billion); agriculture, forestry and fishing (R1.9 billion); transport, storage and communication (R1.9 billion); and construction (R1.4 billion).

No.	Sector	R'000 000	R'000 000					
NO.	Sector	2020/2021	2021/2022	2022/2023				
*Qua	ntec data is regularly updated, and figures may be	different from the	ose previously re	ported.				
1.	Agriculture, Forestry and Fishing	1,690	1,799	1,969				
2.	Mining and Quarrying	61	73	78				
3.	Manufacturing	3,965	4,363	4,621				
4.	Electricity, Gas and Water	566	630	712				
5.	Construction	1,358	1,411	1,446				
6.	Wholesale, Retail Trade, Catering and Accommodation	3,892	4,550	4,878				
7.	Transport, Storage and Communication	1,589	1,718	1,948				
8.	Finance, Insurance, Real Estate and Business Services	6,813	7,358	7,854				
9.	General government	2,727	2,808	2,900				
10.	Community, Social and Personal Services	2,947	3,268	3,409				
Total		25,613	27,982	29,820				

Figure 19: Gross Value Added per Economic Sector within Drakenstein - Source: Statistics South Africa: Census 2001 - 2011.

Education

In Drakenstein Municipality, education is a key factor in promoting socio-economic development and improving residents' quality of life. The municipality has 75 public primary and high schools, three special schools, one university campus, and three further education and training (FET) colleges, primarily located in Wellington. Learner enrolment has shown growth, with over 50,000 learners in 2020, marking a 1.8% increase since 2018. However, the learner retention rate decreased to 66.4% in 2020, signaling challenges like job losses and high unemployment among low-skilled workers.

The municipality's matriculation pass rate has remained relatively strong, reaching 83.7% in 2020, which is higher than the district average. Despite improvements in the number of households receiving basic services, dropout rates among Grade 12 learners remain a concern, driven by economic factors, limited job opportunities, poverty, and social issues such as teenage pregnancies.

Additionally, ten schools in Drakenstein are equipped with libraries and media centres, supporting access to educational resources. The municipality recognizes education's role in shaping a productive workforce and reducing poverty, making it a priority within its development plans.

(b) Description of the current land uses

A portion of portion 2 of the farm Bonne Esperance 83, Tulbagh, Western Cape Province is situated in a rural setting. The R44 forms the south-eastern boundary of the farm. The land use of the proposed mining area on the property mainly comprises of inactive agricultural land.

The main land use of the surrounding properties is agricultural. The following table provides a description of the land uses and/or prominent features that currently occur within a 500 m radius of the proposed site:

Table 11: Land uses and/or prominent features that occur within 500 m radius of S1.

LAND USE CHARACTER	YES	NO	DESCRIPTION
Natural area	YES	-	The study area is surrounded by natural areas used for agricultural (wheat fields) purposes.
Low density residential	-	NO	
Medium density residential	-	NO	
High density residential	-	NO	
Informal residential	-	NO	
Retail commercial & warehousing	-	NO	
Light industrial	-	NO	
Medium industrial	-	NO	
Heavy industrial	-	NO	

LAND USE CHARACTER	YES	NO	DESCRIPTION
Power station	-	NO	
High voltage power line	-	NO	
Office/consulting room	-	NO	
Military or police base / station /	_	NO	
compound	-		
Spoil heap or slimes dam	-	NO	
Quarry, gravel or borrow pit	-	NO	
Dam or reservoir		NO	
Hospital/medical centre	-	NO	
School/ crèche	-	NO	
Tertiary education facility		NO	
Church	-	NO	
Old age home	-	NO	
Sewage treatment plant	-	NO	
Train station or shunting yard	-	NO	
Railway line	-	NO	
Major road (4 lanes or more)	-	NO	
Airport	-	NO	
Harbour	-	NO	
Sport facilities	-	NO	
Golf course	-	NO	
Polo fields	-	NO	
Filling station	-	NO	
Landfill or waste treatment site	-	NO	
Plantation	-	NO	
A			The proposed footprint is inactive but still
Agriculture	-	NO	forms part of an agricultural active farm.
River, stream or wetland		NO	
Nature conservation area	-	NO	
Mountain, hill or ridge		NO	
Museum	-	NO	
Historical building	-	NO	
Protected Area	-	NO	
Graveyard	-	NO	
Archaeological site	-	NO	
Other land uses (describe)	\/=c		The entrance road to the application area
	YES		passes Naledi Resort accommodation farm
			to the right and a chicken farm on the left.

(c) Description of specific environmental features and infrastructure on the site.

SPECIFIC ENVIRONMENTAL FEATURES

SITE SPECIFIC TOPOGRAPHY

The area surrounding Gouda predominantly consists of low-lying, gently undulating plains which are utilized extensively for agriculture, especially for grain farming and vineyards. These plains are bordered by steep, rugged mountains that rise dramatically from the valley floor, creating a picturesque contrast and adding to the area's scenic value. The topography is also shaped by the Berg River, which flows northward and provides an essential water source, supporting both agricultural and ecological needs in the region.

The site lies at an elevation of approximately 100 meters above sea level. This elevation places it within the relatively low-lying Breede River Valley, which is bordered by dramatic mountainous terrain that influences the region's microclimates and landscape. The valley itself is characterized by flat to gently rolling plains, ideal for agriculture, with fertile soils supporting extensive grain farming and vineyards.

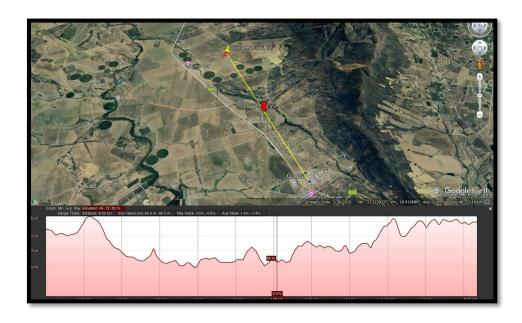


Figure 20: Elevation profile of the proposed mining footprint (Image obtained from Google Earth).

SITE SPECIFIC VISUAL CHARACTERISTICS

The proposed mining activities will be visible within close proximity (±1 km radius) of the footprint. However, as one moves away the visibility of the area greatly lessens. The figure below shows the viewshed analysis for the footprint within a ±10 km radius. The green shaded areas show the positions from where the mining area will be visible. The viewshed analysis indicated that the proposed mining operation for silty sand and quartzitic sandstone pebbles will have a low visual impact. Although the mining area will be visible from the public road (R44), approximately 2.5 km away, the temporary nature and small scale of the excavation activities mean that the impact will be minimal. The mining will involve equipment similar to that used in farming operations, further blending into the agricultural landscape. Following successful rehabilitation of the site upon closure of the mine, no lasting visual impact is anticipated.



Figure 21: Viewshed of the proposed mining footprint where the green shaded areas show the positions from where the mining area (Proposed mining area) will be visible. (Image obtained from Google Earth).

SITE SPECIFIC AIR AND NOISE QUALITY

Air quality in the study area is generally good due to its rural location and lower levels of industrial activity compared to urban areas. However, dust generation from agriculture, unpaved roads, and construction activities can impact local air quality, especially during dry and windy seasons. For the proposed borrow pit, specific measures will be required to mitigate dust emissions, such as the use of water spray systems on haul roads and dust suppressants on exposed soil.

Emission into the atmosphere is controlled by the National Environmental Management: Air Quality Act, 2004. The proposed mining activity does not trigger an application in terms of the said act. The proposed activity will contribute the emissions mechanical mining equipment to the receiving environment for the duration of the operational phase. Should the permit holder implement the mitigation measures proposed in this document and the EMPR the impact on the air quality of the surrounding environment is deemed to be of low significance and compatible with the current land use.

Noise levels in the area are typically low, reflecting its rural character and distance from major urban centres. However, periodic noise sources include agricultural machinery, transport trucks on regional roads, and operational sounds from the wind

farms. The construction and operation of the borrow pit may temporarily increase noise levels, particularly from excavating machinery, loading, and transporting materials. To manage this, operations will likely be limited to daylight hours, and noise-dampening equipment and barriers can help minimize disturbance to nearby residents and wildlife.

Overall, the areas air and noise quality are maintained at favourable levels, but development projects will require careful planning and monitoring to avoid significant impacts on the local environment and community well-being.

The potential impact on the noise ambiance of the receiving environment is expected to be of low significance.

SITE SPECIFIC GEOLOGY AND SOIL

The geology of the proposed borrow pit site is primarily composed of phyllite shale, schist, and greywacke from the Porterville Formation within the Malmesbury Group. Some areas are covered by alluvium, terrace gravel, and talus deposits on the midslopes. The site's soil classification falls within the Db48 land type, characterized by moderately deep, medium-textured soils with a fairly uniform composition. These soils are generally suited for rainfed crop production but have limitations such as a high stone content, which reduces their water-holding capacity and may impact productivity in drier periods.

According to the Agriculture Assessment Report (Appendix M), the specialist concluded that with effective mitigation measures, including careful soil management, erosion control, and post-mining rehabilitation, the impact on agricultural productivity can be minimized. These steps are essential to restoring the land for agricultural use and preserving its economic and ecological value within the region. Overall, while the proposed mining activities may temporarily alter the agricultural landscape, proper rehabilitation and management will allow for the sustainable use of the land in the future. Therefore, from an agricultural impact point of view, it is recommended that the development be approved.

SITE SPECIFIC HYDROLOGY

The proposed application falls within a critical hydrological region characterized by its proximity to the Berg River, a key water resource that supports agriculture, industry, and ecological needs. The Department of Water and Sanitation (DWS) classifies the area within the Berg-Olifants Water Management Area (WMA), one of South Africa's primary water management regions. This WMA is managed to ensure sustainable water supply and quality, balancing the needs of urban development, agriculture, and conservation.

The Berg River, originating in the Franschhoek Mountains and flowing northward, is the primary catchment area for Gouda. This river and its tributaries serve as an essential source of water, with Gouda specifically located within the Lower Berg subcatchment. Water flow in this region is seasonal and influenced by winter rainfall, contributing to the river's variable flow rates and necessitating efficient water management.

The proposed project does require a Water Use Authorisation in terms of Section 39 of the National Water Act, 1998 (Act No 36 of 1998). As per the Risk Matrix Assessment (please see Appendix M1). The assessment process indicated low-risk impacts, it's crucial to note that it was conducted without on-site verification. Given the potential for unforeseen ecological consequences, particularly regarding vegetation disturbance, water quality degradation, and sediment runoff, a cautious approach is necessary.

Although the project may qualify for General Authorisation, it is imperative to implement robust mitigation measures and consider additional on-site verification to minimize environmental impact and ensure sustainable development. A non-prioritised manmade wetland is located within 500m of the site. This wetland appears to be a small dam system considering the surrounding landscape characteristics, it is possible that the wetland system could extend into the site footprint. Although the extensive history of agricultural farming on the site would suggest that the wetland unit is likely to be highly degraded. Any water required for the implementation of the project will be sources from an authorised source and transported to site. Water required for the implementation of the project will be sourced from an authorised source and transported to site. The use of potable water for dust suppression should be avoided as far as practically possible.

The National Web-based Environmental Screening Tool has characterised the aquatic sensitivity of the project area (mining area) as "Low". The desktop assessment and site visit agreed with this rating.

The site-specific hydrology of the proposed development area indicates that the area includes a significant non-perennial stream located within 100 meters of the mining footprint. This stream has been extensively canalised and modified due to surrounding agricultural activities, influencing its natural hydrological flow and overall ecological condition. Additionally, approximately 1 km from the proposed site lies the Berg Klein River, a perennial water body that is unlikely to be impacted by the mining activities, given the distance and nature of the operation.

A small non-prioritised man-made wetland is located within 500 meters of the site. This wetland, resembling a dam system, could potentially extend into the project area. However, the extensive history of agricultural use suggests significant degradation of this wetland. The potential interaction of the borrow pit with this hydrological feature is an important consideration, especially concerning runoff and erosion risks. Changes to surface and subsurface hydrology could result from excavation activities, potentially impacting local water flow and promoting sedimentation.

With the implementation of mitigation measures the risks/impacts will remain Low if done effectively.

SITE SPECIFIC MINING AND BIODIVERSITY CONSERVATION AREAS

As was already indicated, the mining footprint falls over an area with a moderate relevance for biodiversity and a corresponding grade of moderate risk for mining when it is overlaid over the Mining and Biodiversity Map. Areas of intermediate risk biodiversity importance are listed as follows in the Mining and Biodiversity Guidelines: "These areas are of moderate biodiversity value." The guideline notes that environmental screening, the EIA and specialists should focus on confirming the presence and significance of biodiversity features and provide a site-specific basis on which to apply the mitigation hierarchy to inform regulatory decision-making.

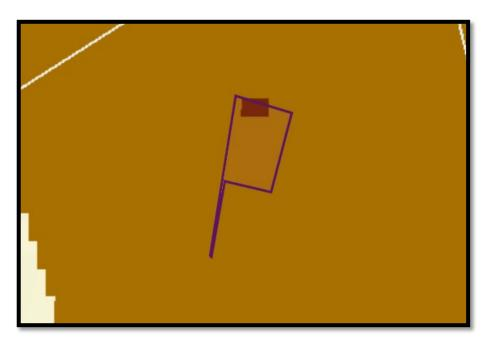


Figure 22: The Mining and Biodiversity importance map with the proposed mining footprint indicated by the purple polygon. Light brown – moderate biodiversity importance, moderate risk for mining, light brown – moderate biodiversity Importance, moderate risk for mining (image obtained from the BGIS Map Viewer – Mining Guidelines).

Impact Statement

An impact statement is required as per the NEMA regulations with regards to the proposed development. The impact statement for the mining permit project on Bonne Esperance Farm 83 as per the Terrestrial Biodiversity Impact Assessment Report (Appendix M2) highlights several ecological and environmental considerations. Key points include:

The proposed development site is located within an area mapped as "CBA1: Terrestrial" and "ESA2: Restore from other land use" illustrated in the figure below;



The CBA1 area does not accurately reflect the situation on site since it occurs within an agricultural field. Furthermore, the ESA classification also does not accurately reflect the situation on site and is likely correlated with the presence of a small, modified watercourse occurring on the eastern side of the proposed development site. Ground truthing confirmed that no SCC occur within the proposed development site, or within 200 m (the minimum required buffer zone for plant SCC according to the SANBI Species Environmental Assessment Guideline) of the proposed development site boundary.

No alien or NEM:BA A&IS Regulations listed species were observed in the proposed development site. Management of any occurring IAPs is necessary throughout the project lifecycle to prevent ecological imbalance.

The Relative Biodiversity Theme Sensitivity for the proposed development site and surrounds, according to the online screening tool, was scored as "Very High". This is due to the proposed development site being mapped to occur within CBA 1 (Terrestrial), ESA 2 (Restore from other land use), and two threatened ecosystems (Swartland Alluvium Fynbos [EN] and Swartland Shale Renosterveld [CR]). Ground truthing confirmed that almost the entire proposed development site overlies an active agricultural field, and the site therefore does not qualify for CBA or ESA criteria. Also, neither Swartland Alluvium Fynbos nor Swartland Shale Renosterveld occur on site. The true Relative Biodiversity Theme Sensitivity of the site can instead be considered as "Low" according to the criteria given by Government Notice 320 of Government Gazette 43110 (March 2020).

SITE SPECIFIC GROUNDCOVER

The site-specific groundcover of the mining area consists of within the proposed development area, describing various vegetation communities and their ecological importance. The assessment reveals that the development area primarily consists of disturbed farmland communities with minimal remaining natural habitat and low ecological significance due to ongoing agricultural impacts. Specific observations include:

Farmland Community (Variant A and B) - Classified as "Very Low" in terms of conservation and functional integrity. The site has no natural connectivity, and it is unlikely to recover its original species composition due to the extensive disturbances from farming activities.

Riparian Community - A small area classified similarly as "Very Low" because it borders a modified perennial stream and does not represent true riparian vegetation due to surrounding impacts.

The assessment concludes that these areas are not designated as "No-Go" zones, meaning they do not hold substantial biodiversity value warranting strict protection, thus minimizing potential ecological impacts if developed




Figure 23: Various photos representative of the proposed development site and surrounds, which aim to show the site-specific vegetation and its condition. A and B represent the farmland plant community type "variant A" information obtained from the Terrestrial Biodiversity Impact Assessment Report (Appendix M2),

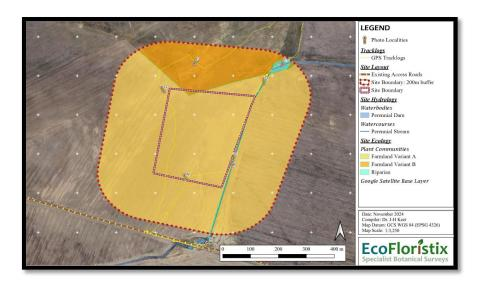


Figure 24: Plant communities that were observed in the proposed development site and surrounds, as well as general site ecology and other relevant information. - information obtained from the Terrestrial Biodiversity Impact Assessment Report (Appendix M2),

According to the Terrestrial Biodiversity Assessment report (Appendix M2) the site's groundcover primarily consists of fallow agricultural land with no intact patches of the Swartland Alluvium Fynbos or Swartland Shale Renosterveld, two nationally significant vegetation types nearby. Although Swartland Shale Renosterveld is classified as Critically Endangered and Swartland Alluvium Fynbos as Endangered, no remnants of these ecosystems are within the development boundary. Ground truthing confirmed that no SCC occur within the proposed development site, or within 200 m (the minimum required buffer zone for plant SCC according to the SANBI Species Environmental Assessment Guideline) of the proposed development site boundary.

Construction Phase

During construction, impacts will include the removal of vegetation, topsoil stripping, and ground disturbance and temporary habitat disruption. With proper mitigation these impacts can be managed. Alien species control will also be necessary to prevent invasive plants from taking hold on disturbed soil.

Operational Phase

The area through continuous excavation, stockpiling, and material transport, affecting soil stability and leading to further plant loss. Implementing dust control, restricted access, and ongoing alien plant management can help to minimize these impacts. The operation's design, which involves mining small sections in phases, followed by immediate rehabilitation, will limit prolonged exposure and prevent extensive ecological degradation.

Potential Cumulative Impacts

The cumulative impacts may include long-term habitat modification and increased risk of invasive species. Given that surrounding regions are already significantly modified for agriculture, the project's isolated ecological footprint may add minimal further degradation at a larger scale. However, proactive rehabilitation and strict control of invasive plants can help ensure the site's ecological resilience and compatibility with surrounding landscapes.

Conclusion

Overall, with phased mining and careful rehabilitation and alien plant management the project's impacts on local vegetation and ecosystem integrity are expected to be minimal and manageable. Implementing the recommended Environmental Management Programme (EMPr) will support the eventual ecological recovery of the site post-mining.

SITE SPECIFIC FAUNA

Various small mammals and reptiles occur are likely to on the property. The fauna at the site will not be impacted by the proposed mining activities as they will be able to move away or through the site, without being harmed. Workers should be educated and managed to ensure that no fauna at the site is harmed. At this stage no resident protected or red data faunal species could be identified within the earmarked footprint. The proposed mining area has previously been used for cattle grazing; however, to prevent any potential incidents, the farm owner has agreed to move the cattle out of this area prior to the start of mining activities. This measure will help ensure the safety of both the cattle and workers on-site. No poaching or hunting of animals will be allowed. All construction vehicles must adhere to a low-speed limit (<40km/h) to avoid collisions with susceptible species such as snakes and tortoises. Trenches and deep excavations should not be left open for extended periods of time as fauna may fall in and become trapped in them. Trenches which are exposed should contain soil ramps allowing fauna to escape the trench.

SITE SPECIFIC CULTURAL AND HERITAGE ENVIRONMENT

The proposed mining project on Portion 2 of Farm Bonne Esperance 83, located between Gouda and Saron, Western Cape, is set within an area that holds various cultural and heritage considerations. Below are the specific impacts and observations relevant to this site:

1. Cultural and Heritage Landscape

Historical Significance: The town of Saron, located over 4 km from the proposed mining site, has notable historical importance, beginning as a mission station in the mid-19th century. The structures in the historical core of Saron and nearby areas are of cultural interest, but due to the significant distance, the direct impact of the proposed mining activity on these resources is minimal.

The mountains to the east of the site are considered visually significant cultural features. The proposed mining activities, due to their relatively small scale and temporary nature, are not expected to result in substantial long-term alterations to the visual landscape.

The site has shown evidence of Early Stone Age artefacts, with only eight artefacts identified during preliminary assessments. This density is considerably lower than other nearby areas that warranted extensive mitigation. Consequently, the mining activities are anticipated to have a negligible impact on archaeological resources, as the artefacts present do not indicate significant archaeological deposits.

The site lies on Quaternary sand, terrace gravels, and metamorphosed rocks of the Porterville Formation, part of the Malmesbury Group. These formations, formed around 550 million years ago during the Pan-African orogeny, have experienced significant metamorphic processes that would have destroyed any original fossils if present.

According to the SAHRIS palaeosensitivity map, the site lies on formations with low to unknown sensitivity. The overlying sediments of sands and gravels are highly mobile and lack the fine-grained, low-energy conditions required for fossil preservation. Consequently, the potential for fossil finds is minimal.

Although the likelihood of significant fossil discovery is very low, a Fossil Chance Find Protocol has been recommended by the specialist. This protocol ensures that any unexpected palaeontological material encountered during excavation is handled appropriately and reported to Heritage Western Cape for further action.

Anticipated Impacts of Mining Activity:

Archaeological:

Negligible impact due to the sparse presence of Early Stone Age artefacts.

Paleontological:

No significant impact anticipated due to the low palaeosensitivity of the site. The implementation of a Fossil Chance Find Protocol will safeguard any potential but unlikely discoveries.

While the site is situated within a region of cultural and natural importance, the mining activities are unlikely to significantly disturb the identified heritage resources, archaeological findings, or paleontological context. Appropriate mitigation measures, such as adherence to heritage protocols and monitoring during excavation, will ensure compliance with heritage conservation requirements.

Should the Applicant implement the mitigation measures proposed in the EMPr the impact of the proposed activity on the surrounding area in general is deemed to be of low significance. In light of this, a Heritage Impact Assessment was not deemed necessary by the heritage specialist. Heritage Western Cape confirmed that, since there is no reason to believe that the proposed development of a 5 hectare mine on Farm 83 Portion 2, Bonne Esperance, Tulbagh will impact on heritage resources, no further action under Section 38 of the National Heritage Resources Act (Act 25 of 1999) is required.

SITE SPECIFIC INFRASTRUCTURE

No infrastructure has been established on the property that can be affected by the proposed development.

During the environmental impact assessment process, the feasibility of the proposed site was assessed to identify fatal flaws that are deemed as severe as to prevent the activity continuing or warrant a site or project alternative. The outcome of the assessment showed that should the mitigation measures and monitoring programmes proposed in this document be implemented, no fatal flaws could be identified that prevents the activity continuing.

(d) Environmental and current land use map.

(Show all environmental and current land use features)

The environmental and current land use map is attached as Appendix B.

v) Impacts and risks identified including the nature, significance, consequence, extent, duration and probability of the impacts, including the degree to which these impacts

(Provide a list of the potential impacts identified of the activities described in the initial site layout that will be undertaken, as informed by both the typical known impacts of such activities, and as informed by the consultations with affected parties together with the significance, probability, and duration of the impacts. Please indicate the extent to which they can be reversed, the extent to which they may cause irreplaceable loss of resources, and can be avoided, managed or mitigated.)

The following potential impacts were identified of each main activity in each phase of the proposed project. The significance rating was determined using the methodology as explained under *vi*) *Methodology Used in Determining and Ranking the Significance*. The impact rating listed below was determined for each impact **prior** to bringing the proposed mitigation measures into consideration. The degree of mitigation indicates the possibility of partial, full or no mitigation of the identified impact.

SITE ESTABLISHMENT & INFRASTRUCTURE DEVELOPMENT:

Alteration of the agricultural sense of place

							Significance					
									Low-		Medium-	
								Low	Medium	Medium	High	High
			Consequence					1 -		10 - 14.9	15 –	20 -
Severity	Duration	Extent		Probability	Frequency	Likelih	nood	4.9	5 - 9.9	10 - 14.9	19.9	25
Rating: Medium Site Layout Alternative 1					Degree of Mitigation: None							
2	2	1	1.6	5	2	3.5		5.6				

Loss of agricultural land for duration of mining

							Significance					
								Low	Low- Medium	Medium	Medium- High	High
Severity	Duration	Extent	Consequence	Probability	Frequency	Likelil	nood	1 - 4.9	5 - 9.9	10 - 14.9	15 – 19.9	20 - 25
Rating: Medium Site Layout Alternative 1					Degree of Mitigation: None							
2	4	1	2.3	5	5	5		11.5				

Visual intrusion as a result of site establishment

							Significance					
								Low	Low- Medium	Medium	Medium- High	High
Severity	Duration	Extent	Consequence	Probability	Frequency	Likelil	nood	1 - 4.9	5 - 9.9	10 - 14.9	15 – 19.9	20 -
Rating: Medium Site Layout Alternative 1					Degree of Mitigation: None							
2	2	1	1.6	4	3	3.5		5.6				

Potential impact on fauna within the footprint area

									;	Significance)	
								Low	Low- Medium	Medium	Medium- High	High
Severity	Duration	Extent	Consequence	Probability	Frequency	Likelil	nood	1 - 4.9	5 - 9.9	10 - 14.9	15 – 19.9	20 - 25
Rating: M	edium		Site Layout Alte	ernative 1		Degr	ee of Mi	itigation: Fu	ıll			
2	4	1	2.3	2	2	2		4.6				

Potential impact on vegetation and listed and/or protected plant species

									,	Significance)	
								Low	Low- Medium	Medium	Medium- High	High
Severity	Duration	Extent	Consequence	Probability	Frequency	Likelil	nood	1 - 4.9	5 - 9.9	10 - 14.9	15 – 19.9	20 - 25
Rating: M	ledium		Site Layout Alto	<u> </u>			Degr	ee of M	itigation: Fu	ıll		
1	4	1	2	1	2	1.5		3				

Dust nuisance due to site establishment

								Low Medium Medium		Significance)	
									Low-		Medium-	
								Low	Medium	Medium	High	High
Severity	Duration	Extent	Consequence	Probability	Frequency	Likelih	nood	1 - 4.9	5 - 9.9	10 - 14.9	15 – 19.9	20 - 25
Rating: M	edium		Site Layout Alte	Probability Frequency ite Layout Alternative 1			Degr	ee of Mi	tigation: Fι	ıll		
3	4	1	2.6	4	3	3.5		9.1				

Potential impact on archaeological artefacts

									;	Significance)	
								Low	Low- Medium	Medium	Medium- High	High
Severity	Duration	Extent	Consequence	Probability	Frequency	l ikelil	nood	1 - 4.9	5 - 9.9	10 - 14.9	15 – 19.9	20 - 25
Rating: M		LATORI	Site Layout Alte	Probability Frequency Likelihood				tigation: Fu	ıll	13.3	20	
2	5	5	4	1	1	1		4				

New job opportunities as a result of the mining operation (Positive Impact)

									;	Significance)	
								Low	Low- Medium	Medium	Medium- High	High
Severity	Duration	Extent	Consequence	Probability	Frequency	Likelil	hood	1 - 4.9	5 - 9.9	10 - 14.9	15 – 19.9	20 - 25
Rating: M	ledium		Site Layout Alte	ite Layout Alternative 1			Degr	ee of M	itigation: N/	Ά		
4	4	5	4.6	5	5	5		23				

CONSTRUCTION OF SITE ACCESS ROAD:

Visual intrusion caused by construction of site access road

									;	Significance)	
									Low-		Medium-	
								Low	Medium	Medium	High	High
			Consequence					1 -		10 - 14.9	15 –	20 -
Severity	Duration	Extent		Probability	Frequency	Likelil	nood	4.9	5 - 9.9	10 - 14.9	19.9	25
Rating: M	edium		Site Layout Alte	ernative 1		Degr	ee of Mi	itigation: N	one			
3	3	1	2.3	4	2	3		6.9				

Loss of stockpiled topsoil during construction of access road

									;	Significance)	
									Low-		Medium-	
								Low	Medium	Medium	High	High
Severity	Duration	Extent	Consequence	Probability	Frequency	Likelih	nood	1 - 4.9	5 - 9.9	10 - 14.9	15 – 19.9	20 - 25
Rating: M	Rating: Medium Site Layout Alternative 1				Degr	ee of Mi	itigation: No	one				
1	1	1	1	1	1	1	•	1				

Dust nuisance as a result of the construction of access road

										Significance)	
									Low-		Medium-	
								Low	Medium	Medium	High	High
			Consequence					1 -		10 - 14.9	15 –	20 -
Severity	Duration	Extent		Probability	Frequency	Likelih	nood	4.9	5 - 9.9	10 - 14.9	19.9	25
Rating: M	edium		Site Layout Alte	Probability Frequency te Layout Alternative 1			Degr	ee of Mi	itigation: Fι	ıll		
2	3	2	2.3	4	4	4		9.2				

Noise nuisance generated by earthmoving machinery

									;	Significance)	
									Low-		Medium-	
								Low	Medium	Medium	High	High
			Consequence			1		1 -		10 - 14.9	15 –	20 -
Severity	Duration	Extent		Probability	Frequency	Likelih	nood	4.9	5 - 9.9	10 - 14.9	19.9	25
Rating: M	ledium		Probability Frequency Site Layout Alternative 1				Degr	ee of M	itigation: Fι	ıll		
2	3	2	2.3	4	4	4		9.2				

Potential erosion of denuded areas

										Significance)	
								Low	Low- Medium	Medium	Medium- High	High
Severity	Duration	Extent	Consequence	Probability	Frequency	Likelil	nood	1 - 4.9	5 - 9.9	10 - 14.9	15 – 19.9	20 - 25
Rating: M	ledium		Site Layout Alte	, , , , , , , , , , , , , , , , , , ,			Degr	ee of M	itigation: Fι	ıll		
3	3	1	2.3	4	2	3		6.9				

Potential contamination of footprint area and surface runoff as a result of hydrocarbon spillages

									;	Significance)	
								Low	Low- Medium	Medium	Medium- High	∐iah
	•				1			LOW	Medium	Medium	Ŭ	High
			Consequence					1 -		10 - 14.9	15 –	20 -
Severity	Duration	Extent		Probability	Frequency	Likelil	nood	4.9	5 - 9.9	10 - 14.9	19.9	25
Rating: M	edium		Site Layout Alte	ernative 1		Degree of Mi			itigation: Fu	ıll		
3	3	1	2.3	4	4	4		9.2				

STRIPPING AND STOCKPILING OF TOPSOIL AND/OR OVERBURDEN:

Visual intrusion caused by mining activities.

									;	Significance)	
									Low-		Medium-	
								Low	Medium	Medium	High	High
Severity	Duration	Extent	Consequence	Probability	Frequency	Likelih	ood	1 - 4.9	5 - 9.9	10 - 14.9	15 – 19.9	20 - 25
Rating: M	ledium		Site Layout Alternative 1				Degr	ee of Mi	tigation: N	one		
3	3	1	2.3	4	4	4		9.2				

Loss of stockpiled topsoil during mining and stockpiling (no topsoil available on site)

							Significance						
								Low	Low- Medium	Madium	Medium-	Lliab	
								Low	wedium	Medium	High	High	
			Consequence					1 -		40 440	15 –	20 -	
Severity	Duration	Extent		Probability	Frequency	Likelil	nood	4.9	5 - 9.9	10 - 14.9	19.9	25	
Rating: M	edium		Site Layout Alternative 1				Degr	gree of Mitigation: Full					
1	1	1	1	1	1	1		1					

Dust nuisance as a result of the disturbance of soil

							Significance						
									Low-		Medium-		
								Low	Medium	Medium	High	High	
			Consequence					1 -		10 - 14.9	15 –	20 -	
Severity	Duration	Extent		Probability	Frequency	Likelih	nood	4.9	5 - 9.9	10 - 14.9	19.9	25	
Rating: M	edium		Site Layout Alternative 1				Degr	gree of Mitigation: Full					
2	3	2	2.3	4	4	4		9.2					

Noise nuisance generated by earthmoving machinery

									,	Significance)	
									Low-		Medium-	
								Low	Medium	Medium	High	High
			Consequence					1 -		10 - 14.9	15 –	20 -
Severity	Duration	Extent		Probability	Frequency	Likelih	nood	4.9	5 - 9.9	10 - 14.9	19.9	25
Rating: M	ledium		Site Layout Alternative 1				Degr	ee of Mi	tigation: Fι	ıll		
2	3	2	2.3	4	4	4		9.2				

Potential impact on local fauna due to disturbance and loss of available habitat

										Significance)	
								Low	Low- Medium	Medium	Medium- High	High
Severity	Duration	Extent	Consequence	Probability	Frequency	Likelil	nood	1 - 4.9	5 - 9.9	10 - 14.9	15 – 19.9	20 - 25
Rating: M	ledium		Site Layout Alte				ee of M	itigation: Fι	ıll			
2	4	1	2.3	4	4	4		9.2				

Potential erosion of denuded areas

									;	Significance)	
								Low	Low- Medium	Medium	Medium- High	High
Severity	Duration	Extent	Consequence	Probability	Frequency	Likelil	nood	1 - 4.9	5 - 9.9	10 - 14.9	15 – 19.9	20 - 25
Rating: M	ledium		Site Layout Alte	ernative 1			Degr	ee of Mi	tigation: Fu	ıll		
3	3	1	2.3	4	2	3		6.9				

Loss of stockpiled material due to ineffective storm water control

									;	Significance)	
									Low-		Medium-	
								Low	Medium	Medium	High	High
			Consequence					1 -		10 - 14.9	15 –	20 -
Severity	Duration	Extent		Probability	Frequency	Likelil	nood	4.9	5 - 9.9	10 - 14.9	19.9	25
Rating: M	edium		Site Layout Alte	ernative 1		Degree of Mitigation: Ful			ıll			
3	3	1	2.3	4	2	3		6.9				

Potential contamination of footprint area and surface runoff as a result of hydrocarbon spillages

									;	Significance)	
									Low-		Medium-	
								Low	Medium	Medium	High	High
Severity	Duration	Extent	Consequence	Probability	Frequency	Likelil	nood	1 - 4.9	5 - 9.9	10 - 14.9	15 – 19.9	20 - 25
Rating: N	ledium		Site Layout Alto	ernative 1		Degree of Mitigation: Full						
3	3	1	2.3	4	4	4		9.2				

EXCAVATION, LOADING AND HAULING TO THE PROCESSING PLANT

Visual intrusion as a result of excavation and from loading and vehicles transporting the material

									;	Significance)	
									Low-		Medium-	
								Low	Medium	Medium	High	High
			Consequence					1 -		10 - 14.9	15 –	20 -
Severity	Duration	Extent		Probability	Frequency	Likelih	nood	4.9	5 - 9.9	10 - 14.9	19.9	25
Rating: M	edium		Site Layout Alte				Degr	ee of Mi	itigation: N	one		
3	3	1	2.3	4	2	3	•	6.9				

Dust nuisance due to excavation and from loading and vehicles transporting the material

									;	Significance)	
								Low	Low- Medium	Medium	Medium- High	High
Severity	Duration	Extent	Consequence	Probability	Frequency	Likelil	nood	1 - 4.9	5 - 9.9	10 - 14.9	15 – 19.9	20 - 25
Rating: M	edium		Site Layout Alte	, , , , ,			ee of M	itigation: Fu	ıll			
3	3	1	2.3	4	4	4		9.2				

Noise nuisance as a result of the mining activities

									,	Significance)	
								Low	Low- Medium	Medium	Medium- High	High
Severity	Duration	Extent	Consequence	Probability	Frequency	Likelil	nood	1 - 4.9	5 - 9.9	10 - 14.9	15 – 19.9	20 - 25
Rating: M	edium		Site Layout Alte	ernative 1			Degr	ee of Mi	itigation: Fι	ıll		
3	3	1	2.3	4	2	3 6.9						

Unsafe working environment for employees

									;	Significance)	
									Low-		Medium-	
								Low	Medium	Medium	High	High
			Consequence					1 -		10 11 0	15 –	20 -
Severity	Duration	Extent		Probability	Frequency	Likelil	nood	4.9	5 - 9.9	10 - 14.9	19.9	25
Rating: M	edium		Site Layout Alte					ee of Mi	itigation: Fu	ıll		
3	3	1	2.3	4	4	4		9.2				

Soil contamination from hydrocarbon spills and/or littering

										Significance)	
									Low-		Medium-	
								Low	Medium	Medium	High	High
			Consequence					1 -		10 11 0	15 –	20 -
Severity	Duration	Extent		Probability	Frequency	Likelil	nood	4.9	5 - 9.9	10 - 14.9	19.9	25
Rating: M	edium		Site Layout Alte	ernative 1		Degree of Mitigation: Full						
3	4	1	2.6	4	5	4.5		11.7				

Potential impact on areas of palaeontological concern

									;	Significance)	
									Low-		Medium-	
								Low	Medium	Medium	High	High
			Consequence					1 -		10 - 14.9	15 –	20 -
Severity	Duration	Extent		Probability	Frequency	Likelih	nood	4.9	5 - 9.9	10 - 14.9	19.9	25
Rating: M	edium		Site Layout Alte	ernative 1			Degree of Mitigation: Full					
2	4	1	2.3	2	2	2		4.6				

Facilitation of erosion due to mining activities

										Significance)	
									Low-		Medium-	
								Low	Medium	Medium	High	High
			Consequence					1 -		10 - 14.9	15 –	20 -
Severity	Duration	Extent		Probability	Frequency	Likelil	nood	4.9	5 - 9.9	10 - 14.9	19.9	25
Rating: M	edium		Site Layout Alte	ernative 1			Degr	ee of Mi	tigation: Fι	ıll		
3	3	1	2.3	4	2	3		6.9				

PROCESSING, STOCKPILING AND TRANSPORTING OF MATERIAL:

Dust nuisance generated at the processing plant

									;	Significance)	
								Low	Low- Medium	Medium	Medium- High	High
Severity	Duration	Extent	Consequence	Probability	Frequency	Likelil	nood	1 - 4.9	5 - 9.9	10 - 14.9	15 – 19.9	20 - 25
Rating: M	edium		Site Layout Alte	ernative 1			Degr	ee of M	itigation: Fu	ıll		
3	3	1	2.3	4	2	3		6.9				

Noise nuisance stemming from operation of the processing plant

									;	Significance)	
								Low	Low- Medium	Medium	Medium- High	High
Severity	Duration	Extent	Consequence	Probability	Frequency	Likelil	nood	1 - 4.9	5 - 9.9	10 - 14.9	15 – 19.9	20 - 25
Rating: M	edium		Site Layout Alte	ernative 1			Degr	ee of M	itigation: Fu	ıll		
3	3	1	2.3	4	2	3		6.9				

Visual intrusion as a result of operation of the processing plant

										Significance)	
								Low	Low- Medium	Medium	Medium- High	High
			Consequence					1 -	Woodan		15 –	20 -
Severity	Duration	Extent	·	Probability	Frequency	Likelil	nood	4.9	5 - 9.9	10 - 14.9	19.9	25
Rating: M	ledium		Site Layout Alte	Layout Alternative 1			Degr	ee of Mi	itigation: Fι	ıll		
3	3	1	2.3	4	2	3		6.9				

Potential contamination of environment due to improper waste management

									;	Significance)	
									Low-		Medium-	
								Low	Medium	Medium	High	High
			Consequence					1 -		10 - 14.9	15 –	20 -
Severity	Duration	Extent		Probability	Frequency	Likelil	nood	4.9	5 - 9.9	10 - 14.9	19.9	25
Rating: M	edium		Site Layout Alte	ernative 1	' 			ee of Mi	itigation: Fu	ıll		
3	3	1	2.3	4	4	4		9.2				

Overloading of trucks impacting road infrastructure

										Significance)	
									Low-		Medium-	
								Low	Medium	Medium	High	High
			Consequence					1 -		10 11 0	15 –	20 -
Severity	Duration	Extent		Probability	Frequency	Likelih	nood	4.9	5 - 9.9	10 - 14.9	19.9	25
Rating: M	edium		Site Layout Alte	ernative 1				ee of Mi	itigation: Fι	ıll		
3	4	1	2.6	4	4	4		10.4				

Degradation of the access road

									,	Significance)	
								Low	Low- Medium	Medium	Medium- High	High
Severity	Duration	Extent	Consequence	Probability	Frequency	Likelil	nood	1 - 4.9	5 - 9.9	10 - 14.9	15 – 19.9	20 - 25
Rating: N	ledium		Site Layout Alte		Degr	ee of M	itigation: Fı	ıll				
3	4	2	3	4	5	4.5		13.5				

CUMULATIVE IMPACTS:

Long-term habitat modification.

									;	Significance)	
								Low	Low- Medium	Medium	Medium- High	High
			Consequence			1		1 -	Wicalam		15 –	20 -
Severity	Duration	Extent	Compaquemen	Probability	Frequency	Likelil	nood	4.9	5 - 9.9	10 - 14.9	19.9	25
Rating: M	edium		Site Layout Alte	ernative 1			Degr	ee of M	itigation: Pa	artial		
2	2	1	1.6	4	3	3.5		5.6				

Increased risk of invasive species.

									;	Significance)	
								Low	Low- Medium	Medium	Medium- High	High
Severity	Duration	Extent	Consequence	Probability	Frequency	Likelil	nood	1 - 4.9	5 - 9.9	10 - 14.9	15 – 19.9	20 - 25
Rating: M	edium		Site Layout Alte	ernative 1	, , , , , ,			ee of Mi	itigation: Pa	artial		
3	3	1	2.3	4	4	4		9.2				

Impact on existing infrastructure as a direct result of the mining operation

										Significance)	
									Low-		Medium-	
								Low	Medium	Medium	High	High
			Consequence					1 -		10 - 14.9	15 –	20 -
Severity	Duration	Extent		Probability	Frequency	Likelih	nood	4.9	5 - 9.9	10 - 14.9	19.9	25
Rating: M	edium		Site Layout Alternative 1				Degr	ee of Mi	itigation: No	one		
3	4	1	2.6	4	4	4		10.4				

SLOPING AND LANDSCAPING DURING REHABILITATION:

Safety risk posed by un-sloped areas

									;	Significance)	
									Low-		Medium-	
								Low	Medium	Medium	High	High
			Consequence					1 -		10 - 14.9	15 –	20 -
Severity	Duration	Extent		Probability	Frequency	Likelih	nood	4.9	5 - 9.9	10 - 14.9	19.9	25
Rating: M	edium		Site Layout Alte	Site Layout Alternative 1				ee of Mi	itigation: Fu	ıll		
3	5	1	3	4	5	4.5		13.5				

Erosion of returned topsoil after rehabilitation

										Significance)	
									Low-		Medium-	
								Low	Medium	Medium	High	High
			Consequence					1 -		10 - 14.9	15 –	20 -
Severity	Duration	Extent		Probability	Frequency	Likelih	nood	4.9	5 - 9.9	10 - 14.9	19.9	25
Rating: M	edium		Site Layout Alternative 1				Degr	ee of Mi	itigation: Fι	ıll		
1	1	1	1	1	1	1	•	1				

Infestation of the reinstated areas by weeds and invader plant species

									,	Significance)	
								Low	Low- Medium	Medium	Medium- High	High
			Consequence					1	Wediam	Wicdiairi	15 –	20 -
Severity	Duration	Extent	Consequence	Probability	Frequency	Likelil	nood	4.9	5 - 9.9	10 - 14.9	19.9	25
Rating: M	edium		Site Layout Alte	Site Layout Alternative 1				ee of Mi	itigation: Fι	ıll		
3	4	1	2.6	4	4	4		10.4				

Potential impact associated with litter/waste left at the mining area

								;	Significance)		
								Low	Low- Medium	Medium	Medium- High	High
Severity	Duration	Extent	Consequence	Probability	Frequency	Likelil	nood	1 - 4.9	5 - 9.9	10 - 14.9	15 – 19.9	20 - 25
Rating: Medium Site Layout Al				ernative 1		Degree of Mitigation: Full						
3	4	1	2.6	4	4	4		10.4				

Return of the mining area to landscape feature upon closure (Positive Impact)

				Significance								
								Low	Low- Medium	Medium	Medium- High	High
Severity	Duration	Extent	Consequence	Probability	Frequency	Likelil	nood	1 - 4.9	5 - 9.9	10 - 14.9	15 – 19.9	20 - 25
Rating: Medium Site Layout Alternative 1					Degr	Degree of Mitigation: N/A						
3	5	1	3	5	5	5		15				

vi) Methodology used in determining and ranking the nature, significance, consequences, extent, duration and probability of potential environmental impacts and risks;

(Describe how the significance, probability, and duration of the aforesaid identified impacts that were identified through the consultation process was determined in order to decide the extent to which the initial site layout needs revision.)

Methodology for the assessment of the potential environmental, social and cultural impacts

DEFINITIONS AND CONCEPTS:

Environmental significance:

The concept of significance is at the core of impact identification, evaluation and decision-making. The concept remains largely undefined and there is no international consensus on a single definition. The following common elements are recognised from the various interpretations:

Environmental significance is a value judgement.

- The degree of environmental significance depends on the nature of the impact
- The importance is rated in terms of both biophysical and socio-economic values
- Determining significance involves the amount of change to the environment perceived to be acceptable to affected communities.

Significance can be differentiated into impact magnitude and impact significance. Impact magnitude is the measurable change (i.e. intensity, duration and likelihood). Impact significance is the value placed on the change by different affected parties (i.e. level of acceptability) (DEAT (2002) Impact Significance, Integrated Environmental Management, Information Series 5).

The concept of risk has two dimensions, namely the consequence of an event or set of circumstances, and the likelihood of particular consequences being realised (Environment Australia (1999) Environmental Risk Management).

Impact

The positive or negative effects on human well-being and / or the environment.

Consequence

The intermediate or final outcome of an event or situation OR it is the result, on the environment, of an event.

Likelihood

A qualitative term covering both probability and frequency.

Frequency

The number of occurrences of a defined event in a given time or rate.

Probability

The likelihood of a specific outcome measured by the ratio of a specific outcome to the total number of possible outcomes.

Environment

Surroundings in which an organisation operates, including air, water, land, natural resources, flora, fauna, humans and their interrelation (ISO 14004, 1996).

Methodology that will be used

The environmental significance assessment methodology is based on the following determination:

Environmental Significance = Overall Consequence X Overall Likelihood

Determination of Overall Consequence

Consequence analysis is a mixture of quantitative and qualitative information, and the outcome can be positive or negative. Several factors can be used to determine consequence. For the purpose of determining the environmental significance in terms of consequence, the following factors were chosen: **Severity/Intensity, Duration and Extent/Spatial Scale**. Each factor is assigned a rating of 1 to 5, as described in the tables below.

Determination of Severity / Intensity

Severity relates to the nature of the event, aspect or impact to the environment and describes how severe the aspects impact on the biophysical and socio-economic environment.

The table below will be used to obtain an overall rating for severity, taking into consideration the various criteria.

Table 12: Table to be used to obtain an overall rating of severity, taking into consideration the various criteria.

Type of criteria	Rating									
	1	2	3	4	5					
Quantitative	0-20%	21-40%	41-60%	61-80%	81-100%					
Qualitative	Insignificant / non-	Small /	Significant/	Great/ Very	Disastrous					
	harmful	Potentially	Harmful	harmful	Extremely harmful					
		harmful								
Social/ Community	Acceptable /	Slightly tolerable	Intolerable/	Unacceptable /	Totally					
response	I&AP satisfied	1	Sporadic	Widespread	unacceptable /					
		Possible	complaints	complaints	Possible legal					
		objections			action					
Irreversibility	Very low cost to	Low cost to	Substantial cost	High cost to	Prohibitive cost to					
	mitigate/	mitigate	to mitigate/	mitigate	mitigate/					
	High potential to		Potential to		Little or no					
	mitigate impacts to		mitigate impacts/		mechanism to					
	level of		Potential to		mitigate impact					
	insignificance/		reverse impact		Irreversible					
	Easily reversible									
Biophysical	Insignificant change	Moderate change	Significant	Very significant	Disastrous					
(Air quality, water	/ deterioration or	/ deterioration or	change /	change /	change /					
quantity and quality,	disturbance	disturbance	deterioration or	deterioration or	deterioration or					
waste production,			disturbance	disturbance	disturbance					
fauna and flora)										

Determination of Duration

Duration refers to the amount of time that the environment will be affected by the event, risk or impact, if no intervention e.g. remedial action takes place.

Table 13: Criteria for the rating of duration.

Rating	Description
1	Up to ONE MONTH
2	ONE MONTH to THREE MONTHS (QUARTER)
3	THREE MONTHS to ONE YEAR
4	ONE to TEN YEARS
5	Beyond TEN YEARS

Determination of Extent/Spatial Scale

Extent or spatial scale is the area affected by the event, aspect or impact.

Table 14: Criteria for the rating of extent / spatial scale.

Rating	Description
1	Immediate, fully contained area
2	Surrounding area
3	Within Business Unit area of responsibility
4	Within the farm/neighbouring farm area
5	Regional, National, International

Determination of Overall Consequence

Overall consequence is determined by adding the factors determined above and summarized below, and then dividing the sum by 3.

Table 15: Example of calculating overall consequence.

Consequence	Rating
Severity	Example 4
Duration	Example 2
Extent	Example 4
SUBTOTAL	10
TOTAL CONSEQUENCE:	3.3
(Subtotal divided by 3)	3.3

Determination of Likelihood:

The determination of likelihood is a combination of Frequency and Probability. Each factor is assigned a rating of 1 to 5, as described below and in tables 6 and 7.

Determination of Frequency

Frequency refers to how often the specific activity, related to the event, aspect or impact, is undertaken.

Table 16: Criteria for the rating of frequency.

Rating	Description
1	Once a year or once/more during operation
2	Once/more in 6 Months
3	Once/more a Month
4	Once/more a Week
5	Daily

Determination of Probability

Probability refers to how often the activity or aspect has an impact on the environment.

Table 17: Criteria for the rating of probability.

Rating	Description
1	Almost never / almost impossible
2	Very seldom / highly unlikely
3	Infrequent / unlikely / seldom
4	Often / regularly / likely / possible
5	Daily / highly likely / definitely

Overall Likelihood

Overall likelihood is calculated by adding the factors determined above and summarised below, and then dividing the sum by 2.

Table 18: Example of calculating overall likelihood.

Consequence	Rating
Frequency	Example 4
Probability	Example 2
SUBTOTAL	6
TOTAL LIKELIHOOD (Subtotal divided by 2)	3

Determination of Overall Environmental Significance:

The multiplication of overall consequence with overall likelihood will provide the environmental significance, which is a number that will then fall into a range of **LOW**, **LOW-MEDIUM**, **MEDIUM**, **MEDIUM-HIGH** or **HIGH**, as shown in the table below.

Table 19: Determination of overall environmental significance.

Significance or Risk	Low	Low- Medium	Medium	Medium-High	High
Overall Consequence X Overall Likelihood	1 – 4.9	5 – 9.9	10 – 14.9	15 – 19.9	20 – 25

Qualitative description or magnitude of Environmental Significance

This description is qualitative and is an indication of the nature or magnitude of the Environmental Significance. It also guides the prioritisations and decision-making process associated with this event, aspect or impact.

Table 20: Description of environmental significance and related action required.

Significance	Low	Low-Medium	Medium	Medium-High	High
Impact Magnitude	Impact is of very low order and therefore likely to have very little real effect. Acceptable.	Impact is of low order and therefore likely to have little real effect. Acceptable.	Impact is real, and potentially substantial in relation to other impacts. Can pose a risk to company	Impact is real and substantial in relation to other impacts. Pose a risk to the company. Unacceptable	Impact is of the highest order possible. Unacceptable. Fatal flaw.
Action Required	Maintain current management measures. Where possible improve.	Maintain current management measures. Implement monitoring and evaluate to determine potential increase in risk. Where possible improve	Implement monitoring. Investigate mitigation measures and improve management measures to reduce risk, where possible.	Improve management measures to reduce risk.	Implement significant mitigation measures or implement alternatives.

Based on the above, the significance rating scale has been determined as follows:

High

Of the highest order possible within the bounds of impacts which could occur. In the case of negative impacts, there would be no possible mitigation and / or remedial activity to offset the impact at the spatial or time scale for which it was predicted. In the case of positive impacts, there is no real alternative to achieving the benefit.

Medium-High

Impacts of a substantial order. In the case of negative impacts, mitigation and / or remedial activity would be feasible but difficult, expensive, time-consuming or some combination of these. In the case of positive impacts, other means of achieving this benefit would be feasible, but these would be more difficult, expensive, time-consuming or some combination of these.

Medium

Impact would be real but not substantial within the bounds of those, which could occur. In the case of negative impacts, mitigation and / or remedial activity would be both feasible and fairly easily possible, in case of positive impacts; other means of achieving these benefits would be about equal in time, cost and effort.

Low-Medium

Impact would be of a low order and with little real effect. In the case of negative impacts, mitigation and / or remedial activity would be either easily achieved of little would be required, or both. In case of positive impacts alternative means for achieving this benefit would likely be easier, cheaper, more effective, less time-consuming, or some combination of these.

Low

Impact would be negligible. In the case of negative impacts, almost no mitigation and or remedial activity would be needed, and any minor steps, which might be needed, would be easy, cheap and simple. In the case of

positive impacts, alternative means would almost all likely be better, in one

or a number of ways, than this means of achieving the benefit.

Insignificant There would be a no impact at all – not even a very low impact on the system

or any of its parts.

vii) The positive and negative impacts that the proposed activity (in terms of the initial site layout) and alternatives will have on the environment and the community that may be affected.

(Provide a discussion in terms of advantages and disadvantages of the initial site layout compared to alternative layout options to accommodate concerns raised by affected parties)

The proposal for mining on Site Alternative 1 (S1) on Portion 2 of the farm Bonne Esperance 83 was chosen with both environmental sustainability and practicality in mind. The assessment also considered another possible site layout, Site Alternative 2 (S2), but found it less suitable due to environmental and resource limitations. Below is a breakdown of the positive and negative impacts on the environment and community of the proposed activity on S1 and the alternative site layout, S2.

Positive Impacts of Site Alternative 1 (S1)

Environmental Considerations:

Minimal Disruption to Ecosystems:

S1 is situated on inactive farmland that has already been altered for agricultural use, primarily wheat farming and cattle grazing. This minimizes disruption to natural ecosystems, avoiding sensitive renosterveld vegetation that is found in other parts of the farm.

Resource Availability:

The area has concentrated deposits of silty sand and quartzitic sandstone pebbles, reducing the need for large-scale land disturbance to extract the necessary materials.

Community and Agricultural Impact:

Preservation of High-Agricultural Potential Land: Since S1 is already used for low-impact farming, its use for mining would not significantly affect agricultural production compared to other sites on the farm that have a higher potential for crop growth.

Economic Benefit: The project can generate local job opportunities, supporting the community's economic growth and benefiting residents who may be employed in mining-related activities.

Negative Impacts of Site Alternative 1 (S1)

Environmental Concerns:

Soil and Land Disturbance: Although S1 is on inactive farmland, mining will still disturb the soil, potentially impacting the local land structure and drainage patterns.

Dust and Noise Pollution: The mining activities will increase dust and noise, which may affect nearby farms and residents if not properly controlled.

Community Impact:

Possible Reduction in Agricultural Productivity: While S1 is currently inactive farmland, any disruption to the soil quality might affect future farming if the site is returned to agriculture after mining operations cease.

Increased Traffic and Safety Concerns: The transportation of materials will increase traffic on local roads, possibly leading to safety issues for residents and affecting the community's daily activities.

Comparison with Site Alternative 2 (S2)

Advantages of S1 over S2

Environmental Impact:

Reduced Ecological Disruption: Unlike S1, S2 supports sensitive renosterveld vegetation, which would suffer from mining activities. This vegetation type is critical to biodiversity in the region, making S1 a more environmentally responsible choice.

Resource Quality and Quantity: S2 lacks the high-quality silty sand and sandstone found in S1, which would require more land disturbance to meet the project's resource needs. S1's concentrated deposits mean fewer areas need to be mined to extract sufficient materials.

- Community and Economic Factors:
- Lower Agricultural Impact: S2 has higher potential for agriculture compared to S1. Choosing S1 allows for a balanced use of the land, where less-productive farmland can serve as the mining site, leaving more fertile areas for farming.

Disadvantages of S1 Compared to S2

■ Site-Specific Constraints:

Limited Expansion Potential: Since S1 is smaller than other possible sites, it might limit the project's scale if more resources are needed in the future, whereas S2 offers more space.

Conclusion

Site Alternative 1 (S1) was selected as the preferred option for the proposed mining operation because it provides the best balance between accessing needed resources and minimizing environmental and community disruption. The environmental assessment concluded that, with appropriate mitigation and monitoring measures, the impacts on the environment and the community would be manageable. This careful consideration makes S1 a sustainable and viable option while respecting the concerns of affected parties.

PROJECT ASSOCIATED POSITIVE IMPACTS:

- Possible work opportunities to local residents;
- Return of the mining area to its previous state upon closure of the project; and
- Diversification of the land use of the property.

POTENTIAL NEGATIVE IMPACTS:

Site establishment & infrastructure development

- Alteration of the agricultural sense of place;
- Loss of agricultural land for duration of mining;
- Visual intrusion as a result of site establishment;
- Potential impact on fauna within the footprint area;
- Potential impact on vegetation and listed and/or protected plant species
- Dust nuisance due to site establishment
- Potential impact on archaeological artefacts;

Construction of Site Access Road

- Visual intrusion caused by construction of site access road
- Loss of stockpiled topsoil during construction of access road;
- Dust nuisance as a result of the construction of access road;
- Noise nuisance generated by earthmoving machinery;
- Potential erosion of denuded areas:
- Potential contamination of footprint area and surface runoff as a result of hydrocarbon spillages;

Stripping and stockpiling of topsoil and/or overburden:

- Visual intrusion caused by mining activities;
- Loss of stockpiled topsoil during mining and stockpiling;
- Dust nuisance as a result of the disturbance of soil;
- Noise nuisance generated by earthmoving machinery;
- Potential impact on local fauna due to disturbance and loss of available habitat;
- Potential erosion of denuded areas;
- Loss of stockpiled material due to ineffective storm water control;
- Potential contamination of footprint area and surface runoff as a result of hydrocarbon spillages;

Excavation, loading and hauling to the processing plant:

- Visual intrusion as a result of excavation and from loading and vehicles transporting the material
- Dust nuisance due to excavation and from loading and vehicles transporting the material;
- Noise nuisance as a result of the mining activities;

- Unsafe working environment for employees;
- Soil contamination from hydrocarbon spills and/or littering;
- Potential impact on areas of palaeontological concern;
- Facilitation of erosion due to mining activities;

Processing, stockpiling and transporting of material:

- Dust nuisance generated at the processing plant;
- Noise nuisance stemming from operation of the processing plant;
- Visual intrusion because of operation of the processing plant
- Potential contamination of environment due to improper waste management;
- Overloading of trucks impacting road infrastructure;
- Degradation of the access road;

Cumulative impacts:

- Long-term habitat modification.
- Increased risk of invasive species.
- Impact on existing infrastructure as a direct result of the mining operation;

Sloping and landscaping during rehabilitation:

- Safety risk posed by un-sloped areas;
- Erosion of returned topsoil after rehabilitation;
- Infestation of the reinstated areas by weeds and invader plant species;
- Potential impact associated with litter/waste left at the mining area.

viii)The possible mitigation measures that could be applied and the level of risk

(With regard to the issues and concerns raised by affected parties provide a list of the issues raised and an assessment/discussion of the mitigation or site layout alternatives available to accommodate or address their concerns, together with an assessment of the impacts or risks associated with the mitigation or alternatives considered)

The following mitigation measures are proposed to address/minimize the impact of the proposed activity on the surrounding environment:

TOPOGRAPHY

Rehabilitating/Landscaping of Mining Area:

Rehabilitation of the proposed mining site will prioritize stabilizing and preparing disturbed areas for potential agricultural use or natural regrowth, considering the minimal topsoil available. Key elements of this plan are as follows:

Rehabilitation Process:

The operation will proceed in staged sections of approximately 1–1.5 hectares, with each section undergoing rehabilitation immediately after completion of mining activities in that

area. Earthmoving equipment will handle in-situ material during operations, ensuring that disturbed areas are minimized. Given the rocky, low-topsoil nature of the site, topsoil recovery will be limited to stripping whatever minimal soil can be recovered from the rocky terrain. This soil will be stockpiled temporarily for later redistribution.

Topsoil Redistribution:

Although the site lacks substantial topsoil, any minimal amount of soil material recovered will be returned to its original depth after profiling the excavated areas with acceptable contours and erosion control measures. This redistribution will help stabilize the soil, reduce erosion, and foster natural regrowth or future agricultural use.

Erosion Control and Profiling:

Excavated areas will be contoured and graded to prevent erosion and promote natural water flow. These erosion control measures will also help prevent sediment runoff into nearby areas and support the overall stability of the rehabilitated sections.

Waste Management:

No waste material will be allowed to be deposited within the excavated areas. This will help maintain the integrity of the rehabilitated landscape and prevent any contamination that could hinder vegetation growth or future agricultural use.

Future Land Use Preparation:

This rehabilitation approach is tailored to prepare the land for either future agricultural use or natural regrowth, aligning with the site's existing land use and minimal soil resources. By focusing on stabilization and basic soil restoration, the site will be left in a condition that allows for flexible land use options post-rehabilitation.

- This staged approach will ensure that each section is rehabilitated to acceptable standards before moving on to the next, facilitating a controlled, orderly rehabilitation process with ongoing oversight and soil management as required.
- On completion of operations, all structures or objects shall be dealt with in accordance with section 44 of the Mineral and Petroleum Resources Development Act, 2002 (Act 28 of 2002).
- On completion of mining operations, the surface of all plant-, stockpiling-, and/or office areas, if compacted due to hauling and dumping operations, shall be scarified to a depth of at least 200mm and graded to an even surface condition.

VISUAL CHARACTERISTICS

Visual Mitigation:

- The site must have a neat appearance and be always kept in good condition.
- Mining equipment must be stored neatly in dedicated areas when not in use.
- The permit holder must limit vegetation removal, and stripping of new areas may only be done immediately prior to the mining/use of a specific area.
- The excavation must be contained within the approved footprint of the permitted area.
- Upon closure the site must be rehabilitated to ensure that the visual impact on the aesthetic value of the area is reduced to the minimum.

AIR AND NOISE QUALITY

Fugitive Dust Emission Mitigation Measures:

- The liberation of dust into the surrounding environment must be effectively controlled by the use of, inter alia, straw, water spraying and/or environmentally friendly dust-allaying agents that contains no PCB's (e.g. DAS products).
- The site manager must ensure continuous assessment of all dust suppression equipment to confirm its effectiveness in addressing dust suppression.
- Speed on the haul roads must be limited to 20 km/h and 40 km/h on the access road to prevent the generation of excess dust.
- Areas devoid of vegetation, which could act as a dust source, must be minimized and vegetation removal may only be done immediately prior to mining.
- The crusher plant must have operational water sprayers to alleviate dust generation from the conveyor belts.
- Fines, blowing from the drop end of the crusher plant, can be minimized by attaching strips of used conveyor belts to the conveyor's end.
- Compacted dust must weekly be removed from the crusher plant to eliminate the dust source.
- Loads must be flattened to prevent spillage during transportation on public roads.
- Weather conditions must be taken into consideration upon commencement of daily operations. Limiting operations during very windy periods would reduce airborne dust and resulting impacts.
- All dust generating activities shall comply with the National Dust Control Regulations, GN No R827 promulgated in terms of NEM: AQA (Act 39 of 2004) and ASTM D1739 (SANS 1137:2012).
- Best practice measures shall be implemented during the stripping of topsoil, excavation, and transporting of material from site to minimize potential dust impacts.

Noise Handling:

- The permit holder must ensure that employees and staff conduct themselves in an acceptable manner while on site.
- No loud music may be permitted at the mining area.
- All mining vehicles must be equipped with silencers and maintained in a road worthy condition in terms of the National Road Traffic Act, 1996 (Act No 93 of 1996).
- A qualified occupational hygienist must be contracted to quarterly monitor and report on the personal noise exposure of the employees working at the mine. The monitoring must be done in accordance with the SANS 10083:2004 (Edition 5) sampling method as well as NEM: AQA, 2004, SANS 10103:2008.
- Site management must strive to minimise the noise caused by generators. All generators must be maintained and equipped with sound mufflers. If at all possible, the generators must be placed as far away from the nearby land users as practicable. Also, to reduce vibration noise, all generators must be set up on a level surface or footing.
- The generation of noise on-site must comply with the Western Cape Noise Control Regulations gazetted in Provincial Notice 200/2013.
- Best practice measures shall be implemented to minimize potential noise impacts.

GEOLOGY AND SOIL

Topsoil Management:

The proposed mining site lacks significant topsoil, as it is characterized by a rocky terrain previously under cultivation for wheat. Due to the minimal natural topsoil layer, any rehabilitation efforts will not involve extensive topsoil replacement. Instead, rehabilitation will focus on redistributing whatever minimal soil material can be stripped during mining operations. This approach ensures that the disturbed areas are stabilized and prepared for future agricultural use or natural vegetation, while adhering to the limited soil resources available on-site. Therefore, any available topsoil should be managed as follows if practically possible.

- The upper 300 mm of the soil must be stripped and stockpiled before mining.
- Topsoil is a valuable and essential resource for rehabilitation, and it must therefore be managed carefully to conserve and maintain it throughout the stockpiling and rehabilitation processes.
- Topsoil must be stripped and stockpiled separately during site preparation and replaced over disturbed areas on completion.
- Topsoil stripping, stockpiling, and re-spreading must be done in a systematic way. The mining plan must be such that topsoil is stockpiled for the minimum possible time.

- The topsoil must be placed on a levelled area, within the mining footprint. No topsoil may be stockpiled in undisturbed and inactive areas.
- Topsoil heaps may not exceed 1.5 m in order to preserve micro-organisms within the topsoil, which can be lost due to compaction and lack of oxygen.
- The temporary topsoil stockpiles must be kept free of invasive plant species.
- Topsoil heaps to be stored longer than a period of 6 months needs to be vegetated with an indigenous grass seed mix if vegetation does not naturally germinate within the first growth season.
- Storm- and runoff water must be diverted around the stockpile area to prevent erosion.
- The stockpiled topsoil must be evenly spread, to a depth of 300 mm, over the rehabilitated area upon closure of the site.
- The permit holder must strive to re-instate topsoil at a time of year when vegetation cover can be established as quickly as possible afterwards, so that erosion of returned topsoil by both rain and wind, before vegetation is established, is minimized. The best time of year is at the end of the rainy season, when there is moisture in the soil for vegetation establishment and the risk of heavy rainfall events is minimal.
- Run-off water must be controlled via temporary berms, where necessary, on the slopes to ensure that accumulation of run-off does not cause down-slope erosion.
- The rehabilitated area must be monitored for erosion, and appropriately stabilized if any erosion occurs for at least 12 months after reinstatement.

HYDROLOGY

Erosion Control and Storm Water Management:

- Clearing of vegetation must be limited to the proposed mining footprint and associated infrastructure. No clearing outside of the minimum required footprint to take place.
- Stockpiles must be protected from erosion, stored on flat areas where possible, and be surrounded by appropriate berms.
- During mining, the outflow of run-off water from the mining excavation must be controlled to prevent down-slope erosion. This must be done by way of the construction of temporary banks and ditches that will direct run-off water (if needed). These must be in place at any points where overflow out of the excavation might occur.
- Roads and other disturbed areas within the project area must be regularly monitored for erosion and problem areas must receive follow-up monitoring to assess the success of the remediation.
- Any erosion problems within the mining area as a result of the mining activities observed must be rectified immediately (within 48 hours) and monitored thereafter to ensure that it does not re-occur.

- Silt/sediment traps/barriers must be used where there is a danger of topsoil or material stockpiles eroding and entering downstream drainage lines and other sensitive areas. These sediment/silt barriers must regularly be maintained and cleared so as to ensure effective drainage of the areas.
- Mining must be conducted only in accordance with the Best Practice Guideline for small scale mining that relates to storm water management, erosion and sediment control and waste management, developed by the Department of Water and Sanitation (DWS), and any other conditions which that Department may impose:
 - Clean water (e.g. rainwater) must be kept clean and be routed to a natural watercourse by a system separate from the dirty water system. You must prevent clean water from running or spilling into dirty water systems.
 - Dirty water must be collected and contained in a system separate from the clean water system.
 - Dirty water must be prevented from spilling or seeping into clean water systems.
 - A storm water management plan must apply for the entire life cycle of the mining activity and over different hydrological cycles (rainfall patterns).
 - The statutory requirements of various regulatory agencies and the interests of stakeholders must be considered and incorporated into a storm water management plan.
- Polluting activities including storage of mining fleet, equipment wash area facilities and vehicle maintenance yards must be restricted to the workshop areas and must be undertaken on impermeable hard standing surfaces, which are formally drained to a dirty water drainage system at the site.
- All fuels and chemicals stored or used on site must be contained within fit for purpose containers and stored within designated storage areas. To prevent pollution of the surrounding environment during an accidental spillage, the designated storage areas must be situated on an impermeable surface and must feature a perimeter bund and a drainage sump. The volume of the bund and sump must be sized to contain at least 110% of the total volume of the fuel and chemicals being stored within the designated storage area. The storage areas must feature a roof to prevent inflow of rainwater, which would require the sump to be emptied more frequently.

TERRESTRIAL BIODIVERSITY, CONSERVATION AREAS AND GROUNDCOVER

Management of Vegetation Removal:

The mining boundaries must be clearly demarcated, and all operations must be contained to the approved mining area. The area outside the mining boundaries must be declared a no-go area, and all staff must be educated accordingly.

- ▶ Blanket clearing of vegetation must be limited to the proposed footprint and associated infrastructure. No clearing outside of the minimum required footprint to take place.
- Clearing of vegetation should be minimized and avoided where possible.
- The appointed ECO must provide supervision and oversight of vegetation clearing activities and other activities which may cause damage to the environment, especially during the site establishment phase, when the majority of vegetation clearing is taking place.
- All vehicles must remain on demarcated roads and no unnecessary driving in the veld outside these areas may be allowed.
- No plant species, whether native or exotic, should be brought into, ore removed from, the project area, to prevent the spread of exotic or invasive species or the illegal collection of plants.
- No plants may be translocated or otherwise uprooted or disturbed for rehabilitation or other purposes without express permission from the ECO and without the relevant permits.
- No fires must be allowed on-site.

Management of Invasive Plant Species:

- An invasive plant species management plan (Appendix I) must be implemented at the site to ensure the management and control of all species regarded as Category 1a and 1b invasive species in terms of NEM:BA (National Environmental Management: Biodiversity Act 10 of 2004 and regulations applicable thereto). Weed/alien clearing must be done on an ongoing basis throughout the life of the mining activities.
- No planting or importing of any alien species to the site for landscaping, rehabilitation or any other purpose may be allowed.
- All stockpiles (topsoil & overburden if any) must be kept free of invasive plant species.
- Management must take responsibility to control declared invader or exotic species on the rehabilitated areas. The following control methods can be used:
 - The plants can be uprooted, felled, or cut off and can be destroyed completely.
 - The plants can be treated chemically by a registered pest control officer (PCO) using an herbicide recommended for use by the PCO in accordance with the directions for the use of such an herbicide.

FAUNA

Protection of Fauna:

Site access should be controlled, and no unauthorised persons should be allowed onto the site.

- Any fauna directly threatened by the associated activities should be removed to a safe location by a site manager.
- The collection/trapping, hunting, or poisoning of any animals at the site is strictly forbidden. Signs must be put up to enforce this. Personnel should not be allowed to wander off demarcated areas.
- Fires must not be allowed on site.
- All hazardous materials should be stored in the appropriate manner to prevent contamination of the site. Any accidental chemical, fuel, and oil spills that occur at the site should be cleaned up in the appropriate manner as related to the nature of the spill.
- All construction and maintenance motor vehicle operators should undergo an environmental induction that includes instruction on the need to comply with speed limits, to respect all forms of wildlife. All vehicles should adhere to a low-speed limit (40 km/h) to avoid collisions with susceptible species.
- Construction vehicles must be limited to a minimal footprint on site (no movement outside of the earmarked footprint).
- All personnel must undergo environmental induction regarding fauna management and in particular awareness about not harming or collecting species such as snakes, tortoises and owls which are often persecuted out of superstition. Workers must be instructed to report any animals that may be trapped in the working area.
- Schedule activities and operations during least sensitive periods, to avoid migration, nesting, and breeding seasons.
- Ensure that cables and connections are insulated successfully to reduce electrocution risk.
- Use environmentally friendly chemical products.
- No litter, food or other foreign material may be thrown or left around the site.

CULTURAL AND HERITAGE ENVIRONMENT

Archaeological, Heritage and Palaeontological Aspects:

- If any significant archaeological remains are located during this survey which cannot be avoided by, or excluded from the site, they will require mitigation prior to any mining activities on the site. A Workplan application will need to be made to HWC to conduct this work.
- Should any human remains be encountered at any stage during the works associated with the project, work must in the vicinity must cease immediately, the remains must be left in situ but made secure and the project archaeologist and HWC must be notified immediately to decide about how to deal with the remains.

- All mining must be confined to the development footprint area.
- If during the pre-construction phase, construction, operations or closure phases of this project, any person employed by the developer, one of its subsidiaries, contractors and subcontractors, or service provider, finds any artefact of cultural significance or heritage site, this person must cease work at the site of the find and report this find to their immediate supervisor, and through their supervisor to the senior on-site manager.
- It is the responsibility of the senior on-site Manager to make an initial assessment of the extent of the find and confirm the extent of the work stoppage in that area.
- The senior on-site Manager must inform the ECO of the chance find and its immediate impact on operations. The ECO must then contact a professional archaeologist for an assessment of the finds who must notify the HWC.
- Work may only continue once the go-ahead was issued by SAHRA.

LAND USE

Loss of agricultural land for duration of mining:

According to the landowner, the agricultural potential of the study area (S1) is of low significance and therefore he supports the proposed mining operation. The proposed mining area will revert back to its previous state upon closure. The mining area in its original state was deemed with low agricultural potential.

Management of the Access Road:

- Storm water must be diverted around the access road to prevent erosion.
- Vehicular movement must be restricted to the existing access road and crisscrossing of tracks through undisturbed and inactive areas must be prohibited.
- Rutting and erosion of the access road caused as a direct result of the mining activities must be repaired by the permit holder.
- Overloading of the trucks must be prevented, and proof of load weights must be filed and be available for auditing by relevant officials.
- The speed of all mining equipment/vehicles must be restricted to 40 km/h on the access roads.

GENERAL

Waste Management:

- Regular vehicle maintenance, repairs and services may only take place at a workshop and service area. If emergency repairs are needed on equipment not able to move to the workshop, drip trays must be present. All waste products must be disposed of in a closed container/bin to be removed from the emergency service area (same day) to the workshop to ensure proper disposal. This waste must be treated as hazardous waste and must be disposed of at a registered hazardous waste handling facility, alternatively collected by a registered hazardous waste handling contractor. The safe disposal certificates must be filed for auditing purposes.
- If a diesel bowser is used on site, it must always be equipped with a drip tray. Drip trays must be used during each refuelling event. The nozzle of the bowser needs to rest in a sleeve to prevent dripping after refuelling.
- Site management must ensure drip trays are cleaned after each use. No dirty drip trays may be used on site. The dirty rags used to clean the drip trays must be disposed as hazardous waste into a designated bin at the workshop, where it is incorporated into the hazardous waste removal system.
- Any effluents containing oil, grease or other industrial substances must be collected in a suitable receptacle and removed from the site, either for resale or for appropriate

- disposal at a recognized facility. Proof of safe disposal must be filed for auditing purposes.
- An oil spill kit must be obtained, and the employees must be trained in the emergency procedures to follow when a spill occurs as well as the application of the spill kit.
- Spills must be cleaned up immediately, within two hours of occurrence, to the satisfaction of the Regional Manager (DMRE) by removing the spillage together with the polluted soil and containing it in a designated hazardous waste bin until it is disposed of at a recognised facility. Proof must be filed.
- Suitable covered receptacles must be always available and conveniently placed for the disposal of general waste.
- Non-biodegradable refuse such as glass bottles, plastic bags, metal scrap, etc., must be stored in a container with a closable lid at a collecting point to be collected at least once a month and disposed of at a recognized landfill site. Specific precautions must be taken to prevent refuse from being dumped on or in the vicinity of the mine area. Proof of disposal must be available for auditing purposes.
- Separate bins for paper, plastics, metals and glass at the source (office, workshop, and processing areas) for recycling purposes should be provided.
- Biodegradable refuse must be handled as indicated above.
- Re-use or recycling of waste products must be encouraged on site.
- segregation will facilitate recycling and reduce the volume of waste being landfilled.
- No waste may be buried or burned on the site.
- Ablution facilities must be provided in the form of a chemical toilet/s. The chemical toilets must be anchored (to prevent blowing/falling over) and shall be serviced at least once a week for the duration of the mining activities by a registered liquid waste handling contractor. The safe disposal certificates must be filed for auditing purposes.
- The use of any temporary, chemical toilet facilities must not cause any pollution to water sources or pose a health hazard. In addition, no form of secondary pollution should arise from the disposal of refuse or sewage from the temporary, chemical toilets. Any pollution problems arising from the above are to be addressed immediately by the permit holder.
- When small volumes of wastewater are generated during the life of the mine the following is applicable:
 - Water containing waste must not be discharged into the natural environment.
 - Measures to contain the wastewater and safely dispose thereof must be implemented.
- It is important that any significant spillage of chemicals, fuels etc. during the lifespan of the mining activities is reported to the Department of Water and Sanitation and other relevant authorities.
- Site management must implement the use of waste registers to keep record of the waste generated and removed from the mining area.

Storage/Handling of Hazardous Substances/Chemicals:

- Chemical storage areas must be placed on level ground to prevent offsite migration of any spilled product.
- The floor of the storage area must be impermeable to prevent seepage of spilled products into the ground or ground water.
- Access to the chemicals/substances must be controlled and require prior notification of an appropriate staff member.
- A Hazardous Substances Register must be maintained, and Safety Data Sheets (SDS) must be kept current for all chemicals used on site.
- All tanks for fuel/used oil must have additional containment in the form of an impermeable bund wall and foundation, raised above the floor, on plinths. The bund capacity must be sufficient to contain 110% of the tank's maximum capacity. The distance and height of the bund wall relative to that of the tank must also be taken into consideration to ensure that any spillage does not result in hydrocarbons/other substances spouting beyond the confines of the bund.
- The site manager must establish a formal inspection routine to check all equipment in the bund area, as well as the bund area itself for malfunctions or leakages. The bund area must be inspected at least weekly, and any accumulated rainwater removed and handled as contaminated water. All valves and outlets must be checked to ensure that its intact and closed securely.
- The bund base must slope towards an oil sump of sufficient size. Contaminated water may not be allowed to mix with clean water and must be contained until it is collected by a registered hazardous waste handling contractor or disposed of at a registered hazardous waste handling facility.
- Drip trays must be used underneath all stationary equipment or vehicles. Used drip trays must be placed within a bunded area and are not stored on bare soil. The wastewater originating from the cleaning of drip trays must be discarded into the oil sump.

Management of health and safety risks:

- Workers must have access to the correct personal protection equipment (PPE) as required by law.
- Sanitary facilities must be located within 100 m from any point of work.
- All operations must comply with the Mine Health and Safety Act, 1996 (Act No 29 of 1996).

ix) Motivation where no alternative sites were considered.

An alternative layout, Site Alternative 2 (S2), was also explored but found unsuitable. S2 posed increased environmental risks, with higher potential for disturbances and insufficient mineral

quality and quantity to support the project's objectives. While technically feasible, the development of S2 would lead to significant ecological disruption without providing substantial benefits over S1, thus rendering it impractical. Although the position of Site Alternative 2 will still allow the development of borrow pit on the property, it is believed that the impact associated with this site alternative is of higher significance without the need or motivation justifying it.

x) Statement motivating the alternative development location within the overall site. (Provide a statement motivating the final site layout that is proposed)

Site Alternative 1 was identified during the assessment phase of the environmental impact assessment as the preferred and only site alternative. The following matters contributed to the identification of the preferred development footprint:

- 1. **Topography** The area surrounding Gouda predominantly consists of low-lying, gently undulating plains which are utilized extensively for agriculture, especially for grain farming and vineyards. These plains are bordered by steep, rugged mountains that rise dramatically from the valley floor, creating a picturesque contrast and adding to the area's scenic value. The topography is also shaped by the Berg River, which flows northward and provides an essential water source, supporting both agricultural and ecological needs in the region.
- 2. The site lies at an elevation of approximately 100 meters above sea level. This elevation places it within the relatively low-lying Breede River Valley, which is bordered by dramatic mountainous terrain that influences the region's microclimates and landscape. The valley itself is characterized by flat to gently rolling plains, ideal for agriculture, with fertile soils supporting extensive grain farming and vineyards.
- 3. **Visual Characteristics** • The viewshed analysis indicated that the proposed mining operation for silty sand and quartzitic sandstone pebbles will have a low visual impact. Although the mining area will be visible from the public road (R44), approximately 2.5 km away, the temporary nature and small scale of the excavation activities mean that the impact will be minimal. The mining will involve equipment similar to that used in farming operations, further blending into the agricultural landscape. Following successful rehabilitation of the site upon closure of the mine, no lasting visual impact is anticipated.
- 4. **Air and Noise Quality** The proposed activity will contribute the emissions mechanical mining equipment to the receiving environment for the duration of the operational phase. Should the permit holder implement the mitigation measures proposed in this document and the EMPR the impact on the air quality of the surrounding environment is deemed to be of low significance and compatible with the current land use. The potential impact on

the noise ambiance of the receiving environment is expected to be of low significance and representative of the traffic of the surrounding area.

5. Hydrology - The selection of the development site within the broader landscape was influenced by strategic hydrological considerations to minimize environmental impact. The site is positioned at a sufficient distance from major water bodies, such as the Berg Klein River, approximately 1 km away, ensuring that significant, permanent hydrological systems remain largely unaffected by the proposed borrow pit operations. This strategic positioning reduces the likelihood of direct hydrological disruption or contamination to perennial water sources. The choice of location also considers the existing non-perennial stream within 100 meters of the site, which has already been heavily modified by agricultural activities. This existing modification means that further impact from mining operations can be managed with appropriate mitigation measures, reducing potential negative hydrological effects. Additionally, the presence of a degraded, non-prioritised wetland within 500 meters of the site, while significant, poses less risk due to its already compromised state. By situating the borrow pit at this specific location, the project seeks to minimize disturbance to higher-value, ecologically intact hydrological features.

Furthermore, the development within this portion of the site provides an opportunity to implement erosion and runoff control measures tailored to the local hydrology. This strategic approach can limit the sedimentation risks and manage surface water flows, preserving the general hydrological balance of the region. These measures, combined with careful operational planning, support the feasibility of the site from a hydrological standpoint, ensuring that critical water resources are safeguarded while allowing for responsible resource extraction. This was confirmed by the Risk Matrix Assessment conducted (please see Appendix M1). Water required for the implementation of the project will be sourced from authorised sources.

6. Geology and Soil – The geology of the proposed borrow pit site is primarily composed of phyllite shale, schist, and greywacke from the Porterville Formation within the Malmesbury Group. Some areas are covered by alluvium, terrace gravel, and talus deposits on the midslopes. The site's soil classification falls within the Db48 land type, characterized by moderately deep, medium-textured soils with a fairly uniform composition. These soils are generally suited for rainfed crop production but have limitations such as a high stone content, which reduces their water-holding capacity and may impact productivity in drier periods.

According to the Agriculture Assessment Report (Appendix M), the specialist concluded that with effective mitigation measures, including careful soil management, erosion control, and post-mining rehabilitation, the impact on agricultural productivity can be minimized. These steps are essential to restoring the land for agricultural use and preserving its

economic and ecological value within the region. Overall, while the proposed mining activities may temporarily alter the agricultural landscape, proper rehabilitation and management will allow for the sustainable use of the land in the future. Therefore, from an agricultural impact point of view, it is recommended that the development be approved.

7. Mining, Biodiversity and Groundcover – According to the Terrestrial Biodiversity Assessment report (Appendix M2) the site's groundcover primarily consists of fallow agricultural land with no intact patches of the Swartland Alluvium Fynbos or Swartland Shale Renosterveld, two nationally significant vegetation types nearby. Although Swartland Shale Renosterveld is classified as Critically Endangered and Swartland Alluvium Fynbos as Endangered, no remnants of these ecosystems are within the development boundary. Species of Conservation Concern (SCC) and Range-Restricted Species are confirmed on the proposed mining site, though nearby regions may support some species with conservation status due to their broader distribution. The project's desktop assessment and field survey did not detect any SCC within the site itself.

Overall, with phased mining and careful rehabilitation and alien plant management the project's impacts on local vegetation and ecosystem integrity are expected to be minimal and manageable. Implementing the recommended Environmental Management Programme (EMPr) will support the eventual ecological recovery of the site post-mining.

- 8. **Fauna -** No protected or red data species were identified to be resident within the proposed footprint area. Various small mammals and reptiles occur on the property. Larger herbivore species are very scares or absent due to the conflicting land use. The fauna at the site will not be impacted by the proposed mining activity as they will be able to move away or through the site, without being harmed. Workers will be informed and managed to ensure that no fauna at the site is harmed. No poaching or hunting of animals will be allowed. All construction vehicles must adhere to a low-speed limit (<40km/h) to avoid collisions with susceptible species such as snakes and tortoises. Trenches and deep excavations must not be left open for extended periods of time as fauna may fall in and become trapped in them. Trenches which are exposed must contain soil ramps allowing fauna to escape the trench.
- 9. Cultural and Heritage Environment According the historical core of Saron, including the mission station and related structures established in the mid-19th century, is located more than 4 km from the proposed mining area. This distance ensures that the visual and structural integrity of these significant cultural sites will remain unaffected by the mining operations. The site itself does not feature any structures or locations of high historical value, making it a suitable choice for development with minimal risk of heritage disruption. The mountains to the east of the proposed site are an important visual landscape component. However, the proposed mining activity is limited in scale and temporary in

nature, which significantly reduces the risk of long-term visual impact. The choice of this site, therefore, aligns with the objective of preserving the larger visual landscape. Although Early Stone Age artefacts were discovered on-site, the density was notably low compared to adjacent areas. This reduced archaeological significance supports the decision to develop this particular location, as it poses minimal risk to valuable archaeological resources. The development site lies on Quaternary sand and terrace gravels, underlain by metamorphosed rocks of the Porterville Formation. These rocks, subjected to significant geological processes, are unlikely to contain preserved fossils due to historical metamorphosis and erosion.

Verified analyses indicate that the area has a low potential for fossil preservation, reducing the likelihood of significant palaeontological findings. The choice of this site, therefore, aligns with preserving more sensitive areas and supports responsible development.

The development location has been chosen carefully to mitigate impacts on the cultural and heritage environment. The considerable distance from significant heritage structures, minimal archaeological findings, and low palaeosensitivity underscore the suitability of this site for mining activities. This strategic choice ensures that cultural and heritage resources remain preserved while allowing for necessary development.

Should the Applicant implement the mitigation measures proposed in the EMPr the impact of the proposed activity on the surrounding area in general is deemed to be of low significance. In light of this, a Heritage Impact Assessment was not deemed necessary by the heritage specialist.

10. **Site Specific Infrastructure** – No infrastructure has been established on the property that can be affected by the proposed development.

During the environmental impact assessment process, the feasibility of the proposed site was assessed to identify fatal flaws that are deemed as severe as to prevent the activity continuing or warrant a site or project alternative. The outcome of the assessment showed that should the mitigation measures and monitoring programmes proposed in this document be implemented, no fatal flaws could be identified that prevents the activity continuing.

i) Full description of the process undertaken to identify, assess and rank the impacts and risks the activity will impose on the preferred site (In respect of the final site layout plan) through the life of the activity.

(Including (i) a description of all environmental issues and risks that were identified during the environmental impact assessment process and (ii) an assessment of the significance of each issue and risk and an indication of the extent to which the issue and risk could be avoided or addressed by the adoption of mitigation measures)

During the impact assessment process, the following potential impacts were identified of each main activity in each phase. An initial significance rating (listed under v) Impacts and Risks

Identified) was determined for each potential impact should the mitigation measures proposed in this document not be implemented on-site. The impact assessment process then continued in identifying mitigation measures to address the impact that the proposed mining activity may have on the surrounding environment.

The significance rating was again determined for each impact using the methodology as explained under *vi) Methodology Used in Determining and Ranking the Significance*. The impact ratings listed below was determined for each impact <u>after</u> bringing the proposed mitigation measures into consideration and therefore represents the final layout/activity proposal.

SITE ESTABLISHMENT & INFRASTRUCTURE DEVELOPMENT:

Alteration of the agricultural sense of place

						Significance						
								Low	Low- Medium	Medium	Medium- High	High
Severity	Duration	Extent	Consequence	Probability	Frequency	Likelil	nood	1 - 4.9	5 - 9.9	10 - 14.9	15 – 19.9	20 - 25
Rating: Medium Site Layout Alternative 1					Degree of Mitigation: None							
2	2	1	1.6	5	5	5		8				

Loss of agricultural land for duration of mining

									;	Significance)	
								Low	Low- Medium	Medium	Medium- High	High
Severity	Duration	Extent	Consequence	Probability	Frequency	Likelih	nood	1 - 4.9	5 - 9.9	10 - 14.9	15 – 19.9	20 - 25
Rating: M	edium		Site Layout Alte	ernative 1		Degr	ee of M	itigation: N	one			
2	4	1	2.3	3	3	3		6.9				

Visual intrusion as a result of site establishment

									;	Significance)	
									Low-		Medium-	
								Low	Medium	Medium	High	High
			Consequence			1		1 -		10 - 14.9	15 –	20 -
Severity	Duration	Extent		Probability	Frequency	Likelil	nood	4.9	5 - 9.9	10 - 14.9	19.9	25
Rating: M	edium		Site Layout Alte				Degr	ee of Mi	itigation: No	one		
2	2	1	1.6	4	3	3.5		5.6				

Potential impact on fauna within the footprint area

									,	Significance)	
									Low-		Medium-	
								Low	Medium	Medium	High	High
			Consequence					1 -		10 - 14.9	15 –	20 -
Severity	Duration	Extent		Probability	Frequency	Likelih	nood	4.9	5 - 9.9	10 - 14.9	19.9	25
Rating: M	edium		Site Layout Alto	ernative 1		Degr	ee of M	itigation: Fı	ıll			
2	4	1	2.3	2	2	2		4.6				

Potential impact on vegetation and listed and/or protected plant species

										Significance)	
									Low-		Medium-	
								Low	Medium	Medium	High	High
Severity	Duration	Extent	Consequence	Probability	Frequency	Likelil	nood	1 - 4.9	5 - 9.9	10 - 14.9	15 – 19.9	20 - 25
Rating: M	edium		Site Layout Alte	, , , , ,			Degr	ee of Mi	itigation: Fι	ıll		
2	4	1	2.3	2	2	2	•	4.6				

Dust nuisance due to site establishment

									;	Significance)	
								Low	Low- Medium	Medium	Medium- High	High
Severity	Duration	Extent	Consequence	Probability	Frequency	Likelil	nood	1 - 4.9	5 - 9.9	10 - 14.9	15 – 19.9	20 - 25
Rating: M	edium		Site Layout Alte	Probability Frequency Site Layout Alternative 1			Degr	ee of Mi	itigation: Fι	ıll		
2	2	1	1.6	4	3	3.5		5.6				

Potential impact on archaeological artefacts

									;	Significance)	
								Low	Low- Medium	Medium	Medium- High	High
Severity	Duration	Extent	Consequence	Probability	Frequency	Likelil	nood	1 - 4.9	5 - 9.9	10 - 14.9	15 – 19.9	20 - 25
Rating: M	edium		Site Layout Alte	ernative 1		Degr	ee of M	itigation: Fu	ıll			
2	5	5	4	1	1	1		4				

New job opportunities as a result of the mining operation (Positive Impact)

									;	Significance)	
								Low	Low- Medium	Medium	Medium- High	High
Severity	Duration	Extent	Consequence	Probability	Frequency	Likelil	nood	1 - 4.9	5 - 9.9	10 - 14.9	15 – 19.9	20 - 25
Rating: M	edium		Site Layout Alte	Layout Alternative 1			Degr	ee of Mi	itigation: N/	Ά.		
4	4	5	4.6	5	5	5		23				

CONSTRUCTION OF SITE ACCESS ROAD:

Visual intrusion caused by construction of site access road

									;	Significance)	
									Low-		Medium-	
								Low	Medium	Medium	High	High
Severity	Duration	Extent	Consequence	Probability	Frequency	Likelil	nood	1 - 4.9	5 - 9.9	10 - 14.9	15 – 19.9	20 - 25
Rating: N	ledium		Site Layout Alte	, , , , ,			ee of Mi	itigation: N	one			
3	3	1	2.3	4	2	3		6.9				

Loss of stockpiled topsoil during construction of access road

										Significance)	
									Low-		Medium-	
								Low	Medium	Medium	High	High
			Consequence			1		1 -		10 - 14.9	15 –	20 -
Severity	Duration	Extent		Probability	Frequency	Likelih	nood	4.9	5 - 9.9	10 - 14.9	19.9	25
Rating: M	edium		Site Layout Alte	<u> </u>			Degr	ee of Mi	itigation: No	one		
3	4	1	2.6	4	3	3.5		9.1				

Dust nuisance as a result of the construction of access road

									;	Significance)	
								Low	Low- Medium	Medium	Medium- High	High
Severity	Duration	Extent	Consequence	Probability	Frequency	Likelil	nood	1 - 4.9	5 - 9.9	10 - 14.9	15 – 19.9	20 - 25
Rating: M	edium		Site Layout Alte	Layout Alternative 1			Degr	ee of Mi	itigation: Fu	ıll		
2	4	1	2.3	2	2	2 4.6						

Noise nuisance generated by earthmoving machinery

									;	Significance)	
								Low	Low- Medium	Medium	Medium- High	High
			Consequence					1 -	Wodiam		15 –	20 -
Severity	Duration	Extent		Probability	Frequency	Likelih	nood	4.9	5 - 9.9	10 - 14.9	19.9	25
Rating: M	edium		Site Layout Alte	, , , , ,			Degr	ee of Mi	itigation: Fι	ıll		
2	4	1	2.3	2	2	2	·	4.6				

Potential erosion of denuded areas

									;	Significance)	
									Low-		Medium-	
								Low	Medium	Medium	High	High
			Consequence					1 -		10 - 14.9	15 –	20 -
Severity	Duration	Extent		Probability	Frequency	Likelih	ood	4.9	5 - 9.9	10 - 14.9	19.9	25
Rating: M	ledium		Site Layout Alternative 1				Degr	ee of Mi	tigation: Fu	ıll		
2	5	5	4	1	1	1		4				

Potential contamination of footprint area and surface runoff as a result of hydrocarbon spillages

										Significance)	
									Low-		Medium-	
								Low	Medium	Medium	High	High
			Consequence			1		1 -		10 - 14.9	15 –	20 -
Severity	Duration	Extent		Probability	Frequency	Likelil	nood	4.9	5 - 9.9	10 - 14.9	19.9	25
Rating: M	edium		Site Layout Alte	te Layout Alternative 1			Degr	ee of Mi	itigation: Fι	ıll		
2	4	1	2.3	2	2	2		4.6				

STRIPPING AND STOCKPILING OF TOPSOIL AND/OR OVERBURDEN:

Visual intrusion caused by mining activities.

									;	Significance)	
								Low	Low- Medium	Medium	Medium- High	High
Severity	Duration	Extent	Consequence	Probability	Frequency	Likelil	nood	1 - 4.9	5 - 9.9	10 - 14.9	15 – 19.9	20 - 25
Rating: N	ledium		Site Layout Alte	ernative 1		Degr	ee of M	itigation: N	one			
2	2	1	1.6	4	3	3.5		5.6				

Loss of stockpiled topsoil during mining and stockpiling

									;	Significance)	
									Low-		Medium-	
								Low	Medium	Medium	High	High
			Consequence					1 -		10 - 14.9	15 –	20 -
Severity	Duration	Extent		Probability	Frequency	Likelih	nood	4.9	5 - 9.9	10 - 14.9	19.9	25
Rating: M	edium		Site Layout Alte	ernative 1			Degr	ee of Mi	itigation: Fι	ıll		
1	1	1	1	1	1	1		1				

Dust nuisance as a result of the disturbance of soil

									5	Significance)	
									Low-		Medium-	
								Low	Medium	Medium	High	High
Severity	Duration	Extent	Consequence	Probability	Frequency	Likelih	nood	1 - 4.9	5 - 9.9	10 - 14.9	15 – 19.9	20 - 25
Severity	Duration	LAIGHI		Flobability	Frequency	LIKCIII	1000	4.5	J - 9.9		19.9	20
Rating: M	edium		Site Layout Alternative 1				Degr	ee of Mi	itigation: Fι	ıll		
2	4	1	2.3	2	2	2		4.6				

Noise nuisance generated by earthmoving machinery

									;	Significance)	
								Low	Low- Medium	Medium	Medium- High	High
Severity	Duration	Extent	Consequence	Probability	Frequency	Likelil	nood	1 - 4.9	5 - 9.9	10 - 14.9	15 – 19.9	20 - 25
Rating: M	ledium		Site Layout Alte				Degr	ee of M	itigation: Fu	ıll		
2	4	1	2.3	2	2	2		4.6				

Potential impact on local fauna due to disturbance and loss of available habitat

									;	Significance)	
								Low	Low- Medium	Medium	Medium- High	High
Severity	Duration	Extent	Consequence	Probability	Frequency	Likelil	nood	1 - 4.9	5 - 9.9	10 - 14.9	15 – 19.9	20 - 25
Rating: M	edium		Site Layout Alte	ernative 1			Degr	ee of M	itigation: Fu	ıll		
2	2	2	2	2	2	2		4				

Potential erosion of denuded areas

									;	Significance)	
								Low	Low- Medium	Medium	Medium- High	High
	I		Consequence		1	1		1 -	Wediam		15 –	20 -
Severity	Duration	Extent	Consequence	Probability	Frequency	Likelil	nood	4.9	5 - 9.9	10 - 14.9	19.9	25
Rating: M	edium		Site Layout Alte	_ayout Alternative 1			Degr	ee of Mi	itigation: Fu	ıll		
2	4	1	2.3	2	2	2		4.6				

Loss of stockpiled material due to ineffective storm water control

									;	Significance)	
									Low-		Medium-	
								Low	Medium	Medium	High	High
			Consequence			1		1 -		10 - 14.9	15 –	20 -
Severity	Duration	Extent		Probability	Frequency	Likelil	nood	4.9	5 - 9.9	10 - 14.9	19.9	25
Rating: M	edium		Site Layout Alte				Degr	ee of Mi	itigation: Fι	ıll		
3	3	1	2.3	4	2	3		6.9				

Potential contamination of footprint area and surface runoff as a result of hydrocarbon spillages

									;	Significance)	
									Low-		Medium-	
								Low	Medium	Medium	High	High
			Consequence					1 -		10 - 14.9	15 –	20 -
Severity	Duration	Extent		Probability	Frequency	Likelih	nood	4.9	5 - 9.9	10 - 14.9	19.9	25
Rating: Medium Site Layout Alternative 1					Degr	ee of Mi	tigation: Fu	ıll				
2	4	1	2.3	2	2	2		4.6				

EXCAVATION, LOADING AND HAULING TO THE PROCESSING PLANT

Visual intrusion as a result of excavation and from loading and vehicles transporting the material

									;	Significance)	
								Low	Low- Medium	Medium	Medium- High	High
Severity	Duration	Extent	Consequence	Probability	Frequency	Likelil	nood	1 - 4.9	5 - 9.9	10 - 14.9	15 – 19.9	20 - 25
Rating: M	ledium		Site Layout Alte	ayout Alternative 1			Degr	ee of Mi	itigation: N	one		
3	3	1	2.3	4	2	3	•	6.9				

Dust nuisance due to excavation and from loading and vehicles transporting the material

									;	Significance)	
								Low	Low- Medium	Medium	Medium- High	High
Severity	Duration	Extent	Consequence	Probability	Frequency	Likelil	nood	1 - 4.9	5 - 9.9	10 - 14.9	15 – 19.9	20 - 25
Rating: M	edium		Site Layout Alte	ernative 1			Degr	ee of M	itigation: Fu	ıll		
2	4	1	2.3	2	2	2		4.6				

Noise nuisance as a result of the mining activities

									,	Significance)	
								Low	Low- Medium	Medium	Medium- High	High
Severity	Duration	Extent	Consequence	Probability	Frequency	Likelil	nood	1 - 4.9	5 - 9.9	10 - 14.9	15 – 19.9	20 - 25
Rating: M	edium		Site Layout Alte	, , , , , , , , , , , , , , , , , , ,			ee of M	itigation: Fu	ıll			
2	4	1	2.3	2	2	2		4.6				

Unsafe working environment for employees

							Significance						
									Low-		Medium-		
								Low	Medium	Medium	High	High	
			Consequence					1 -		10 - 14.9	15 –	20 -	
Severity	Duration	Extent	,	Probability	Frequency	Likelil	nood	4.9	5 - 9.9	10 - 14.9	19.9	25	
Rating: M	edium		Site Layout Alternative 1				Degr	gree of Mitigation: Full					
3	3	1	2.3	4	2	3		6.9					

Soil contamination from hydrocarbon spills and/or littering

							Significance						
									Low-		Medium-		
								Low	Medium	Medium	High	High	
			Consequence					1 -		10 110	15 –	20 -	
Severity	Duration	Extent		Probability	Frequency	Likelil	nood	4.9	5 - 9.9	10 - 14.9	19.9	25	
Rating: M	edium		Site Layout Alternative 1				Degr	gree of Mitigation: Full					
2	2	1	1.6	3	3	3		5					

Potential impact on areas of palaeontological concern

							Significance					
									Low-		Medium-	
								Low	Medium	Medium	High	High
			Consequence			1		1 -		10 - 14.9	15 –	20 -
Severity	Duration	Extent		Probability	Frequency	Likelil	nood	4.9	5 - 9.9	10 - 14.9	19.9	25
Rating: M	edium		Site Layout Alternative 1				Degr	ree of Mitigation: Full				
2	4	1	2.3	2	2	2		4.6				

Facilitation of erosion due to mining activities

									;	Significance)	
									Low-		Medium-	
								Low	Medium	Medium	High	High
			Consequence			1		1 -		10 - 14.9	15 –	20 -
Severity	Duration	Extent		Probability	Frequency	Likelil	nood	4.9	5 - 9.9	10 14.0	19.9	25
Rating: M	 		Site Layout Alto	ernative 1			Degr	ee of Mi	itigation: Fu	ıll		
2	4	1	2.3	2	2	2		4.6				

PROCESSING, STOCKPILING AND TRANSPORTING OF MATERIAL:

Dust nuisance generated at the processing plant

									,	Significance)	
								Low	Low- Medium	Madium	Medium-	Lliab
								Low	wealum	Medium	High	High
Severity	Duration	Extent	Consequence	Probability	Frequency	Likelil	nood	1 - 4.9	5 - 9.9	10 - 14.9	15 – 19.9	20 - 25
Rating: M	edium		Site Layout Alte	te Layout Alternative 1			Degr	ee of Mi	itigation: Fι	ıll		
2	2	1	1.6	2	2	2		3.2				

Noise nuisance stemming from operation of the processing plant

									;	Significance)	
									Low-		Medium-	
								Low	Medium	Medium	High	High
			Consequence					1 -		10 - 14.9	15 –	20 -
Severity	Duration	Extent		Probability	Frequency	Likelil	nood	4.9	5 - 9.9	10 - 14.9	19.9	25
Rating: M	edium		Site Layout Alte	ernative 1			Degr	ee of Mi	itigation: Fu	ıll		
2	2	1	1.6	2	2	2		3.2				

Visual intrusion as a result of operation of the processing plant

									;	Significance)	
								Low	Low- Medium	Medium	Medium- High	High
Severity	Duration	Extent	Consequence	Probability	Frequency	Likelih	ood	1 - 4.9	5 - 9.9	10 - 14.9	15 – 19.9	20 - 25
Rating: Medium Site Layout Alternative 1						Degr	ee of Mi	tigation: Fι	ıll			
3	3	1	2.3	4	2	3		6.9				

Potential contamination of environment due to improper waste management

										Significance)	
								Low	Low- Medium	Medium	Medium- High	High
Severity	Duration	Extent	Consequence	Probability	Frequency	Likelil	nood	1 - 4.9	5 - 9.9	10 - 14.9	15 – 19.9	20 - 25
Rating: M	edium		Site Layout Alte	ernative 1			Degr	ee of Mi	itigation: Fι	ıll		
2	4	1	2.3	2	2	2		4.6				

Overloading of trucks impacting road infrastructure

									,	Significance)	
								Low	Low- Medium	Medium	Medium- High	High
Severity	Duration	Extent	Consequence	Probability	Frequency	Likelil	nood	1 - 4.9	5 - 9.9	10 - 14.9	15 – 19.9	20 -
Rating: Medium Site Layout Alte			ernative 1			Degr	ee of Mi	itigation: Fι	ıll			
3	3	1	2.3	4	4	4		9.2				

Degradation of the access road

									;	Significance)	
								Low	Low- Medium	Medium	Medium- High	High
Severity	Duration	Extent	Consequence	Probability	Frequency	Likelil	nood	1 - 4.9	5 - 9.9	10 - 14.9	15 – 19.9	20 - 25
Rating: Medium Site Layout Alternative 1						Degr	ee of M	itigation: Fu	ıll			
3	3	1	2.3	4	4	4		9.2				

CUMULATIVE IMPACTS:

Long-term habitat modification.

										Significance)	
								Laur	Low-	Ma alicesa	Medium-	Lliada
	1				ı			Low	Medium	Medium	High	High
			Consequence					1 -		10 - 14.9	15 –	20 -
Severity	Duration	Extent		Probability	Frequency	Likelil	nood	4.9	5 - 9.9	10 - 14.5	19.9	25
Rating: M	ledium		Site Layout Alte	ernative 1			Degr	ee of M	itigation: Pa	artial		
2	2	1	1.6	4	3	3.5		5.6				

Increased risk of invasive species.

									;	Significance)	
									Low-		Medium-	
								Low	Medium	Medium	High	High
			Consequence					1 -		10 - 14.9	15 –	20 -
Severity	Duration	Extent		Probability	Frequency	Likelih	nood	4.9	5 - 9.9	10 - 14.9	19.9	25
Rating: M	edium		Site Layout Alte	ite Layout Alternative 1			Degr	ee of Mi	itigation: Pa	artial		
3	3	1	2.3	4	4	4		9.2				

Impact on existing infrastructure as a direct result of the mining operation

									;	Significance)	
								Low	Low- Medium	Medium	Medium- High	High
Severity	Duration	Extent	Consequence	Probability	Frequency	Likelil	nood	1 - 4.9	5 - 9.9	10 - 14.9	15 – 19.9	20 - 25
Rating: M	edium		Site Layout Alte	e Layout Alternative 1			Degr	ee of Mi	itigation: N	one		
2	2	1	1.6	4	3	3.5		5.6				

SLOPING AND LANDSCAPING DURING REHABILITATION:

Safety risk posed by un-sloped areas

										Significance)	
									Low-		Medium-	
								Low	Medium	Medium	High	High
			Consequence					1 -		10 - 14.9	15 –	20 -
Severity	Duration	Extent		Probability	Frequency	Likelih	nood	4.9	5 - 9.9	10 - 14.9	19.9	25
Rating: Medium Site Layout Alternative 1					Degr	ee of Mi	itigation: Fι	ıll				
3	3	1	2.3	4	4	4		9.2				

Erosion of returned topsoil after rehabilitation

									,	Significance)	
									Low-		Medium-	
								Low	Medium	Medium	High	High
Severity	Duration	Extent	Consequence	Probability	Frequency	Likelil	nood	1 - 4.9	5 - 9.9	10 - 14.9	15 – 19.9	20 - 25
Rating: M	edium		Site Layout Alternative 1				Degr	ee of Mi	itigation: Fι	ıll		
3	3	1	2.3	4	4	4		9.2				

Infestation of the reinstated areas by weeds and invader plant species

									;	Significance)	
								Low	Low- Medium	Medium	Medium- High	High
Severity	Duration	Extent	Consequence	Probability	Frequency	Likelil	nood	1 - 4.9	5 - 9.9	10 - 14.9	15 – 19.9	20 - 25
Rating: M	ledium		Site Layout Alternative 1				Degree of Mitigation: Full					
3	3	1	2.3	4	4	4		9.2				

Potential impact associated with litter/waste left at the mining area

									;	Significance)	
								Low	Low- Medium	Medium	Medium- High	High
Severity	Duration	Extent	Consequence	Probability	Frequency	Likelil	nood	1 - 4.9	5 - 9.9	10 - 14.9	15 – 19.9	20 - 25
Rating: M	edium		Site Layout Alternative 1				Degr	Degree of Mitigation: Full				
3	3	1	2.3	4	4	4		9.2				

Return of the mining area to landscape feature upon closure (Positive Impact)

									,	Significance)	
								Low	Low- Medium	Medium	Medium- High	High
Severity	Duration	Extent	Consequence	Probability	Frequency	Likelil	nood	1 - 4.9	5 - 9.9	10 - 14.9	15 – 19.9	20 - 25
Rating: M	edium		Site Layout Alternative 1			Degree of Mitigation: N/A						
3	5	1	3	5	5	5	•	15				•

j) Assessment of each identified potentially significant impact and risk

(This section of the report must consider all the known typical impacts of each of the activities (including those that could or should have been identified by knowledgeable persons and not only those that were raised by registered interested and affected parties).

Table 21: Assessment of each identified potentially significant impact and risk

ACTIVITY	POTENTIAL IMPACT	ASPECTS AFFECTED	PHASE	SIGNIFICANCE	MITIGATION TYPE	SIGNIFICANCE
Whether listed or not listed. (E.g. Excavations, blasting, stockpiles, discard dumps or dams, Loading, hauling and transport, Water supply dams and boreholes, accommodation, offices, ablution, stores, workshops, processing plant, storm water control, berms, roads, pipelines, power lines, conveyors, etcetc)	(E.g. dust, noise, drainage surface disturbance, fly rock, surface water contamination, air pollution, etcetc)		In which impact is anticipated. (E.g. Construction, commissioning, operational Decommissioning closure, post closure.)	If not mitigated.	(modify, remedy, control, or stop) through (e.g. noise control measures, storm water control, dust control, rehabilitation, design measures, blasting controls, avoidance, relocation, alternative activity etc etc) E.g. Modify through alternative method Control through noise control Control through management and monitoring through rehabilitation.	If mitigated.
Demarcation of site with visible beacons.	No impact could be identified other than the beacons being outside the boundaries of the approved mining area.	N/A	Site Establishment & Operational Phase	N/A	Control through management and monitoring.	N/A
Site establishment and infrastructure development.	Alteration of the agricultural sense of place.	The impact may affect the agricultural opportunities of the property.	Site Establishment- and Decommissioning phase	Low-Medium	Control & Remedy: Proper housekeeping and storm water management.	Low-Medium
 Site establishment and infrastructure development. 	Loss of agricultural land for duration of mining.	The impact may affect the agricultural opportunities of the property.	Site Establishment-, Operational- and Decommissioning phase	Low-Medium	Control: Implementing soil- and storm water management.	Low-Medium

	ACTIVITY	POTENTIAL IMPAC	T ASPECTS AFFECTED	PHASE	SIGNIFICANCE	MITIGATION TYPE	SIGNIFICANCE
*	Site establishment and infrastructure development. Stripping and stockpiling of topsoil and overburden.	Visual intrusion as a reside establishment.Visual intrusion cause mining activities.	affect the aesthetics of the landscape.	Site Establishment- and Operational phase	Low-Medium	Control & Stop: Implementing good management practices.	Low-Medium
*	Site establishment and infrastructure development.	Potential impact vegetation and listed protected plant specie	<u> </u>	Site Establishment-, Operational-, and Decommissioning Phase	Low-Medium	Control: Noise suppression methods and proper housekeeping.	Low
*	Site establishment and infrastructure development. Stripping and stockpiling of topsoil and overburden.	Potential impact on within the footprint are Potential impact on fauna due to distruand loss of available h	biodiversity of the receiving environment.	Site Establishment-, Operational-, and Decommissioning Phase	Low Low-Medium	Control & Remedy: Proper housekeeping and implementation of an emergency response plan and waste management plan.	Low
	Site establishment and infrastructure development Stripping and	Dust nuisance due establishment	This will impact on the biodiversity of the receiving environment.	Site Establishment-, Operational-, and Decommissioning Phase	Low - Medium	Control & Remedy: Proper housekeeping and implementation of an emergency response plan and waste management plan.	Low-Medium
*	stockpiling of topsoil and overburden. Excavation, Loading and Hauling to the processing plant	Noise nuisance as a re the mining activities	esult of This will impact on the biodiversity of the receiving environment.	Site Establishment-, Operational-, and Decommissioning Phase	Low - Medium	Control & Remedy: Proper housekeeping and implementation of an emergency response plan and waste management plan.	Low-Medium

	ACTIVITY		POTENTIAL IMPACT	ASPECTS AFFECTED	PHASE	S	IGNIFICANCE	MITIGATION TYPE	SI	GNIFICANCE
		*	Unsafe working environment for employees	This will impact on the biodiversity of the receiving environment.	Site Establishment-, Operational-, and Decommissioning Phase	•	Low - Medium	Control & Remedy: Proper housekeeping and implementation of an emergency response plan and waste management plan.	*	Low - medium
			Soil contamination from hydrocarbon spills and/or littering	This will impact on the biodiversity of the receiving environment.	Site Establishment-, Operational-, and Decommissioning Phase		Medium	Control & Remedy: Proper housekeeping and implementation of an emergency response plan and waste management plan.		Low - Medium
*	Site establishment and infrastructure development. Excavation, loading and hauling to the processing plant.		Potential impact on archaeological artefacts. Potential impact on areas of palaeontological concerns.	This could impact on the cultural and heritage legacy of the receiving environment.	Operational Phase	8 8	Low	Control & Stop: Implementing good management practices, as well as the chance-find protocol.		Low
	Construction of Access Road	8	Visual intrusion caused by construction of site access road	The visual impact may affect the aesthetics of the landscape.	Site establishment phase	N	Low-Medium	Control & Stop: Implementing good management practices, as well as the chance-find protocol	·	Low-Medium
		8	Destruction of drainage lines	The visual impact may affect the aesthetics of the landscape.	Site establishment phase		High- Medium	Control & Stop: Implementing good management practices, as well as the chance-find protocol	Ø	Medium
			Loss of stockpiled topsoil during construction of access road	This will impact on the biodiversity of the receiving environment.	Site establishment phase		Low-Medium	Control & Stop: Implementing good management practices, as well as the chance-find protocol		Low – Medium

	ACTIVITY		POTENTIAL IMPACT	ASPECTS AFFECTED	PHASE	S	IGNIFICANCE	MITIGATION TYPE	SI	GNIFICANCE
			Dust nuisance as a result of the construction of access road	This will impact on the biodiversity of the receiving environment.	Site establishment phase		Low-Medium	Control & Stop: Implementing good management practices, as well as the chance-find protocol	·	Low
			Noise nuisance generated by earthmoving machinery	This will impact on the biodiversity of the receiving environment.	Site Establishment-, Operational-, and Decommissioning Phase		Low-Medium	Control & Stop: Implementing good management practices, as well as the chance-find protocol		Low
			Potential erosion of denuded areas	This will impact on the biodiversity of the receiving environment.	Site Establishment-, Operational-, and Decommissioning Phase		Low-Medium	Control & Stop: Implementing good management practices, as well as the chance-find protocol	ß	Low
			Potential contamination of footprint area and surface runoff as a result of hydrocarbon spillages	This will impact on the biodiversity of the receiving environment.	Site Establishment-, Operational-, and Decommissioning Phase		Low-Medium	Control & Stop: Implementing good management practices, as well as the chance-find protocol	1	Low
iı	Site establishment and nfrastructure development.	8	New job opportunities as a result of the mining operation (+)	Contribution to the socio-economic status of the area.	Operational Phase		Medium-High	Control: Proper site management.	8	Medium-High
5	Processing, Stockpiling and ransporting of material		Dust nuisance generated at the processing plant	This will impact on the biodiversity of the receiving environment	Operational Phase		Low - Medium	Control & Remedy: Proper housekeeping and implementation of an emergency response plan and waste management plan and Proper site management.		Low
		Ø	Noise nuisance stemming from operation of the processing plant	This will impact on the biodiversity of the receiving environment	Operational Phase		Low - Medium	Control & Remedy: Proper housekeeping and implementation of an emergency response plan and	8	Low

	ACTIVITY		POTENTIAL IMPACT	ASPECTS AFFECTED	PHASE	S	IGNIFICANCE	MITIGATION TYPE	S	GNIFICANCE
								waste management plan and Proper site management.		
			Potential contamination of environment due to improper waste management	This will impact on the biodiversity of the receiving environment	Operational Phase	•	Low - Medium	Control & Remedy: Proper housekeeping and implementation of an emergency response plan and waste management plan and Proper site management.	*	Low
		8	Overloading of trucks impacting road infrastructure	This will impact on the biodiversity of the receiving environment	Operational Phase		Medium	Control & Remedy: Proper housekeeping and implementation of an emergency response plan and waste management plan and Proper site management.	*	Low-Medium
		ß	Degradation of the access road	This will impact on the biodiversity of the receiving environment	Operational Phase		Medium	Control & Remedy: Proper housekeeping and implementation of an emergency response plan and waste management plan and Proper site management.		Low-Medium
*	Sloping and landscaping during rehabilitaition		Safety risk posed by un- sloped areas	This will impact on the biodiversity of the receiving environment	Decommissioning Phase		Low - Medium	Control & Remedy: Proper housekeeping and implementation of an emergency response plan and waste management plan and Proper site management.	•	Low
			Erosion of returned topsoil after rehabilitation	This will impact on the biodiversity of the receiving environment	Decommissioning Phase		Low - Medium	Control & Remedy: Proper housekeeping and implementation of an emergency response plan and waste management plan and Proper site management		Low
		•	Infestation of the reinstated areas by weeds and invader plant species	This will impact on the biodiversity of the receiving environment	Decommissioning Phase		Low - Medium	Control & Remedy: Proper housekeeping and implementation of an emergency response plan and		Low

ACTIVITY	POTENTIAL IMPACT	ASPECTS AFFECTED	PHASE	SIGNIFICANCE	MITIGATION TYPE	SIGNIFICANCE
					waste management plan and Proper site management	
	Potential impact associated with litter/waste left at the mining area	This will impact on the biodiversity of the receiving environment	Decommissioning Phase	Low - Medium	Control & Remedy: Proper housekeeping and implementation of an emergency response plan and waste management plan and Proper site management	Low
Cumulative Impacts	Long-term habitat modification.	This will impact on the biodiversity of the receiving environment	Site Establishment-, Operational-, and Decommissioning Phase	Low - Medium	Control & Remedy: Proper housekeeping and implementation of an emergency response plan and waste management plan and Proper site management	Low - Medium
	Increased risk of invasive species.	This will impact on the biodiversity of the receiving environment	Site Establishment-, Operational-, and Decommissioning Phase	Low - Medium	Control & Remedy: Proper housekeeping and implementation of an emergency response plan and waste management plan and Proper site management	Low - Medium
	Impact on existing infrastructure as a direct result of the mining operation	This will impact on the biodiversity of the receiving environment	Site Establishment-, Operational-, and Decommissioning Phase	Medium	Control & Remedy: Proper housekeeping and implementation of an emergency response plan and waste management plan and Proper site management	Low - Medium

The supporting impact assessment conducted by the EAP must be attached as an appendix, marked Appendix N

k) Summary of specialist reports.

(This summary must be completed if any specialist reports informed the impact assessment and final site layout process and must be in the following tabular form):

-

Table 22: Summary of specialist reports

LIST OF STUDIES UNDERTAKEN	RECOMMENDATIONS OF SPECIALIST REPORTS	SPECIALIST RECOMMENDATIONS THAT	REFERENCE TO APPLICABLE SECTION OF REPORT WHERE
		HAVE BEEN INCLUDED IN THE EIA REPORT	
		(Mark with X if applicable)	

The screening report for an environmental authorisation, as required in terms of the 2014 NEMA EIA Regulations on portion of Portion 2 the farm Bonne Esperance 83, Tulbagh, Western Cape Province. The report identified the following list of specialist assessment for inclusion in the assessment report:

- Agricultural Impact Assessment;
- Archaeological and Cultural Heritage Impact Assessment;
- Palaeontology Impact Assessment;
- Terrestrial Biodiversity Impact Assessment;
- Aquatic Biodiversity Impact Assessment;
- Hydrology Assessment;
- Noise Impact Assessment;
- Radioactivity Impact Assessment;
- Traffic Impact Assessment;
- Geotechnical Assessment;
- Socio-economic Assessment;
- Plant Species Assessment;
- Animal Species Assessment.

Power Construction (Pty) Ltd (hereafter referred to as the applicant) appointed Greenmined Environmental (Pty) Ltd as the environmental impact assessment practitioner (EAP) to undertake the EIA associated with the mining permit application. In light of this Greenmined would like to respond as follows to the list of required specialist studies:

LIST OF STUDIES UNDERTAKEN RECOMMENDATIONS OF SPECIALIST REPORTS **SPECIALIST** REFERENCE TO **APPLICABLE** RECOMMENDATIONS THAT SECTION OF **REPORT** WHERE HAVE BEEN INCLUDED IN SPECIALIST **RECOMMENDATIONS** THE EIA REPORT **HAVE BEEN INCLUDED** (Mark with X if applicable)

Agricultural Impact Assessment (AIA):

According to the Screening Tool Report, the Agricultural Theme Sensitivity of the area is very high therefore the agricultural potential of the mining area was assessed as part of the EIA, with the input opinion of an AIA specialist as follows also attached as Appendix M Agriculture Impact Assessment.

The assessment confirms the site's high agricultural sensitivity and its suitability for viable rainfed crop production. Without effective rehabilitation, the proposed mining activity may lead to a reduction in the agricultural production potential, impacting national food security. Given the small area affected (less than 5 hectares), the impact is considered of medium significance without mitigation, but low significance with proper mitigation.

To minimize the impact on agricultural productivity, the following rehabilitation steps are recommended:

Topography and Surface Restoration:

The area should be smoothed to allow for cultivation post-mining.

Drainage:

No depressions should be left that could lead to water ponding.

Erosion Control:

Erosion across and downslope of the mined area should be prevented.

Crop Establishment:

Successfully establish a crop across the rehabilitated area.

LIST OF STUDIES UNDERTAKEN RECOMMENDATIONS OF SPECIALIST REPORTS SPECIALIST RECOMMENDATIONS THAT HAVE BEEN INCLUDED IN THE EIA REPORT REFERENCE TO APPLICABLE SECTION OF REPORT WHERE SPECIALIST RECOMMENDATIONS THAT HAVE BEEN INCLUDED

(Mark with X if applicable)

Archaeological and Cultural Heritage Impact Assessment (HIA) & Paleontology Impact Assessment (PIA):

According to the Screening Tool Report, the Archaeological and Cultural Heritage Theme Sensitivity of the area is low. The Paleontology Theme Sensitivity of the area was deemed medium. As per the NID application submitted to Heritage Western Cape (HWC) (appendix M3) The historical core of Saron (a mission station with several historical structures) lies more than 4 km from the site, with no anticipated cultural impacts. The surrounding mountains are visually significant, but the temporary nature of the project minimizes landscape impact. Sparse Early Stone Age artifacts (8 pieces) were identified on-site, far fewer than neighboring sites that warranted mitigation. The density of artifacts was deemed too low to require further intervention. The site lies on Quaternary sands, terrace gravels, and rocks from the Malmesbury Group, which have undergone metamorphosis, destroying any potential fossils. Surface materials (sands and gravels) lack conditions for fossil preservation. No significant graves, slavery-related sites, or other notable heritage resources were identified. The mining site and activities are expected to have no significant impacts on archaeological, paleontological, or other heritage resources. Since there is very low to zero chance of fossils occurring in the rocks to be mined, it is recommended that, as far the palaeontology is concerned, the project should be authorised. There is a very small chance that fossil shells might be present so a Fossil Chance Find Protocol is included in this comment.

Dr. Jayson Orton, an archaeologist and heritage consultant, recommended approving the development. All mining activities should stay within approved boundaries, with proper closure and rehabilitation processes followed. The project has been cleared regarding heritage concerns under Section 38 of the National Heritage Resources Act, as no significant impacts were identified. The assessments concluded that the proposed mining activities would not significantly affect archaeological, cultural, or paleontological resources. As such, the project received approval with recommendations to maintain operational boundaries and follow rehabilitation guidelines.

Heritage Western Cape confirmed that, since there is no reason to believe that the proposed development of a 5 hectare mine on Farm 83 Portion 2, Bonne Esperance, Tulbagh will impact on heritage resources, no further action under Section 38 of the National Heritage Resources Act (Act 25 of 1999) is required.

Terrestrial Biodiversity Impact Assessment (TBIA), Animal Species Assessment (ASA), Plant Species Assessment (PSA) - attached as Appendix M2:

As per the Terrestrial Biodiversity Impact Assessment the report concludes that the proposed development site has been classified as "Very Low" in ecological sensitivity based on assessments. The surveys revealed no significant natural vegetation or Species of Conservation Concern (SCC) within the site or in the immediate surrounding areas. Additionally, the site does not include any ecosystems under threat nor areas designated as Critical Biodiversity Areas (CBAs) or Ecological Support Areas (ESAs). Consequently, the proposed project is deemed to have minimal impact on terrestrial biodiversity and plant species, with no fatal flaws identified that would prevent project approval.

LIST OF STUDIES UNDERTAKEN RECOMMENDATIONS OF SPECIALIST REPORTS **SPECIALIST** REFERENCE TO **APPLICABLE** RECOMMENDATIONS THAT SECTION OF **REPORT** WHERE HAVE BEEN INCLUDED IN SPECIALIST **RECOMMENDATIONS** THE EIA REPORT **HAVE BEEN INCLUDED** (Mark with X if applicable)

The report provides several impact management actions to minimize environmental disturbance during construction and operation:

Vegetation Management:

Ensure strict controls to prevent the spread of alien or invasive species. Any alien plants identified on-site should be removed and managed in accordance with regulations, and no non-native plants should be introduced.

Erosion Control:

Erosion prevention measures by limiting disturbed areas, utilizing existing roads and pathways where possible, and monitoring for signs of erosion, especially in areas vulnerable to runoff should be implemented.

Waste and Pollution Control:

All staff should be educated in environmental protection measures, including proper handling of waste, avoiding littering, and managing potential pollution sources like chemical spills.

Indigenous Vegetation Preservation:

Avoid disturbing Any disturbance on indigenous vegetation outside the designated project footprint should be avoided and vehicle movement should be restricted to demarcated areas to prevent unnecessary habitat fragmentation.

Regular Monitoring:

Conduct ongoing monitoring for erosion and alien plant regrowth, with follow-up treatments as needed to maintain environmental integrity

LIST OF STUDIES UNDERTAKEN RECOMMENDATIONS OF SPECIALIST REPORTS **SPECIALIST** REFERENCE **APPLICABLE** TO RECOMMENDATIONS THAT SECTION OF REPORT WHERE HAVE BEEN INCLUDED IN **SPECIALIST** RECOMMENDATIONS THE EIA REPORT HAVE BEEN INCLUDED (Mark with X if applicable)

Aquatic Biodiversity Impact Assessment (ABIA) & Hydrology Assessment (HA):

The proposed project does require a Water Use Authorisation in terms of Section 39 of the National Water Act, 1998 (Act No 36 of 1998). As per the Risk Matrix Assessment (please see Appendix M1). The assessment process indicated low-risk impacts, it's crucial to note that it was conducted without on-site verification. Given the potential for unforeseen ecological consequences, particularly regarding vegetation disturbance, water quality degradation, and sediment runoff, a cautious approach is necessary.

Although the project may qualify for General Authorisation, it is imperative to implement robust mitigation measures and consider additional on-site verification to minimize environmental impact and ensure sustainable development. A non-prioritised man-made wetland is located within 500m of the site. This wetland appears to be a small dam system considering the surrounding landscape characteristics, it is possible that the wetland system could extend into the site footprint. Although the extensive history of agricultural farming on the site would suggest that the wetland unit is likely to be highly degraded. Any water required for the implementation of the project will be source and transported to site. Water required for the implementation of the project will be sourced from an authorised source and transported to site. The use of potable water for dust suppression should be avoided which necessitates a water use license application in terms of Section 21 of the NWA, 1998. Water required for the implementation of the project will be sourced from an authorised source and transported to site.

Noise Impact Assessment (NIA):

The mining permit application is for a borrow pit that will be mined by direction excavation only. Mining does not necessitate blasting or excessive processing of the material once mined. Mining will be conducted during normal working hours and will not be within proximity to any sensitive receptors such as tourism facilities, farmhouses etc. The mining area is also directly adjacent to the access road and therefore not in a pristine environment. Therefore, the potential impact on the noise ambiance of the receiving environment is expected to be of very low significance. Due to the small scale of the proposed operation and its location in an already compromised environment a NIA is not deemed applicable.

The potential impact on the noise ambiance of the receiving environment is expected to be of low significance due to the location of the proposed mining area being far away from residential dwellings. Due to the small scale of the operation a NIA is not deemed applicable.

Radioactivity Impact Assessment

A radioactivity impact assessment is not deemed necessary for the proposed borrow pit, as the mine will not store any chemicals on site, perform activities of radioactive nature or generate hazardous waste of radioactive nature.

LIST OF STUDIES UNDERTAKEN RECOMMENDATIONS OF SPECIALIST REPORTS **SPECIALIST** REFERENCE TO **APPLICABLE** RECOMMENDATIONS THAT SECTION OF **REPORT** WHERE HAVE BEEN INCLUDED IN SPECIALIST RECOMMENDATIONS THE EIA REPORT **HAVE BEEN INCLUDED** (Mark with X if applicable)

Traffic Impact Assessment (TIA):

Material from the proposed borrow pit will be used for construction industry in the vicinity by providing material to the Berg and Zen Wind Farm projects and other related and non-related projects in the area. Therefore, access to the borrow pit will be along the existing road that has formal access onto the R44. The operation will be temporary as part of construction in the area. Therefore, a TIA is not deemed necessary.

Geotechnical Assessment:

No reason for a geotechnical assessment could be identified as no permanent infrastructure will be established at the proposed mining area.

Socio-economic Assessment (SEA):

The material to be sourced from the mining area will be used for the Berg and Zen Wind Farm projects and other related and non-related projects in the area, directly and indirectly creating jobs and resulting in a boost to the local economy. The proposed borrow pit, being close to the Berg and Zen Wind Farm projects, will result in less environmental impacts due to reduced distances for hauling material thereby resulting in reduced CO2 emissions, reduced dust, less impact on the condition of roads and reduced safety risk. road that directly borders the site. Should any additional workers be required on this mining activity they will be sourced from the local community. Workers will daily be transported to the site. The establishment of the mining area on the farm will supply much needed material Berg and Zen Wind Farm projects that is of national importance and is ideally located within direct proximity to the construction works. The landowner agrees with the application and the proposed project will assist the property owner in the diversification of his income. Considering this and the small scale of the project a SEA is not deemed applicable to this project.

I) Environmental impact statement

i) Summary of the key findings of the environmental impact assessment;

The key findings of the environmental impact assessment entail the following:

Project Proposal

The Applicant, Power Construction (Pty) Ltd, applied for environmental authorisation (EA) and a mining permit to mine silty sand and quartzitic sandstone pebbles on a portion of portion 2 of the farm Bonne Esperance 83, Tulbagh, Western Cape Province. The material will be loaded and hauled to the crushing plant where it will be screened to various sized stockpiles. The silty sand and quartzitic sandstone pebbles will be stockpiled until it is transported from site using tipper trucks. All mining related activities will be contained within the approved mining permit boundaries. The proposed mining area is approximately 5 ha in extent and the applicant, intents to win material from the area for at least 2 years with a possible extension of another 3 years. The silty sand and quartzitic sandstone pebbles to be removed from the borrow pit will be used for construction industry in the vicinity by providing material to the Berg and Zen Wind Farm projects and other related and non-related projects in the area. The proposed borrow pit will therefore contribute to the upgrading / maintenance of infrastructure and building contracts in and around the Gouda / Tulbagh area.

Topography

The area surrounding Gouda predominantly consists of low-lying, gently undulating plains which are utilized extensively for agriculture, especially for grain farming and vineyards. These plains are bordered by steep, rugged mountains that rise dramatically from the valley floor, creating a picturesque contrast and adding to the area's scenic value. The topography is also shaped by the Berg River, which flows northward and provides an essential water source, supporting both agricultural and ecological needs in the region.

The site lies at an elevation of approximately 100 meters above sea level. This elevation places it within the relatively low-lying Breede River Valley, which is bordered by dramatic mountainous terrain that influences the region's microclimates and landscape. The valley itself is characterized by flat to gently rolling plains, ideal for agriculture, with fertile soils supporting extensive grain farming and vineyards.

Visual Characteristics

The viewshed analysis indicated that the proposed mining operation for silty sand and quartzitic sandstone pebbles will have a low visual impact. Although the mining area will be visible from the public road (R44), approximately 2.5 km away, the temporary nature and small scale of the excavation activities mean that the impact will be minimal. The mining will involve equipment similar to that used in farming operations, further blending into the agricultural landscape. Following successful rehabilitation of the site upon closure of the mine, no lasting visual impact is anticipated.

Air and Noise Quality

The proposed activity will contribute the emissions mechanical mining equipment to the receiving environment for the duration of the operational phase. Should the permit holder implement the mitigation measures proposed in this document and the EMPR the impact on the air quality of the surrounding environment is deemed to be of low significance and compatible with the current land use. The potential impact on the noise ambiance of the receiving environment is expected to be of low significance and representative of the traffic of the surrounding area.

Geology and Soil

The geological profile of the site primarily consists of phyllite shale, schist, and greywacke of the Porterville Formation within the Malmesbury Group, with certain areas overlain by alluvial deposits and terrace gravels. The soil is moderately deep with a medium texture, featuring Kransfontein 2210 soils that exhibit underlying wetness. These soils are classified between low to moderate (4) and moderate to high (6) on the soil capability scale, with a medium-high potential score of 6 on the 10-point system used by Western Cape soil scientists. Despite the moderate-to-high classification, the soils have limitations, particularly a high stone content that results in low water-holding capacity, potentially affecting crop production during dry periods.

According to the Agriculture Assessment Report (Appendix M), from an agricultural perspective, it is recommended that comprehensive rehabilitation and soil management practices are implemented to mitigate any loss in productivity. These steps include:

Drainage and Erosion Control:

Ensure proper drainage to avoid waterlogging and reduce erosion risks by contouring the mined area to blend with surrounding terrain.

Vegetation Restoration:

Re-establish vegetation on rehabilitated land to prevent soil erosion and support soil health, potentially using cover crops to enhance organic matter and structure.

Monitoring and Maintenance:

Regularly monitor soil quality, vegetation growth, and drainage functionality, adjusting practices as needed to maintain long-term agricultural viability.

By following these steps, the site can be restored to support viable crop production, ensuring its continued contribution to agricultural productivity and national food security. Therefore, from an agricultural impact point of view, it is recommended that the development be approved.

Mining, Biodiversity and Groundcover

As per the Agriculture Assessment Report (Appendix M), the region's ground cover includes annual crops, with some surrounding areas utilizing irrigation where available. The site is situated within a Protected Agricultural Area (PAA), designated as Category B, rain-fed, highlighting its importance for sustainable crop production and food security. While the agricultural potential is high, the ground cover in the area also faces challenges from seasonal changes, erosion risks, and invasive species, which could impact the overall productivity if not managed effectively. The primary impact of the mining activities on vegetation and groundcover includes the temporary removal of existing crops and disturbance of the soil structure, which is essential for crop productivity. During mining operations, all groundcover on the site will be cleared, affecting the local agricultural landscape temporarily. Without careful rehabilitation, this disturbance could lead to long-term degradation of the soil and groundcover, reducing the site's ability to support future crops and contributing to erosion. Given that the area is primarily used for crop production, the lack of native vegetation minimizes the ecological impact, though soil health remains critical for future agricultural viability.

It is proposed that should the Applicant implement the mitigation measures proposed in the EMPr the impact of the proposed activity on the vegetation and groundcover in general is deemed to be of low significance.

Fauna

Various small mammals and reptiles occur are likely to on the property. The fauna at the site will not be impacted by the proposed mining activities as they will be able to move away or through the site, without being harmed. Workers should be educated and managed to ensure that no fauna at the site is harmed. At this stage no resident protected or red data faunal species could be identified within the earmarked footprint. The study area falls over a property that is noted to be operational game farms, should this mining permit be granted farm owner will be consulted prior to commencement of any activities to ensure that safety of animals and workers. Workers will be informed and managed to ensure that no fauna at the site is harmed. No poaching or hunting of animals will be allowed. All construction vehicles must adhere to a low-speed limit (<40km/h) to avoid collisions with susceptible species such as snakes and tortoises. Trenches and deep excavations should not be left open for extended periods of time as fauna may fall in and become trapped in them. Trenches which are exposed should contain soil ramps allowing fauna to escape the trench.

Cultural and Heritage Environment

According to the Notice of Intent to Develop conducted by ASHA Consulting (Pty) Ltd,

Should the Applicant implement the mitigation measures proposed in the EMPr the impact of the proposed activity on the surrounding area in general is deemed to be of low significance. In light of this, a Heritage Impact Assessment was not deemed necessary by the heritage specialist.

Site Specific Infrastructure

No infrastructure has been established on the property that can be affected by the proposed development.

During the environmental impact assessment process, the feasibility of the proposed site was assessed to identify fatal flaws that are deemed as severe as to prevent the activity continuing or warrant a site or project alternative. The outcome of the assessment showed that should the mitigation measures and monitoring programmes

proposed in this document be implemented, no fatal flaws could be identified that prevents the activity continuing.

ii) Final Site Map

Provide a map at an appropriate scale which superimposes the proposed overall activity and its associated structure and infrastructure on the environmental sensitivities of the preferred site indicating any areas that should be avoided, including buffers. Attach as Appendix.

See the map indicating site activities attached as Appendix C.

iii) Summary of the positive and negative impacts and risks of the proposed activity and identified alternatives;

The positive impacts associated with the project include:

- Possible work opportunities to local residents.
- Return of the mining area to its previous state upon closure of the project; and
- Diversification of the land use of the property.

Table 23:Potential negative impacts with a low-medium or higher significance/risk.

	POTENTIAL IMPACT		SIGNIFICANCE (AFTER MITIGATION)
■ Visu	al intrusion because of site establishment.		Low-Medium
▶ Visu	al intrusion caused by mining activities		Low-Medium
	mpact could be identified other than the beacons being ide the boundaries of the approved mining area		Low-Medium
Alter	ration of the agricultural sense of place	I	Low – Medium
Loss	of agricultural land for duration of mining	B	Low – Medium
► Visu	al intrusion as a result of site establishment.		Low-Medium
▼ Visu	al intrusion caused by mining activities.		Low-Medium
	al intrusion as a result of excavation and from loading and cles transporting the material	•	Low-Medium
■ Unsa	afe working environment for employees		Low-Medium

	POTENTIAL IMPACT	SIGNIFICANCE (AFTER MITIGATION)
	Visual intrusion caused by construction of site access road	Low-Medium
•	Loss of stockpiled topsoil during construction of access road.	Low
	Loss of stockpiled topsoil during mining and stockpiling	Low
	Dust nuisance generated at the processing plant	Low-Medium
	Visual intrusion as a result of operation of the processing plant	Low - Medium
	Overloading of trucks impacting road infrastructure	Low – Medium
	Degradation of the access road	Low – Medium
•	Long-term habitat modification.	Low – Medium
	Increased risk of invasive species.	Low – Medium
	Impact on existing infrastructure as a direct result of the mining operation	Low – Medium

m) Proposed impact management objectives and the impact management outcomes for inclusion in the EMPr;

Based on the assessment and where applicable the recommendations from specialist reports, the recording of proposed impact management objectives, and the impact management outcomes for the development for inclusion in the EMPr as well as for inclusion as condition of authorisation.

Table 24: Proposed impact management objectives and the impact management outcomes for inclusion in the EMPR

MANAGEMENT OBJECTIVES	ROLE	MANAGEMENT ACTION	MANAGEMENT OUTCOME
TOPOGRAPHY Landscaping of Mining Area	Site Manager to ensure compliance with the guidelines as stipulated in the EMPR. Compliance to be monitored by the Environmental Control Officer.	Ensure that the post-mining landscape and blends with the surrounding nature. Design landforms to facilitate natural prevent water pooling or erosion. Facilitate Agricultural and Ecological Prepare the site for potential low-pote use or natural regrowth. Reintroduce vegetation that reflects if flora to promote biodiversity recovery. Control and Manage Erosion Implement grading, profiling, and measures to reduce erosion risks. Stabilize soil and control sediment rulareas.	al environment. water flow and al Restoration ntial agricultural ocal indigenous d scarification
		Redistribute Topsoil Strategically	

MANAGEMENT OBJECTIVES	ROLE	MANAGEMENT ACTION	MANAGEMENT OUTCOME
		Maximize the recovery and redistribution of available topsoil to support vegetation regrowth and ecosystem restoration.	
		Ensure Compliance with Regulatory Standards	
		Fulfil the DMRE's closure requirements, including the removal of mining equipment, stockpiles, and waste.	
		Align rehabilitation activities with section 44 of the Mineral and Petroleum Resources Development Act (MPRDA, 2002).	
		Monitor and Manage Invasive Species	
		Eradicate Category 1a and 1b invasive species as per NEM regulations throughout the rehabilitation process.	
		Ensure Progressive Rehabilitation	
		Conduct phased rehabilitation in sections of 1 to 1.5 hectares, enabling continuous oversight and adjustments to achieve closure objectives. On completion of operations, deal with all structures or objects in accordance with section 44 of the Mineral and Petroleum Resources Development Act, 2002 (Act 28 of 2002). On completion of mining operations, scarify the surface of all plant-, stockpiling-, and/or office areas, if compacted due to hauling and dumping operations,	
		to a depth of at least 200mm and graded it to an even	

MANAGEMENT OBJECTIVES	ROLE	MANAGEMENT ACTION	MANAGEMENT OUTCOME
		surface condition. Where applicable/possible return topsoil to its original depth over the area.	
VISUAL CHARACTERISTICS Visual mitigation	Site Manager to ensure compliance with the guidelines as stipulated in the EMPR. Compliance to be monitored by the Environmental Control Officer.	kept in good condition at all times. Store mining equipment in a dedicated area when not in use.	Minimise the impact of the mining operations on the visual characteristics of the receiving environment during the operational phase and minimise the residual impact after closure.
AIR AND NOISE QUALITY Dust Mitigation	Compliance to be monitored by the Environmental Control	 Control the liberation of dust into the surrounding environment by the use of; inter alia, water spraying and/or other dust-allaying agents. Ensure continuous assessment of all dust suppression equipment to confirm its effectiveness in addressing dust suppression. The use of non-potable water for dust suppression activities on internal roads and during mining activities is recommended, and the use of potable water must be strictly prohibited. Limit speed on the haul roads to 20 km/h and 40 km/h on the access road to prevent the generation of excess dust. Minimise areas devoid of vegetation, and only remove vegetation immediately prior to mining. Install water sprayers at the crusher plant to alleviate dust generation from the transfer points. 	Dust prevention measures are applied to minimise the impact.

MANAGEMENT OBJECTIVES	ROLE	MANAGEMENT ACTION	MANAGEMENT OUTCOME
		 Minimise fines, blowing from the drop end of the crusher plant by attaching strips of used conveyor belts to the conveyor's end. Weekly remove compacted dust from the crusher plant to eliminate the dust source. Flatten loads to prevent spillage during transportation on public roads. Consider weather conditions upon commencement of daily operations. Limit operations during very windy periods to reduce airborne dust and resulting impacts. Ensure dust generating activities comply with the National Dust Control Regulations, GN No R827 promulgated in terms of NEM: AQA, 2004 and ASTM D1739 (SANS 1137:2012). Implement best practice measures during the stripping of topsoil, excavation, and transporting of material from site to minimize potential dust impacts. 	
AIR AND NOISE QUALITY Noise Mitigation	Site Manager to ensure compliance with the guidelines as stipulated in the EMPR. Compliance to be monitored by the Environmental Control Officer.	 Ensure that employees and staff conduct themselves in an acceptable manner while on site. No loud music may be permitted at the mining area. Ensure that all project related vehicles are equipped with silencers and maintained in a road worthy condition in terms of the National Road Traffic Act, 1996. Contract a qualified occupational hygienist to quarterly monitor and report on the personal noise exposure of the employees working at the mine. Monitoring must be in accordance with SANS 10083:2004 (Edition 5) sampling method as well as NEM: AQA 2004, SANS 10103:2008. 	Prevent unnecessary noise to the environment by ensuring that noise from development activity is mitigated.

MANAGEMENT OBJECTIVES	ROLE	MANAGEMENT ACTION	MANAGEMENT OUTCOME
		Implement best practice measures to minimise potential noise impacts.	
GEOLOGY AND SOIL Topsoil Handling	Site Manager to ensure compliance with the guidelines as stipulated in the EMPR. Compliance to be monitored by the Environmental Control Officer.	The proposed mining site lacks significant topsoil, as it is characterized by a rocky terrain previously under cultivation for wheat. Due to the minimal natural topsoil layer, any rehabilitation efforts will not involve extensive topsoil replacement. Instead, rehabilitation will focus on redistributing whatever minimal soil material can be stripped during mining operations. This approach ensures that the disturbed areas are stabilized and prepared for future agricultural use or natural vegetation, while adhering to the limited soil resources available on-site. Therefore, any available topsoil should be managed as follows if practically possible: Carefully manage and conserve the topsoil throughout the stockpiling and rehabilitation process.	Adequate fertile topsoil is available to rehabilitate the mined area.
		 Ensure topsoil stripping, stockpiling and re-spreading is done in a systematic way. Plan mining in such a way that topsoil is stockpiled for the minimum possible time. Place the topsoil on a levelled area, within the mining footprint. Do not stockpile topsoil in undisturbed and inactive areas. Ensure that topsoil heaps do not exceed 1.5 m in order to preserve micro-organisms within the topsoil, which can be lost due to compaction and lack of oxygen. Keep temporary topsoil stockpiles free of invasive plant species. Vegetate the topsoil heaps to be stored longer than 6 months with an indigenous grass seed mix if vegetation does not naturally germinate within the first growth season. 	

MANAGEMENT OBJECTIVES	ROLE	MANAGEMENT ACTION	MANAGEMENT OUTCOME
		Divert storm- and runoff water around the stockpile area to prevent erosion. Spread the topsoil evenly, to a depth of 300 mm, over the rehabilitated area upon closure of the site. Strive to re-instate topsoil at a time of the year when vegetation cover can be established as quickly as possible afterwards, to that erosion of returned topsoil is minimized. The best time of year is at the end of the rainy season. Control run-off water with temporary banks, where necessary, to prevent accumulation of run-off causing down-slope erosion. Monitor the rehabilitated area for erosion, and appropriately stabilize if erosion do occur, for at least 12 months after reinstatement.	
HYDROLOGY Erosion Control and Storm Water Management	Site Manager to ensure compliance with the guidelines as stipulated in the EMPR. Compliance to be monitored by the Environmental Control Officer.		Impact on the environment caused by stormwater discharge is avoided and erosion is managed.
TERRESTRIAL BIODIVERSITY, CONSERVATION AREAS AND GROUNDCOVER Management of vegetation removal.	Site Manager to ensure compliance with the guidelines as stipulated in the EMPR. Compliance to be monitored by the Environmental Control Officer.	The mining boundaries must be clearly demarcated, and all operations must be contained to the approved mining area. The area outside the mining boundaries must be declared a no-go area, and all staff must be educated accordingly. Blanket clearing of vegetation must be limited to the proposed footprint and associated infrastructure. No	Vegetation clearing is restricted to the authorised development footprint of the mine.

MANAGEMENT OBJECTIVES	ROLE	MANAGEMENT ACTION	MANAGEMENT OUTCOME
		clearing outside of the minimum required footprint to take place.	
		Clearing of vegetation should be minimized and avoided where possible.	
		Areas of indigenous vegetation, even secondary communities outside of the direct project footprint, should under no circumstances be fragmented or disturbed further.	
		The appointed ECO must provide supervision and oversight of vegetation clearing activities and other activities which may cause damage to the environment, especially during the site establishment phase, when the majority of vegetation clearing is taking place.	
		All vehicles must remain on demarcated roads and no unnecessary driving in the veld outside these areas may be allowed.	
		No plant species, whether native or exotic, should be brought into, ore removed from, the project area, to prevent the spread of exotic or invasive species or the illegal collection of plants.	
		No plants may be translocated or otherwise uprooted or disturbed for rehabilitation or other purposes without express permission from the ECO and without the relevant permits.	
		No fires must be allowed on-site.	

MANAGEMENT OBJECTIVES	ROLE	MANAGEMENT ACTION	MANAGEMENT OUTCOME
TERRESTRIAL BIODIVERSITY, CONSERVATION AREAS AND GROUNDCOVER Management of invasive plant species.	Site Manager to ensure compliance with the guidelines as stipulated in the EMPR. Compliance to be monitored by the Environmental Control Officer.	plan to control all invasive plant species on site in terms of NEM:BA, 2004 and CARA, 1983. Do weed/alien ongoing clearing on throughout the life of the mining activities.	Mining area is kept free of invasive plant species.
FAUNA Protection of fauna	Site Manager to ensure compliance with the guidelines as stipulated in the EMPR. Compliance to be monitored by the Environmental Control Officer.	activities should be removed to a safe location by a site manager.	Disturbance to fauna is minimised.

MANAGEMENT OBJECTIVES	ROLE	MANAGEMENT ACTION	MANAGEMENT OUTCOME
		should adhere to a low-speed limit (40 km/h) to avoid collisions with susceptible species. Construction vehicles must be limited to a minimal footprint on site (no movement outside of the earmarked footprint). All personnel must undergo environmental induction regarding fauna management and in particular awareness about not harming or collecting species such as snakes, tortoises and owls which are often persecuted out of superstition. Workers must be instructed to report any animals that may be trapped in the working area. Schedule activities and operations during least sensitive periods, to avoid migration, nesting, and breeding seasons. Ensure that cables and connections are insulated successfully to reduce electrocution risk. Use environmentally friendly chemical products. No litter, food or other foreign material may be thrown or left around the site.	
CULTURAL AND HERITAGE ENVIRONMENT Archaeological, heritage and palaeontological aspects.	Site Manager to ensure compliance with the guidelines as stipulated in the EMPR. Compliance to be monitored by the Environmental Control Officer.		Impact to cultural/heritage resources is avoided or at least minimised.

MANAGEMENT OBJECTIVES	ROLE	MANAGEMENT ACTION	MANAGEMENT OUTCOME
		work must in the vicinity must cease immediately, the remains must be left in situ but made secure and the project archaeologist and HWC must be notified immediately to decide about how to deal with the remains. All mining must be confined to the development footprint area. If during the pre-construction phase, construction, operations or closure phases of this project, any person employed by the developer, one of its subsidiaries, contractors and subcontractors, or service provider, finds any artefact of cultural significance or heritage site, this person must cease work at the site of the find and report this find to their immediate supervisor, and through their supervisor to the senior on-site manager. It is the responsibility of the senior on-site Manager to make an initial assessment of the extent of the find and confirm the extent of the work stoppage in that area. The senior on-site Manager must inform the ECO of the chance find and its immediate impact on operations. The ECO must then contact a professional archaeologist for an assessment of the finds who must notify the HWC. According to the Heritage Specialist, a Heritage Impact Assessment was not deemed necessary (please see Appendix M).	
LAND USE Loss of agricultural land for duration of mining.	Site Manager to ensure compliance with the guidelines as stipulated in the EMPR.	Smooth and contour the soil to prevent water ponding and enhance drainage, which will support future crop growth.	Mining has the least possible impact on the operation of the property.

MANAGEMENT OBJECTIVES	ROLE	MANAGEMENT ACTION	MANAGEMENT OUTCOME
	Compliance to be monitored by the Environmental Control Officer.	 Implement erosion control strategies during and after mining to preserve soil quality and prevent runoff that could impact surrounding fields. Following the completion of mining, replant crops or groundcover promptly to stabilize the soil, restore agricultural productivity, and maintain the visual landscape consistent with the surrounding farmland. 	
EXISTING INFRASTRUCTURE Management of the access road.	Site Manager to ensure compliance with the guidelines as stipulated in the EMPR. Compliance to be monitored by the Environmental Control Officer.	erosion. Restrict vehicular movement to the existing access road to prevent crisscrossing of tracks through undisturbed and inactive areas.	The access road remains accessible to the landowner and lawful occupiers during the operational phase, and upon closure, the road is returned in a better, or at least the same state as received by the permit holder.
GENERAL Waste management	Site Manager to ensure compliance with the guidelines as stipulated in the EMPR. Compliance to be monitored by the Environmental Control Officer.	Ensure regular vehicle maintenance, repairs and services only take place at the workshop and service area. Ensure drip trays are present if emergency repairs are needed on equipment not able to move to the workshop. Dispose all waste products in a closed container/bin to be removed from the emergency service area (same day) to the workshop to ensure proper disposal. Treat this as hazardous waste and dispose of it at a registered hazardous waste handling facility, alternatively arrange collection by a registered	Wastes are appropriately handled and safely disposed of at recognised waste facilities.

MANAGEMENT OBJECTIVES	ROLE	MANAGEMENT ACTION	MANAGEMENT OUTCOME
		hazardous waste handling contractor. File safe disposal certificates for auditing purposes. If a diesel bowser is used on site, always equip it with a drip tray. Use drip trays during each and every refuelling event. The nozzle of the bowser needs to rest in a sleeve to prevent dripping after refuelling. Ensure drip trays are cleaned after each use. Do not allow dirty drip trays to be used on site. Dispose of dirty rags used to clean the drip trays as hazardous waste into a designated bin at the workshop, where it is incorporated into the hazardous waste removal system. Collect any effluents containing oil, grease or other industrial substances in a suitable receptacle and remove it from the site, either for resale or for appropriate disposal at a recognized facility. File proof. Obtain an oil spill kit and train the employees in the emergency procedures to follow when a spill occurs as well as the application of the spill kit. Clean spills immediately, within two hours of occurrence, to the satisfaction of the Regional Manager (DMRE) by removing the spillage together with the polluted soil and containing it in a designated hazardous waste bin until it is disposed of at a recognised facility. File proof. Ensure suitable covered receptacles are always available and conveniently placed for the disposal of general waste. Store non-biodegradable refuse such as glass bottles, plastic bags, metal scrap, etc., in a container with a closable lid at a collecting point to be collected at least	

MANAGEMENT OBJECTIVES	ROLE	MANAGEMENT ACTION	MANAGEMENT OUTCOME
		once a month and disposed of at a recognized landfill site. Take specific precautions to prevent refuse from being dumped on or in the vicinity of the mine area. File proof of disposal. Handle biodegradable refuse as indicated above. Encourage re-use or recycling of waste products. Separate bins for paper, plastics, metals and glass at the source (office, workshop, and processing areas) for recycling purposes should be provided. Do not bury or burn waste on the site. Provide ablution facilities in the form of a chemical toilet/s. Anchor the chemical toilets (to prevent blowing/falling over) and arrange that it is serviced at least once a week for the duration of the mining activities by a registered liquid waste handling contractor. File the safe disposal certificates. Ensure that the use of any temporary, chemical toilet facilities do not cause any pollution to water sources or pose a health hazard. In addition, ensure that no form of secondary pollution arise from the disposal of refuse or sewage from the temporary, chemical toilets. Address any pollution problems arising from the above immediately. Do not discharge water containing waste into the natural environment. Implement measures to contain the wastewater and safely dispose thereof. Report any significant spillage of chemicals, fuels etc. during the lifespan of the mining activities to the Department of Water and Sanitation and other relevant authorities.	

MANAGEMENT OBJECTIVES	ROLE	MANAGEMENT ACTION	MANAGEMENT OUTCOME
		Implement the use of waste registers to keep record of the waste generated and removed from the mining area.	
GENERAL Storage/handling of hazardous substances/chemicals.	Site Manager to ensure compliance with the guidelines as stipulated in the EMPR. Compliance to be monitored by the Environmental Control Officer.	Place chemical storage areas on level ground to prevent offsite migration of any spilled product. Ensure that the floor of the storage area is impermeable to prevent seepage of spilled products into the ground or ground water. Control access to the chemicals/substances and implement a notification system of an appropriate staff member. Ensure that the storage area is out of the 1:100-year floodline or further than 100 m from the edge of a watercourse, whichever is greatest. Maintain a Hazardous Substances Register and keep Safety Data Sheets (SDS) current for all chemicals used on site. Ensure any fuel/used oil tanks have secondary containment in the form of an impermeable bund wall and base within which the tanks sit, raised above the floor, on plinths. Check that the bund capacity is sufficient to contain 110% of the tank's maximum capacity. Ensure that the distance and height of the bund wall relative to that of the tank is taken into consideration to ensure that any spillage does not	The chemical/hazardous substances used on site are stored according to specifications without contaminating the receiving environment.
		result in hydrocarbons/other substances spouting beyond the confines of the bund. Establish a formal inspection routine to check all equipment in the bund area, as well as the bund area itself for malfunctions or leakages. Inspect the bund area at least weekly and remove any accumulated	

MANAGEMENT OBJECTIVES	ROLE	MANAGEMENT ACTION	MANAGEMENT OUTCOME
		rainwater and hand it as contaminated water. Check all valves and outlets to ensure that its intact and closed securely. Ensure that the bund base slope towards an oil sump of sufficient size. Do not allow contaminated water to mix with clean water and contain it until it is collected by a registered hazardous waste handling contractor or disposed of at a registered hazardous waste handling facility. Use drip trays under all stationary equipment or vehicles. Place used drip trays within a bunded area and do not store on the bare soil. Discard the wastewater originating from the cleaning of drip trays into the oil sump.	
GENERAL Management of health and safety risks	Site Manager to ensure compliance with the guidelines as stipulated in the EMPR. Compliance to be monitored by the Environmental Control Officer.	as required by law. Locate sanitary facilities within 100 m from any point of work.	Employees work in a healthy and safe environment.

n) Aspects for inclusion as conditions of Authorisation.

Any aspects which must be made conditions of the Environmental Authorisation

The management objectives listed in this report under *Part A(1)(m) Proposed impact* management objectives and the impact management outcomes for inclusion in the *EMPR* above should be considered for inclusion in the environmental authorisation.

o) Description of any assumptions, uncertainties and gaps in knowledge.

(Which relate to the assessment and mitigation measures proposed)

The assumptions made in this document which relate to the assessment and mitigation measures proposed, stem from site specific information gathered from site inspections, desktop studies as well as the specialist study. No uncertainty regarding the proposed project or the receiving environment could be identified.

p) Reasoned opinion as to whether the proposed activity should or should not be authorised

i) Reasons why the activity should be authorised or not.

Should the mitigation measures and monitoring programmes proposed in this document be implemented on site, no fatal flaws could be identified that were deemed as severe as to prevent the activity continuing.

ii) Conditions that must be included in the authorisation

The management objectives listed in this report under $Part\ A(1)(m)$ Proposed impact management objectives and the impact management outcomes for inclusion in the EMPR should be considered for inclusion in the environmental authorisation.

q) Period for which the Environmental Authorisation is required.

The Applicant requests the Environmental Authorisation to be valid for a five-year period to correspond with the validity of the mining permit.

r) Undertaking

Confirm that the undertaking required to meet the requirements of this section is provided at the end of the EMPr and is applicable to both the Basic assessment report and the Environmental Management Programme report.

The undertaking required to meet the requirements of this section is provided at the end of the EMPR and is applicable to both the Basic Assessment Report and the Environmental Management Programme report.

s) Financial Provision

State the amount that is required to both manage and rehabilitate the environment in respect of rehabilitation.

i) Explain how the aforesaid amount was derived

The annual amount required to manage and rehabilitate the environment was estimated to be R 585 760. Please see the explanation as to how this amount was derived at attached as Appendix H – Financial and Technical Competence Report. The amount of R585,760 represents the annual cost required to manage and rehabilitate the environment as part of ongoing environmental management activities during the project lifecycle. This calculation is detailed in the Financial and Technical Competence Report (Appendix H).

ii) Confirm that this amount can be provided from operating expenditure.

(Confirm that the amount is anticipated to be an operating cost and is provided for as such in the Mining Work Programme, Financial and Technical Competence Report or Prospecting Work Programme as the case may be).

Power Construction (Pty) Ltd will be responsible for the financial and technical aspects of the proposed mining project. The operating expenditure is provided for as such in the Financial and Technical Competence Report attached as Appendix H to this report.

t) Specific Information required by the competent Authority

i) Compliance with the provisions of sections 24(4)(a) and (b) read with section 24 (3)(a) and (7) of the National Environmental Management Act (Act 107 of 1998). The EIA report must include the: -

(1) Impact on the socio-economic conditions of any directly affected person.

(Provide the results of investigation, assessment, and evaluation of the impact of the mining, bulk sampling or alluvial diamond prospecting on any directly affected person including the landowner, lawful occupier, or, where applicable, potential beneficiaries of any land restitution claim, attach the investigation report as an Appendix)

The following potential impacts were identified that may impact on socio-economic conditions of directly affected persons:

Visual intrusion associated with the proposed mining activities:

The viewshed analysis indicated that the proposed mining operation for silty sand and quartzitic sandstone pebbles will have a low visual impact. Although the mining area will be visible from the public road (R44), approximately 2.5 km away, the temporary nature and small scale of the excavation activities mean that the impact will be minimal. The mining will involve equipment similar to that used in farming operations, further blending into the agricultural

landscape. Following successful rehabilitation of the site upon closure of the mine, no lasting visual impact is anticipated.

Dust nuisance caused as a result of the proposed mining activities:

The proposed activity will contribute the emissions mechanical mining equipment to the receiving environment for the duration of the operational phase. Should the permit holder implement the mitigation measures proposed in this document and the EMPR the impact on the air quality of the surrounding environment is deemed to be of low significance and compatible with the current land use.

Noise nuisance as a result of mining activities:

The potential impact on the noise ambiance of the receiving environment is expected to be of low significance and representative of the traffic of the surrounding area. The distance of the proposed mining area from residential infrastructure further lessens the potential noise impact.

Employment opportunities and socio-economic impact:

The proposed labour component of the activity will be five or six employees. The operation will contribute to the local economy in the area, both directly and through the multiplier effect that its continued presence will create.

Equipment and supplies will be purchased locally, and wages are spent at local businesses, generating both jobs and income in the area. Although the employees are not resident on the site, they will be from the surrounding community.

Compliance Management:

Should the MP application be approved, compliance with the mitigation measures and conditions approved as part of the EMPR and the Environmental Authorisation (EA) will be compulsory to the Permit Holder as both the EMPR and EA are legally binding documents. In terms of Section 34 of the NEMA EIA Regulations, 2014 (as amended 2017) the holder of an EA must: "(a) ensure that the compliance with the conditions of the environmental authorisation and the EMPR, and where applicable the closure plan, I audited; and (b) submit an environmental audit report to the relevant competent authority". The regulations further stipulate that the environmental audit report (EAR) must be prepared by an independent person with the relevant environmental auditing expertise; provide verifiable findings on the level of performance against and compliance

with the provisions of the requisite EA, EMP and Closure Plan, and the ability of the measures contained in the EMPR and Closure Plan to sufficiently provide for the avoidance, management and mitigation of environmental impacts associated with the undertaking. Within 7 days of the date of submission of an EAR to the competent authority (DMRE) the holder of the EA must notify all potential and registered I&AP's of the submission of that report and make such report immediately available to anyone on request, and on a publicly accessible website.

(2) Impact on any national estate referred to in section 3(2) of the National Heritage Resources Act.

(Provide the results of investigation, assessment, and evaluation of the impact of the mining, bulk sampling or alluvial diamond prospecting on any national estate referred to in section 3(2) of the National Heritage Resources Act, 1999 (Act No 25 of 1999) with the exception of the national estate contemplated in section 3(2)(i)(vi) and (vii) of the Act, attach the investigation report as Appendix 2.19.2 and confirm that the applicable mitigation is reflected in 2.5.3; 2.11.6 and 2.12 herein).

The proposed mining and bulk sampling activities at Portion 2 of the farm Bonne Esperance 83, within the Tulbagh District of the Western Cape, have been evaluated under the National Heritage Resources Act (NHRA), Section 3(2). The site encompasses elements of the national estate, such as landscapes, archaeological, and palaeontological resources. Key findings indicate no significant impact on the historical core of Saron, located over 4 kilometres away, or on visually significant natural landscapes due to the temporary and small-scale nature of the project. Archaeological assessments revealed a sparse presence of Early Stone Age artifacts, with no significant density to warrant further mitigation. Palaeontological investigations confirmed the absence of fossil preservation potential in the targeted Quaternary sands and gravels. Based on these assessments, the proposed development is unlikely to adversely affect any national estate resources. Mitigation measures for minor impacts are incorporated into the Heritage Impact Assessment (HIA) attached as appendix M3 - Notice of Intent to Develop conducted by ASHA Consulting (Pty) Ltd.

u) Other matters required in terms of section 24(4)(a) and (b) of the Act.

(the EAP managing the application must provide the competent authority with detailed, written proof of an investigation as required by section 24(4)(b)(i) of the Act and motivation if no reasonable or feasible alternatives, as contemplated in sub-regulation 22(2)(h), exist. The EAP must attach such motivation as Appendix 4)

The decision to pursue Site Alternative 1 (S1) on Portion 2 of the farm Bonne Esperance 83 as the preferred location for the proposed mining operation was driven by both environmental and practical considerations. S1's selection offers an optimal balance

between resource availability and minimal disruption to surrounding land uses, underscoring its status as the most suitable option. The area, located on a currently inactive portion of farmland in Tulbagh, Western Cape, has been chosen for its naturally concentrated deposits of high-quality silty sand and quartzitic sandstone pebbles, critical to the project's success.

Alternative sites on the farm were carefully evaluated, but environmental and agricultural factors made them less feasible. Specifically, these alternatives include areas supporting sensitive renosterveld vegetation or those with higher agricultural potential, making them ecologically and economically inappropriate for mining activities. Additionally, these areas lack the concentrated, high-quality mineral resources required, reaffirming S1 as the only viable option.

An alternative layout, Site Alternative 2 (S2), was also explored but found unsuitable. S2 posed increased environmental risks, with higher potential for disturbances and insufficient mineral quality and quantity to support the project's objectives. While technically feasible, the development of S2 would lead to significant ecological disruption without providing substantial benefits over S1, thus rendering it impractical.

The chosen mining method—utilizing earth-moving equipment to excavate, load, and transport materials—is compatible with S1's landscape and resource composition. Since S1 is already used for wheat farming and occasional cattle grazing, the proposed activity allows for minimal interference with these current land uses while effectively utilizing the site's natural resources. Alternative designs and layouts for the borrow pit were reviewed, but none proved as viable, either due to inadequate resource concentration or incompatibility with the project's requirements.

In conclusion, Site Alternative 1 was selected as the preferred location for its ability to provide the necessary materials while balancing environmental and agricultural concerns. This choice ensures a sustainable approach to mining on the property, meeting the project's needs with minimal impact on surrounding areas.

The silty sand and quartzitic sandstone pebbles to be removed from the borrow pit will be used for construction industry in the vicinity by providing material to the Berg and Zen Wind Farm projects and other related and non-related projects in the area. The proposed borrow pit will therefore contribute to the upgrading / maintenance of infrastructure and building contracts in and around the Gouda / Tulbagh area, if however, the no-go alternative is implemented the Applicant could not utilise the mineral resource on this property and the

construction industry of Gouda / Tulbagh area will not benefit from diversification of the mineral sources which will escalating product costs.

PART B

ENVIRONMENTAL MANAGEMENT PROGRAMME REPORT

1. DRAFT ENVIRONMENTAL MANAGEMENT PROGRAMME.

a) Details of the EAP,

(Confirm that the requirements for the provision of the details and expertise of the EAP are already included in Part A, section 1(a) herein as required).

The details and expertise of Sonette Smit of Greenmined Environmental that acts as EAP on this project has been included in Part A Section 1(a) as well as Appendix K as required.

b) Description of the Aspects of the Activity

(Confirm that the requirements to describe the aspects of the activity that are covered by the draft environmental management programme is already included in PART A, section (1)(h) herein as required).

The aspects of the activity that are covered by the draft environmental management programme has been described and included in Part A, section (1)(h).

c) Composite Map

(Provide a map (Attached as an Appendix) at an appropriate scale which superimposes the proposed activity, its associated structures, and infrastructure on the environmental sensitivities of the preferred site, indicating any areas that any areas that should be avoided, including buffers)

As mentioned under Part A, section (1)(I)(ii) this map has been compiled and is attached as Appendix C to this document.

d) Description of impact management objectives including management statements

i) Determination of closure objectives.

(Ensure that the closure objectives are informed by the type of environment described in 2.4 herein)

The decommissioning phase will focus on restoring the 5-hectare borrow pit progressively, with rehabilitation occurring in sections of 1 to 1.5 hectares as mining proceeds. The primary closure objective is to render the site safe and suitable for agricultural use. With no buildings or infrastructure requiring demolition, rehabilitation will concentrate on stabilizing the landform and ensuring adequate drainage. The existing access road will be adapted as a drainage pathway to prevent water accumulation within the excavation area, guiding water flow naturally according to the surrounding topography.

In accordance with the DMRE's minimum closure objectives, the decommissioning will also involve clearing the processing area, removing stockpiled materials, site

infrastructure, and equipment, and landscaping the disturbed areas. Since restoring the borrow pit to its original topography with fill material is impractical, the rehabilitation plan is to create a modest landscape feature. Unlike quarry benching, which is unnecessary in a borrow pit, the area will be contoured to blend with the natural landscape. Due to the limited topsoil, rehabilitation will prioritize redistribution of any available soil material. (see Appendix L for the Closure Plan).

The decommissioning activities will therefore consist of the following:

- Sloping and landscaping the borrow pit;
- Removing all stockpiled material (which will not be further required by the landowner);
- Removing all mining machinery and equipment from site;
- Landscaping all disturbed areas and replacing the topsoil (available soil) and
- Controlling/monitoring the invasive plant species.

The future land use of the proposed area will revert back to its previous state. The current state of the area is inactive previously used for agriculture (wheat fields / cattle grazing).

The applicant will comply with the minimum closure objectives as prescribed by the DMRE and detailed below:

Rehabilitation of the excavated area:

Rehabilitation of the proposed mining site will prioritize stabilizing and preparing disturbed areas for potential agricultural use or natural regrowth, considering the minimal topsoil available. Key elements of this plan are as follows:

Rehabilitation Process:

The operation will proceed in staged sections of approximately 1–1.5 hectares, with each section undergoing rehabilitation immediately after completion of mining activities in that area. Earthmoving equipment will handle in-situ material during operations, ensuring that disturbed areas are minimized. Given the rocky, low-topsoil nature of the site, topsoil recovery will be limited to stripping whatever minimal soil can be recovered from the rocky terrain. This soil will be stockpiled temporarily for later redistribution.

Topsoil Redistribution:

Although the site lacks substantial topsoil, any minimal amount of soil material recovered will be returned to its original depth after profiling the excavated areas with acceptable contours and erosion control measures. This redistribution will help stabilize the soil, reduce erosion, and foster natural regrowth or future agricultural use.

Erosion Control and Profiling:

Excavated areas will be contoured and graded to prevent erosion and promote natural water flow. These erosion control measures will also help prevent sediment runoff into nearby areas and support the overall stability of the rehabilitated sections.

Waste Management:

No waste material will be allowed to be deposited within the excavated areas. This will help maintain the integrity of the rehabilitated landscape and prevent any contamination that could hinder vegetation growth or future agricultural use.

Future Land Use Preparation:

This rehabilitation approach is tailored to prepare the land for either future agricultural use or natural regrowth, aligning with the site's existing land use and minimal soil resources. By focusing on stabilization and basic soil restoration, the site will be left in a condition that allows for flexible land use options post-rehabilitation.

This staged approach will ensure that each section is rehabilitated to acceptable standards before moving on to the next, facilitating a controlled, orderly rehabilitation process with ongoing oversight and soil management as required.

Rehabilitation of plant, office, and service areas:

Stockpiles must be removed during the decommissioning phase, the area ripped, and the topsoil (available soil as described above) returned to its original depth to provide a growth medium.

On completion of operations, all structures or objects shall be dealt with in accordance with section 44 of the Mineral and Petroleum Resources Development Act, 2002 (Act 28 of 2002):

- Where sites have been rendered devoid of vegetation/grass or where soils have been compacted owing to traffic, the surface shall be scarified or ripped.
- The site shall be seeded with a vegetation seed mix adapted to reflect the local indigenous flora (not applicable to this application).

Photographs of the plant, office and service areas, before and during the mining operation and after rehabilitation, shall be taken at selected fixed points and kept on record for the information of the DMRE Regional Manager.

On completion of mining operations, the surface of these areas, if compacted due to hauling and dumping operations, shall be scarified to a depth of at least 200mm and graded to an even surface condition.

If a reasonable assessment indicates that the re-establishment of vegetation is unacceptably slow, the DMRE Regional Manager may require that the soil be analysed and any deleterious effects on the soil arising from the mining operation be corrected and the area be seeded with a seed mix to his or her specification.

Final rehabilitation:

Rehabilitation of the surface area shall entail landscaping, levelling, top dressing, land preparation.

All mining equipment, and other items used during the mining period must be removed from the site (section 44 of the MPRDA).

Waste material of any description, including receptacles, scrap, rubble, and tyres, must be removed entirely from the mining area, and disposed of at a recognized landfill facility. It will not be permitted to be buried or burned on the site.

The management of invasive plant species must be done in a sporadic manner during the life of the mining activities. Species regarded as Category 1a and 1b invasive species in terms of NEM:BA (National Environmental Management: Biodiversity Act 10 of 2004 and regulations applicable thereto) will be eradicated from the site.

Final rehabilitation shall be completed within a period specified by the Regional Manager.

Once the mining area was rehabilitated the permit holder is required to submit a closure application to the Department of Mineral Resources and Energy in accordance with section 43(4) of the MPRDA, 2002 that states: "An application for a closure certificate must be made to the Regional Manager in whose region the land in question is situated within 180 days of the occurrence of the lapsing, abandonment, cancellation, cessation, relinquishment or completion contemplated in subsection (3) and must be accompanied by the prescribed environmental risk report". The Closure Application will be submitted in terms of Regulation 62 of the MPRDA, 2002, and Government Notice 940 of NEMA, 1998 (as amended).

ii) Volume and rate of water use required for the operation

As no washing is proposed for this project, the applicant will exclusively use water for dust suppression purposes on the access road when needed. Approximately 90 000 litre water/day will be needed during the dry months. The water will be sources from an authorised source and transported to the mining area in a water truck that will moisten the problem area.

iii) Has a water use licence has been applied for?

As previously stated, the proposed project does require a Water Use Authorisation in terms of Section 39 of the National Water Act, 1998 (Act No 36 of 1998). As per the Risk Matrix Assessment (please see Appendix M1). The assessment process

indicated low-risk impacts, it's crucial to note that it was conducted without on-site verification. Given the potential for unforeseen ecological consequences, particularly regarding vegetation disturbance, water quality degradation, and sediment runoff, a cautious approach is necessary.

Although the project may qualify for General Authorisation, it is imperative to implement robust mitigation measures and consider additional on-site verification to minimize environmental impact and ensure sustainable development. A non-prioritised manmade wetland is located within 500m of the site. This wetland appears to be a small dam system considering the surrounding landscape characteristics, it is possible that the wetland system could extend into the site footprint. Although the extensive history of agricultural farming on the site would suggest that the wetland unit is likely to be highly degraded. Any water required for the implementation of the project will be sourced from an authorised source and transported to site. The use of potable water for dust suppression should be avoided.

iv) Impacts to be mitigated in their respective phases

Table 25: Impact to be mitigated in their respective phases

ACTIVITIES	PHASE	SIZE AND SCALE OF DISTURBANCE	MITIGATION MEASURES	COMPLIANCE WITH STANDARDS	TIME PERIOD FOR IMPLEMENTATION
(as listed in 2.11.1)	of operation in which activity will take place. State; Planning and design, Pre-Construction, Operational, Rehabilitation, Closure, Post closure	(volumes, tonnages and hectares or m ²)	(describe how each of the recommendations herein will remedy the cause of pollution or degradation and migration of pollutants)	(A description of how each of the recommendations herein will comply with any prescribed environmental management standards or practices that have been identified by Competent Authorities)	Describe the time period when the measures in the environmental management programme must be implemented. Measures must be implemented when required. With regard to Rehabilitation specifically this must take place at the earliest opportunity. With regard to Rehabilitation, therefore state either — Upon cessation of the individual activity or Upon the cessation of mining, bulk sampling or alluvial diamond prospecting as the case may be.
Demarcation of site with visible beacons.	Site Establishment phase	5 ha	Demarcation of the site will ensure that all employees are aware of the boundaries of the mining area, and that work stay within the approved area.	Mining of silty sand and quartzitic sandstone pebbles is only allowed within the boundaries of the approved area. MPRDA, 2008 NEMA, 1998	Beacons need to be in place throughout the life of the activity.
Site establishment and infrastructure development.	Site Establishment & Operational Phase	5 ha	Loss of agricultural land for duration of mining: According to the landowner, the agricultural potential of the study area (S1) is of lower significance and therefore he supports the proposed mining operation. The proposed mining area will	Use of agricultural land must be managed in accordance with the: CARA, 1983 Closure Plan (Appendix L)	Throughout the site establishment-, and operational phases.

	ACTIVITIES	PHASE	SIZE AND SCALE OF DISTURBANCE	MITIGATION MEASURES	COMPLIANCE WITH STANDARDS	TIME PERIOD FOR IMPLEMENTATION
				revert back to its previous state upon closure. The mining area in its original state and again used for agricultural purposes.		
	Site establishment and stockpiling of topsoil and overburden	Site Establishment & Operational Phase	5 ha	 Visual Mitigation The site must have a neat appearance and be kept in good condition at all times. Mining must be contained to the boundaries of the permitted area. Mining equipment must be stored neatly in dedicated areas when not in use. The permit holder must limit vegetation removal (if applicable), and stripping of topsoil may only be done immediately prior to the use of a specific area. The excavation must be contained in within the approved footprint of the permitted area. Upon closure the mining area must be rehabilitated and levelled to remove the visual impact on the aesthetic value of the area. 	Management of the mining area must be in accordance with the: MPRDA, 2008 NEMA, 1998	Throughout the site establishment-, and operational phase.
I I	Site establishment and infrastructure development. Cumulative Impacts	Site Establishment phase	5 ha	Management of vegetation removal: The mining boundaries must be clearly demarcated, and all operations must be contained to the approved mining area. The area outside the mining boundaries must be declared a no-go area, and all staff must be educated accordingly. Blanket clearing of vegetation must be limited to the proposed footprint and associated infrastructure. No clearing outside of the minimum required footprint to take place. Clearing of vegetation should be minimized and avoided where possible.	Natural vegetated areas must be managed in accordance with the: NEM:BA 2004 Western Cape Biodiversity Plan	Throughout the site establishment phase.

ACTIVITIES	PHASE	SIZE AND SCALE OF DISTURBANCE	MITIGATION MEASURES	COMPLIANCE WITH STANDARDS	TIME PERIOD FOR IMPLEMENTATION
			Areas of indigenous vegetation, even secondary communities outside of the direct project footprint, should under no circumstances be fragmented or disturbed further. The appointed ECO must provide supervision and oversight of vegetation clearing activities and other activities which may cause damage to the environment, especially during the site establishment phase, when the majority of vegetation clearing is taking place. All vehicles must remain on demarcated roads and no unnecessary driving in the veld outside these areas may be allowed. No plant species, whether native or exotic, should be brought into, ore removed from, the project area, to prevent the spread of exotic or invasive species or the illegal collection of plants. No plants may be translocated or otherwise uprooted or disturbed for rehabilitation or other purposes without express permission from the ECO and without the relevant permits. No fires must be allowed on-site.		
 Site establishment. Sloping and landscaping upon closure of the mining area. 		±5 ha	Topsoil Management: The proposed mining site lacks significant topsoil, as it is characterized by a rocky terrain previously under cultivation for wheat. Due to the minimal natural topsoil layer, any rehabilitation efforts will not involve extensive topsoil replacement. Instead, rehabilitation will focus on redistributing whatever minimal soil material can be stripped during mining operations. This approach ensures that the disturbed areas are stabilized and prepared for future agricultural use or natural vegetation, while	Topsoil must be managed in accordance with the: CARA, 1983 NEM:BA, 2004 MPRDA, 2008	Throughout the site establishment-, operational, and decommissioning phase.

ACTIVITIES	PHASE	SIZE AND SCALE OF DISTURBANCE	MITIGATION MEASURES	COMPLIANCE WITH STANDARDS	TIME PERIOD FOR IMPLEMENTATION
			adhering to the limited soil resources available on-		
			site. Therefore, any available topsoil should be		
			managed as follows if practically possible:		
			Topsoil is a valuable and essential resource for		
			rehabilitation, and it must therefore be		
			managed carefully to conserve and maintain it		
			throughout the stockpiling and rehabilitation		
			processes. Topsoil stripping stockpiling and re-spreading		
			Topsoil stripping, stockpiling and re-spreading must be done in a systematic way. The mining		
			plan must be such that topsoil is stockpiled for		
			the minimum possible time.		
			The topsoil must be placed on a levelled area,		
			within the mining footprint. No topsoil may be		
			stockpiled in undisturbed and inactive areas.		
			► Topsoil heaps may not exceed 1.5 m to		
			preserve micro-organisms within the topsoil,		
			which can be lost due to compaction and lack		
			of oxygen.		
			The temporary topsoil stockpiles must be kept		
			free of invasive plant species.		
			Storm- and runoff water must be diverted		
			around the mining area to prevent erosion.		
			► The stockpiled topsoil must be evenly spread,		
			over the rehabilitated area upon closure of the		
			site.		
			▶ The permit holder must strive to re-instate		
			topsoil to its previous natural state and at a time		
			of year when vegetation cover can be		
			established as quickly as possible afterwards,		
			so that erosion of returned topsoil by both rain		
			and wind, before vegetation is established, is		
			minimized. The best time of year is at the end		
			of the rainy season, when there is moisture in		
			the soil for vegetation establishment and the		
			risk of heavy rainfall events is minimal.		

ACTIVITIES	PHASE	SIZE AND SCALE OF DISTURBANCE	MITIGATION MEASURES	COMPLIANCE WITH STANDARDS	TIME PERIOD FOR IMPLEMENTATION
			The rehabilitated area must be monitored for erosion, and appropriately stabilized if any erosion occurs for at least 12 months after reinstatement.		
Site establishment. Screening, stockpile, and transporting material from site. Sloping and landscaping upon closure of the mining area.	Site Establishment-, Operational- and Decommissioning phase	±1 ha	Management of Invader Plant Species: An invasive plant species management plan (Appendix I) must be implemented at the site to ensure the management and control of all species regarded as Category 1a and 1b invasive species in terms of NEM:BA (National Environmental Management: Biodiversity Act 10 of 2004 and regulations applicable thereto). Weed/alien clearing must be done on an ongoing basis throughout the life of the mining activities. All stockpiles (topsoil) must be kept free of invasive plant species. Management must take responsibility to control declared invader or exotic species on the rehabilitated areas. The following control methods can be used: The plants can be uprooted, felled or cut off and can be destroyed completely. The plants can be treated chemically by a registered pest control officer (PCO) through the use of an herbicide recommended for use by the PCO in accordance with the directions for the use of such an herbicide.	Invader plants must be managed in accordance with the: CARA, 1983 NEM:BA 2004 Invasive Plant Species Management Plan (Appendix I)	Throughout the site establishment-, operational, and decommissioning phase.

ACTIVITIES	PHASE	SIZE AND SCALE OF DISTURBANCE	MITIGATION MEASURES	COMPLIANCE WITH STANDARDS	TIME PERIOD FOR IMPLEMENTATION
Site establishment. Mining of silty sand and quartzitic sandstone pebbles	Site Establishment- and Operational phase	5 ha	Protection of fauna Site access should be controlled, and no unauthorised persons should be allowed onto the site. Any fauna directly threatened by the associated activities should be removed to a safe location by a site manager. The collection/trapping, hunting, or poisoning of any animals at the site is strictly forbidden. Signs must be put up to enforce this. Personnel should not be allowed to wander off demarcated areas. Fires must not be allowed on site. All hazardous materials should be stored in the appropriate manner to prevent contamination of the site. Any accidental chemical, fuel, and oil spills that occur at the site should be cleaned up in the appropriate manner as related to the nature of the spill. All construction and maintenance motor vehicle operators should undergo an environmental induction that includes instruction on the need to comply with speed limits, to respect all forms of wildlife. All vehicles should adhere to a low-speed limit (40 km/h) to avoid collisions with susceptible species. Construction vehicles must be limited to a minimal footprint on site (no movement outside of the earmarked footprint). All personnel must undergo environmental induction regarding fauna management and in particular awareness about not harming or collecting species such as snakes, tortoises and owls which are often persecuted out of superstition. Workers must be instructed to	Fauna must be managed in accordance with the: NEM:BA 2004	Throughout the site establishment-, and operational phase.

ACTIVITIES	PHASE	SIZE AND SCALE OF DISTURBANCE	MITIGATION MEASURES	COMPLIANCE WITH STANDARDS	TIME PERIOD FOR IMPLEMENTATION
			report any animals that may be trapped in the working area. Schedule activities and operations during least sensitive periods, to avoid migration, nesting, and breeding seasons. Ensure that cables and connections are insulated successfully to reduce electrocution risk. Use environmentally friendly chemical products. No litter, food or other foreign material may be thrown or left around the site.		
Site establishment and infrastructure development. Excavation, loading and hauling to the processing plant.	Site Establishment, & Operational Phase.	5 ha	Archaeological, Heritage and Palaeontological Aspects: All mining must be confined to the development footprint area. If during the pre-construction phase, construction, operations or closure phases of this project, any person employed by the developer, one of its subsidiaries, contractors and subcontractors, or service provider, finds any artefact of cultural significance or heritage site, this person must cease work at the site of the find and report this find to their immediate supervisor, and through their supervisor to the senior on-site manager. It is the responsibility of the senior on-site Manager to make an initial assessment of the extent of the find and confirm the extent of the work stoppage in that area. The senior on-site Manager must inform the ECO of the chance find and its immediate impact on operations. The ECO must then contact a professional archaeologist for an assessment of the finds who must notify the HWC.	Cultural/heritage aspects on site must be managed in accordance with the: NHRA, 1999	Throughout the site establishment-, and operational phases.

ACTIVITIES	PHASE	SIZE AND SCALE OF DISTURBANCE	MITIGATION MEASURES	COMPLIANCE WITH STANDARDS	TIME PERIOD FOR IMPLEMENTATION
			Work may only continue once the go-ahead was issued by SAHRA.		
Stripping and stockpiling of topsoil and/or overburden. Excavation, loading and hauling to the processing plant. Processing, stockpiling and transporting of material.	Site Establishment-, Operational Phase	±1 ha	Fugitive Dust Emission Mitigation: The liberation of dust into the surrounding environment must be effectively controlled by the use of, inter alia, straw, water spraying and/or environmentally friendly dust-allaying agents that contains no PCB's (e.g. DAS products). The site manager must ensure continuous assessment of all dust suppression equipment to confirm its effectiveness in addressing dust suppression. Speed on the haul roads must be limited to 20 km/h and 40 km/h on the access road to prevent the generation of excess dust. Areas devoid of vegetation, which could act as a dust source, must be minimized and vegetation removal may only be done immediately prior to mining. The crusher plant must have operational water sprayers to alleviate dust generation from the transfer points. Fines, blowing from the drop end of the crusher plant, can be minimized by attaching strips of used conveyor belts to the conveyor's end. Compacted dust must weekly be removed from the crusher plant to eliminate the dust source. Loads must be flattened to prevent spillage during transportation on public roads.	Dust generation must be managed in accordance with the: NEM: AQA. 2004 Regulation 6(1) National Dust Control Regulations, GN No R827 ASTM D1739 (SANS 1137:2012)	Throughout the site establishment-, operational, and decommissioning phase.

	ACTIVITIES	PHASE	SIZE AND SCALE OF DISTURBANCE	MITIGATION MEASURES	COMPLIANCE WITH STANDARDS	TIME PERIOD FOR IMPLEMENTATION
				 Weather conditions must be taken into consideration upon commencement of daily operations. Limiting operations during very windy periods would reduce airborne dust and resulting impacts. All dust generating activities shall comply with the National Dust Control Regulations, GN No R827 promulgated in terms of NEM: AQA (Act 39 of 2004) and ASTM D1739 (SANS 1137:2012). The use of non-potable water for dust suppression activities on internal roads and during mining activities is recommended, and the use of potable water must be strictly prohibited. Best practice measures shall be implemented during the stripping of topsoil, excavation, and transporting of material from site to minimize potential dust impacts. 		
•	Site establishment.	Site Establishment-, Operational-, and	5 ha	Noise Handling: The permit holder must ensure that employees	Noise generation must be managed in accordance with the:	Throughout the site establishment-, operational-, and decommissioning
•	Mining of silty sand and quartzitic sandstone pebbels	Decommissioning Phase		 and staff conduct themselves in an acceptable manner while on site. No loud music may be permitted at the mining area. All mining vehicles must be equipped with silencers and maintained in a road worthy condition in terms of the National Road Traffic 	NEM: AQA. 2004 Regulation 6(1) NRTA, 1996	phase.
	Crushing, screening, stockpiling and transporting material from site.			 Act, 1996 (Act No 93 of 1996). The generation of noise on-site must comply with the Western Cape Noise Control Regulations gazetted in Provincial Notice 200/2013. Best practice measures shall be implemented in order to minimize potential noise impacts. 		

ACTIVITIES	PHASE	SIZE AND SCALE OF DISTURBANCE	MITIGATION MEASURES	COMPLIANCE WITH STANDARDS	TIME PERIOD FOR IMPLEMENTATION
Sloping and landscaping upon closure of the mining area.			A qualified occupational hygienist must be contracted to quarterly monitor and report on the personal noise exposure of the employees working at the mine. The monitoring must be done in accordance with the SANS 10083:2004 (Edition 5) sampling method as well as NEM: AQA, 2004, SANS 10103:2008.		
Stripping and stockpiling of topsoil and/or overburden. Excavation, loading and hauling to the processing plant. Processing, stockpiling and transporting of material. Sloping and landscaping during rehabilitation phase.	Site Establishment-, Operational-, and Decommissioning Phase	5 ha	Waste Management: Regular vehicle maintenance, repairs and services may only take place in a demarcated service area of the permit holder. If emergency repairs are needed on equipment not able to move to the workshop / service area, drip trays must be present. All waste products must be disposed of in a 200-litre closed container/bin to be removed from the emergency service area to the workshop in order to ensure proper disposal. Ablution facilities must be provided in the form of chemical toilets. The chemical toilets must be placed outside the 1:100-year floodline of any open water resource and must be serviced at least once every two weeks for the duration of the mining activities. The use of any temporary, chemical toilet facilities may not cause any pollution to water sources or pose a health hazard. In addition, no form of secondary pollution should arise from the disposal of refuse or sewage from the temporary, chemical toilets. Any pollution problems arising from the above are to be addressed immediately by the permit holder. If a diesel bowser is used on site, it must be equipped with a drip tray at all times. Drip trays must be used during each and every refuelling	Mining related waste must be managed in accordance with the: NWA, 1998 NEM: WA, 2008 NEM: WA, 2008: National norms and standards for the storage of waste (GN 926) NEMA, 1998 (Section 30)	Throughout the site establishment-, operational-, and decommissioning phase.

ACTIVITIES	PHASE	SIZE AND SCALE OF DISTURBANCE	MITIGATION MEASURES	COMPLIANCE WITH STANDARDS	TIME PERIOD FOR IMPLEMENTATION
			event. The nozzle of the bowser needs to rest		
			in a sleeve to prevent dripping after refuelling.		
			Site management must ensure drip trays are		
			cleaned after each use. No dirty drip trays may		
			be used on site.		
			A spill kit must be available on-site which can		
			be operated by trained employees for the ad		
			hoc remediation of minor chemical and		
			hydrocarbon spillages.		
			Any effluents containing oil, grease or other		
			industrial substances must be collected in a		
			suitable receptacle and removed from the site,		
			either for resale or for appropriate disposal at a		
			recognized facility.		
			Should spillage occur, such as oil or diesel		
			leaking from a burst pipe, the contaminated soil		
			must, within the first hour of occurrence, be		
			collected in a suitable receptacle and removed		
			from the site, either for resale or for appropriate		
			disposal at a recognized facility. Proof must be		
			filed.		
			A waste management plan must be compiled		
			by site management and implemented on site.		
			The plan must focus on the waste hierarchy of the NEM: WA.		
			General waste must be contained in marked,		
			sealable, refuse bins placed at a designated		
			area, to be removed when filled to a recognised		
			general waste landfill site.		
			Separate bins for paper, plastics, metals and		
			glass at the source (office, workshop, and		
			processing areas) for recycling purposes		
			should be provided.		
			No waste may be buried or burned on the site.		
			No chemicals or hazardous materials may be		
			stored at the mining area.		

ACTIVITIES	PHASE	SIZE AND SCALE OF DISTURBANCE	MITIGATION MEASURES	COMPLIANCE WITH STANDARDS	TIME PERIOD FOR IMPLEMENTATION
			It is important that any significant spillage of chemicals, fuels etc. during the lifespan of the mining activities is reported to the Department of Water and Sanitation and other relevant authorities.		
Stripping and stockpiling of topsoil and overburden. Excavation, loading and hauling to the processing plant. Sloping and landscaping during rehabilitation.	Operational Phase	5 ha	Erosion Control and Storm Water Management: Clearing of vegetation must be limited to the proposed mining footprint and associated infrastructure. No clearing outside of the minimum required footprint to take place. Stormwater must be diverted around the stockpiles and mining areas to prevent erosion. Stockpiles must be protected from erosion, stored on flat areas where possible, and be surrounded by appropriate berms. When mining within steep slopes, it must be ensured that adequate slope protection is provided. During mining, the outflow of run-off water from the mining excavation must be controlled to prevent down-slope erosion. This must be done by way of the construction of temporary banks and ditches that will direct run-off water (if needed). These must be in place at any points where overflow out of the excavation might occur. Roads and other disturbed areas within the project area must be regularly monitored for erosion and problem areas must receive follow-up monitoring to assess the success of the remediation. Any erosion problems within the mining area because of the mining activities observed must	Storm water must be managed in accordance with the: CARA, 1983 NEMA, 1998 NWA, 1998	Throughout the operational phase.

ACTIVITIES PHASE	SIZE AND SCALE OF DISTURBANCE	MITIGATION MEASURES	COMPLIANCE WITH STANDARDS	TIME PERIOD FOR IMPLEMENTATION
		be rectified immediately (within 48 hours) and monitored thereafter to ensure that it does not re-occur. Mining must be conducted only in accordance with the Best Practice Guideline for small scale mining that relates to storm water management, erosion and sediment control and waste management, developed by the Department of Water and Sanitation (DWS), and any other conditions which that Department may impose: Clean water (e.g. rainwater) must be kept clean and be routed to a natural watercourse by a system separate from the dirty water system. You must prevent clean water from running or spilling into dirty water systems. Dirty water must be collected and contained in a system separate from the clean water system. Dirty water must be prevented from spilling or seeping into clean water systems. A storm water management plan must apply for the entire life cycle of the mining activity and over different hydrological cycles (rainfall patterns). The statutory requirements of various regulatory agencies and the interests of stakeholders must be considered and incorporated into a storm water management plan. Polluting activities including storage of mining fleet, equipment wash down facilities and vehicle maintenance yards must be undertaken on impermeable hard standing surfaces, which		

ACTIVITIES	PHASE	SIZE AND SCALE OF DISTURBANCE	MITIGATION MEASURES	COMPLIANCE WITH STANDARDS	TIME PERIOD FOR IMPLEMENTATION
			are formally drained to a dirty water drainage system at the site. All fuels and chemicals stored or used on site must be contained within fit for purpose containers and stored within designated storage areas. In order to prevent pollution of the surrounding environment during an accidental spillage, the designated storage areas must be situated on an impermeable surface and must feature a perimeter bund and a drainage sump. The volume of the bund and sump must be sized to contain at least 110% of the total volume of the fuel and chemicals being stored within the designated storage area. The storage areas must feature a roof to prevent inflow of rainwater, which would require the sump to be emptied more frequently.		
Crushing, screening, stockpiling and transporting material from site.	Operational Phase	±1 ha	Access Road Mitigation: Storm water must be diverted around the access road to prevent erosion. Vehicular movement must be restricted to the existing access road to prevent crisscrossing of tracks through undisturbed and inactive areas. Rutting and erosion of the access road caused as a direct result of the mining activities must be repaired by the permit holder. Overloading of the truck must be prevented, and proof of load weights must be filed for auditing purposes.	The access road must be managed in accordance with the: NRTA, 1996	Throughout the operational phase.

ACTIVITIES	PHASE	SIZE AND SCALE OF DISTURBANCE	MITIGATION MEASURES	COMPLIANCE WITH STANDARDS	TIME PERIOD FOR IMPLEMENTATION
Excavation, loading and hauling to the processing plant. Sloping and landscaping during rehabilitation phase.	Site Establishment-, Operational-, and Decommissioning phase	5 ha	 Management of health and safety risks: Workers must have access to the correct personal protection equipment (PPE) as required by law. Sanitary facilities must be located within 100 m from any point of work. All operations must comply with the Mine Health and Safety Act, 1996 (Act No 29 of 1996) 	Health and safety aspects must be managed in accordance with the: MHSA, 1996 OHSA, 1993 OHSAS, 18001	Throughout the site establishment-, operational and decommissioning phase.
Site establishment and infrastructure development.	Site Establishment, & Operational Phase.	±500 m²	Storage/Handling of Hazardous Substances/Chemicals: Chemical storage areas must be placed on level ground to prevent offsite migration of any spilled product. The floor of the storage area must be impermeable to prevent seepage of spilled products into the ground or ground water. Access to the chemicals/substances must be controlled and require prior notification of an appropriate staff member. A Hazardous Substances Register must be maintained, and Safety Data Sheets (SDS) must be kept current for all chemicals used on site. Any fuel/used oil tanks must have secondary containment in the form of an impermeable bund wall and base within which the tanks sit, raised above the floor, on plinths. The bund capacity must be sufficient to contain 110% of the tank's maximum capacity. The distance and height of the bund wall relative to that of the tank must also be taken into consideration to ensure that any spillage does not result in	Chemicals/hazardous substances must be stored in accordance with the: HSA,1973 NWA, 1998 NEM: WA, 2008	Throughout the site establishment-, and operational phases.

ACTIVITIES	PHASE	SIZE AND SCALE OF DISTURBANCE	MITIGATION MEASURES	COMPLIANCE WITH STANDARDS	TIME PERIOD FOR IMPLEMENTATION
			hydrocarbons/other substances spouting beyond the confines of the bund. The site manager must establish a formal inspection routine to check all equipment in the bund area, as well as the bund area itself for malfunctions or leakages. The bund area must be inspected at least weekly and any accumulated rainwater removed and handled as contaminated water. All valves and outlets must be checked to ensure that its intact and closed securely. The bund base must slope towards an oil sump of sufficient size. Contaminated water may not be allowed to mix with clean water and must be contained until it is collected by a registered hazardous waste handling contractor or disposed of at a registered hazardous waste handling facility. Drip trays must be used underneath all stationary equipment or vehicles. Used drip trays must be placed within a bunded area and are not stored on bare soil. The wastewater originating from the cleaning of drip trays must be discarded into the oil sump.		
Sloping and landscaping during rehabilitation phase.	Decommissioning Phase	5 ha	Rehabilitation/landscaping of mining area: Rehabilitation of the proposed mining site will prioritize stabilizing and preparing disturbed areas for potential agricultural use or natural regrowth, considering the minimal topsoil available. Key elements of this plan are as follows: Rehabilitation Process: The operation will proceed in staged sections of approximately 1–1.5 hectares, with each section undergoing rehabilitation immediately after completion of mining activities in that	Rehabilitation of the mining area must be in accordance with the: CARA, 1983 NEM:BA, 2004 MPRDA, 2002 Closure Plan (Appendix L)	Throughout the decommissioning phase.

ACTIVITIES	PHASE	SIZE AND SCALE OF DISTURBANCE	MITIGATION MEASURES	COMPLIANCE WITH STANDARDS	TIME PERIOD FOR IMPLEMENTATION
			area. Earthmoving equipment will handle insitu material during operations, ensuring that disturbed areas are minimized. Given the rocky, low-topsoil nature of the site, topsoil recovery will be limited to stripping whatever minimal soil can be recovered from the rocky terrain. This soil will be stockpiled temporarily for later redistribution. Topsoil Redistribution: Although the site lacks substantial topsoil, any minimal amount of soil material recovered will be returned to its original depth after profiling the excavated areas with acceptable contours and erosion control measures. This redistribution will help stabilize the soil, reduce erosion, and foster natural regrowth or future agricultural use. Erosion Control and Profiling: Excavated areas will be contoured and graded to prevent erosion and promote natural water flow. These erosion control measures will also help prevent sediment runoff into nearby areas and support the overall stability of the rehabilitated sections. Waste Management: No waste material will be allowed to be deposited within the excavated areas. This will help maintain the integrity of the rehabilitated landscape and prevent any contamination that could hinder vegetation growth or future agricultural use. Future Land Use Preparation: This rehabilitation approach is tailored to prepare the land for either future agricultural use or natural regrowth, aligning with the site's		
			use or natural regrowth, aligning with the site's existing land use and minimal soil resources.		

ACTIVITIES	PHASE	SIZE AND SCALE OF DISTURBANCE	MITIGATION MEASURES	COMPLIANCE WITH STANDARDS	TIME PERIOD FOR IMPLEMENTATION
			By focusing on stabilization and basic soil restoration, the site will be left in a condition that allows for flexible land use options post-rehabilitation. This staged approach will ensure that each section is rehabilitated to acceptable standards before moving on to the next, facilitating a controlled, orderly rehabilitation process with ongoing oversight and soil management as required. Rehabilitation of plant, office, and service areas: Stockpiles must be removed during the decommissioning phase, the area ripped, and the topsoil (available soil as described above) returned to its original depth to provide a growth medium. On completion of operations, all structures or objects shall be dealt with in accordance with section 44 of the Mineral and Petroleum Resources Development Act, 2002 (Act 28 of 2002). On completion of mining operations, the surface of all plant-, stockpiling-, and/or office areas, if compacted due to hauling and dumping operations, shall be scarified to a depth of at least 200mm and graded to an even surface condition. Where applicable/possible topsoil needs to be returned to its original depth over the area.		

e) Impact Management Outcomes

(A description of impact management outcomes, identifying the standard of impact management required for the aspects contemplated in paragraph ();

Table 26: Impact Management Outcomes

ACTIVITY	POTENTIAL IMPACT	ASPECTS AFFECTED	PHASE	MITIGATION TYPE	STANDARD TO BE ACHIEVED
whether listed or not listed (E.g. Excavations, blasting, stockpiles, discard dumps or dams, Loading, hauling and transport, Water supply dams and boreholes, accommodation, offices, ablution, stores, workshops, processing plant, storm water control, berms, roads, pipelines, power lines, conveyors, etcetc)	(e.g. dust, noise, drainage surface disturbance, fly rock, surface water contamination, groundwater contamination, air pollution etcetc)		In which impact is anticipated (e.g. Construction, commissioning, operational Decommissioning, closure, post-closure))	(modify, remedy, control, or stop) through (e.g. noise control measures, storm-water control, dust control, rehabilitation, design measures, blasting controls, avoidance, relocation, alternative activity etcetc) E.g. • Modify through alternative method. • Control through noise control • Control through management and monitoring Remedy through rehabilitation.	(Impact avoided, noise levels, dust levels, rehabilitation standards, end use objectives) etc.
Demarcation of site with visible beacons.	No impact could be identified other than the beacons being outside the boundaries of the approved mining area.	N/A	Site Establishment phase	Control through management and monitoring.	Mining of silty sand and quartzitic sandstone pebbles is only allowed within the boundaries of the approved area. MPRDA, 2008 NEMA, 1998
 Site establishment and infrastructure development. Stripping and stockpiling of topsoil and overburden. 	Visual intrusion as a result of site establishment.	The visual impact may affect the aesthetics of the landscape.	Site Establishment & Operational Phase	Control: Implementing proper housekeeping.	Management of the mining area must be in accordance with the: MPRDA, 2008 NEMA, 1998
Site establishment and infrastructure development.	Loss of agricultural land for duration of mining.	The impact may affect the agricultural opportunities of the property.	Site Establishment & Operational Phase	Should the proposed project be approved, the operation will temporarily interrupt the agricultural activities of the footprint area, only to be reversed upon the closure of the mine. The impact could be controlled through progressive rehabilitation.	Use of agricultural land must be managed in accordance with the: CARA, 1983 Closure Plan (Appendix L)

AC	TIVITY	PO	TENTIAL IMPACT	ASPECTS AFFECTED	PHASE	MITIGATION TYPE	STANDARD TO BE ACHIEVED
* * *	Stripping and stockpiling of topsoil and overburden. Excavation, loading and hauling to the processing plant. Sloping and landscaping during rehabilitation.	B B B	Loss of stockpiled topsoil during mining and stockpiling. Potential erosion of denuded areas. Facilitation of erosion due to mining activities.	Loss of topsoil will affect the rehabilitation success upon closure of the mine.	Site Establishment-, Operational and Decommissioning Phase	Control & Remedy: Proper housekeeping and storm water management.	Topsoil must be managed in accordance with the: CARA, 1983 NEM:BA, 2004 MPRDA, 2008
	Construction of site access road	•	Erosion of returned topsoil after rehabilitation.				
	Site establishment Screening, stockpile, and transporting material from site. Sloping and landscaping upon closure of the mining area.	8	Infestation of denuded areas with invader plant species Infestation of the reinstated area with invader plant species.	This will impact on the biodiversity of the receiving environment.	Site Establishment-, Operational- and Decommissioning phase	Control: Implementing soil- and storm water management.	Invader plants must be managed in accordance with the: CARA, 1983 NEM:BA 2004 Invasive Plant Species Management Plan (Appendix I)
8 8	Site establishment and infrastructure development. Stripping and stockpiling of topsoil and overburden.	8	Potential impact on fauna within the footprint area.	This will impact on the biodiversity of the receiving environment.	Site Establishment- and Operational phase	Control & Stop: Implementing good management practices.	Fauna must be managed in accordance with the: NEM:BA 2004 Any water related matters must be managed in accordance with the: NWA, 1998 WUL conditions
	Stripping and stockpiling of topsoil and/or overburden. Construction of site access road		Dust nuisance as a result of the mining activities.	Increased dust generation will impact on the air quality of the	Site Establishment- and Operational Phase	<u>Control:</u> Dust suppression methods and proper housekeeping.	Dust generation must be managed in accordance with the: NEM: AQA. 2004 Regulation 6(1) National Dust Control Regulations, GN No R827

AC	TIVITY	РО	TENTIAL IMPACT	ASPECTS AFFECTED	PHASE	MITIGATION TYPE	STANDARD TO BE ACHIEVED
	Excavation, loading and hauling to the processing plant.		Dust nuisance as a result of the mining activities.	receiving environment.			ASTM D1739 (SANS 1137:2012)
	Processing, stockpiling and transporting of material.						
	Stripping and stockpiling of topsoil and/or overburden.		Noise nuisance generated by	Should noise levels become excessive it	Site Establishment-, Operational-, and	<u>Control:</u> Noise suppression methods and proper housekeeping.	Noise generation on site must be managed in accordance with the:
8 8	Construction of site access road Excavation, loading and		earthmoving machinery. Noise nuisance as a	may have an impact on the noise ambiance of the	Decommissioning Phase		NEM: AQA, 2004 Regulation 6(1) NRTA, 1996
	hauling to the processing plant.		result of the mining activities. Noise nuisance	receiving environment.			, , , , , , , , , , , , , , , , , , , ,
	Processing, stockpiling and transporting of material.		stemming from operation of the processing plant.				
	Mining of silty sand and quartzitic sandstone pebbels .		Soil contamination from hydrocarbon spills.	Contamination of the footprint area will negatively impact the	Site Establishment-, Operational-, and Decommissioning	Control & Remedy: Proper housekeeping and implementation of an emergency response plan and waste management plan.	Mining related waste must be managed in accordance with the: NWA, 1998
	Screening, stockpile, and transporting material from site.		Potential impact assocaited with	soil, surface runoff and potentially the groundwater. It will	Phase		NEM: WA, 2008 NEM: WA, 2008: National norms and standards for the storage of
	Sloping and landscaping upon closure of the mining area.		littering and hydrocarbon spills.	also incur additional costs to the permit holder.			waste (GN 926) NEMA, 1998 (Section 30)
			Potential impact associated with litter left at the mining area.				
*	Site establishment and infrastructure development.	•	Potential impact on area/infrastructure of heritage or cultural concern.	This could impact on the cultural and heritage legacy of	Operational Phase	Control & Stop: Implementing good management practices, as well as the chance-find protocol.	Cultural/heritage aspects must be managed in accordance with the: NHRA, 1999

ACTIVITY	POTENTIAL IMPACT	ASPECTS AFFECTED	PHASE	MITIGATION TYPE	STANDARD TO BE ACHIEVED
Excavation, loading and hauling to the processing plant.		the receiving environment.			
 Construction of site access road Screening, stockpile, and transporting material from site. 	Deterioration of the access road to the mining area.	Collapse of the road infrastructure will affect the landowner.	Operational Phase	Control & Remedy: Maintaining the access road for the duration of the operational phase, as well as leaving it in a representative or better condition than prior to mining.	The access road must be managed in accordance with the: NRTA, 1996
 Excavation, loading and hauling to the processing plant. Sloping and landscaping during rehabilitation phase. 	 Unsafe working environment for employees. Safety risk posed by un-sloped areas. 	An unsafe working environment affects the labour force, as well as pose a threat to animals and humans that may enter the mining footprint.	Operational-, and Decommissioning Phase	Stop & Control: Adherance to the rules and regulations, demarcation of the mining area and proper housekeeping.	Health and safety aspects on site must be managed in accordance with the: MHSA, 1996 OHSA, 1993 OHSAS 18001 USBM standards
Screening, stockpile, and transporting material from site.	Overloading of trucks having an impact on the public roads.	Overloading will negatively affect the roads in the vicinity of the mining area.	Operational Phase	Control: Proper site management.	Load weights must be managed in accordance with the: NRTA, 1996

f) Impact Management Actions

(A description of impact management actions, identifying the manner in which the impact management objectives and outcomes in paragraph (c) and (d) will be achieved)

Table 27: Impact Management Actions

ACTIVITY	POTENTIAL IMPACT	MITIGATION TYPE	TIME PERIOD FOR IMPLEMENTATION	COMPLIANCE WITH STANDARDS
whether listed or not listed (E.g. Excavations, blasting, stockpiles, discard dumps or dams, Loading, hauling and transport, Water supply dams and boreholes, accommodation, offices, ablution, stores, workshops, processing plant, storm water control, berms, roads, pipelines, power lines, conveyors, etcetc.)	(e.g. dust, noise, drainage surface disturbance, fly rock, surface water contamination, groundwater contamination, air pollution etcetc)	(modify, remedy, control, or stop) through (e.g. noise control measures, storm-water control, dust control, rehabilitation, design measures, blasting controls, avoidance, relocation, alternative activity etc etc.) E.g. Modify through alternative method. Control through noise control Control through management and monitoring Remedy through rehabilitation.	Describe the time period when the measures in the environmental management programme must be implemented Measures must be implemented when required. With regard to Rehabilitation specifically this must take place at the earliest opportunity. With regard to Rehabilitation, therefore state either: Upon cessation of the individual activity Or. Upon the cessation of mining bulk sampling or alluvial diamond prospecting as the case may be.	(A description of how each of the recommendations in 2.11.6 read with 2.12 and 2.15.2 herein will comply with any prescribed environmental management standards or practices that have been identified by Competent Authorities)
▶ Demarcation of site with visible beacons.	No impact could be identified other than the beacons being outside the boundaries of the approved mining area.	Demarcation of the site will ensure that all employees are aware of the boundaries of the mining area, and that work stay within the approved area.	Beacons need to be in place throughout the life of the activity.	Mining of silty sand and quartzitic sandstone pebbles is only allowed within the boundaries of the approved area. MPRDA, 2008 NEMA, 1998
Site establishment	Visual intrusion as a result of site establishment.	 Visual Mitigation Mining must be contained to the boundaries of the permitted area. The site must have a neat appearance and be always kept in good condition. 	Throughout the site establishment-, and operational phase.	Management of the mining area must be in accordance with the: MPRDA, 2008 NEMA, 1998

ACTIVITY	POTENTIAL IMPACT	MITIGATION TYPE	TIME PERIOD FOR IMPLEMENTATION	COMPLIANCE WITH STANDARDS
ACTIVITY	POTENTIAL IMPACT	The permit holder must limit vegetation removal (if applicable), and stripping of topsoil may only be done immediately prior to the use of a specific area. Upon closure the mining area must be rehabilitated and levelled to remove the visual impact on the aesthetic value of the area. Management of vegetation removal The mining boundaries must be clearly demarcated, and all operations must be contained to the approved mining area. The area outside the mining boundaries must be declared a no-go area, and all staff must be educated accordingly. Blanket clearing of vegetation must be limited to the proposed footprint and associated infrastructure. No clearing outside of the minimum required footprint to take place. Clearing of vegetation should be minimized and avoided where possible. Areas of indigenous vegetation, even secondary communities outside of the direct project footprint, should under no circumstances be fragmented or disturbed further. The appointed ECO must provide supervision and oversight of vegetation	IMPLEMENTATION	COMPLIANCE WITH STANDARDS
		clearing activities and other activities which may cause damage to the environment, especially during the site establishment phase, when the majority of vegetation clearing is taking place. All vehicles must remain on demarcated roads and no unnecessary driving in the veld outside these areas may be allowed.		

ACTIVITY	POTENTIAL IMPACT	MITIGATION TYPE	TIME PERIOD FOR IMPLEMENTATION	COMPLIANCE WITH STANDARDS
		 No plant species, whether native or exotic, should be brought into, ore removed from, the project area, to prevent the spread of exotic or invasive species or the illegal collection of plants. No plants may be translocated or otherwise uprooted or disturbed for rehabilitation or other purposes without express permission from the ECO and without the relevant permits. No fires must be allowed on-site. 		
 Site establishment Crushing, screening, stockpiling and transporting material from site. Sloping and landscaping upon closure of the mining area. Construction of site access road 	Loss of topsoil and fertility during mining and stockpiling Loss of stockpiled material due to ineffective storm water control. Erosion of returned topsoil after rehabilitation	Topsoil Management: The proposed mining site lacks significant topsoil, as it is characterized by a rocky terrain previously under cultivation for wheat. Due to the minimal natural topsoil layer, any rehabilitation efforts will not involve extensive topsoil replacement. Instead, rehabilitation will focus on redistributing whatever minimal soil material can be stripped during mining operations. This approach ensures that the disturbed areas are stabilized and prepared for future agricultural use or natural vegetation, while adhering to the limited soil resources available on-site. Therefore, any available topsoil should be managed as follows if practically possible. Topsoil is a valuable and essential resource for rehabilitation, and it must therefore be managed carefully to conserve and maintain it throughout the stockpiling and rehabilitation processes. Topsoil stripping, stockpiling and respreading must be done in a systematic way. The mining plan must be such that topsoil is stockpiled for the minimum possible time.	Throughout the site establishment-, operational, and decommissioning phase.	Topsoil must be managed in accordance with the: CARA, 1983 NEM:BA, 2004 MPRDA, 2008

ACTIVITY	POTENTIAL IMPACT	MITIGATION TYPE	TIME PERIOD FOR IMPLEMENTATION	COMPLIANCE WITH STANDARDS
			IMPLEMENTATION	
		The topsoil must be placed on a levelled area, within the mining footprint. No topsoil may be stockpiled in undisturbed and inactive areas. Topsoil heaps may not exceed 1.5 m to preserve micro-organisms within the topsoil, which can be lost due to compaction and lack of oxygen. The temporary topsoil stockpiles must be kept free of invasive plant species. Storm- and runoff water must be diverted around the mining area to prevent erosion. The stockpiled topsoil must be evenly spread, to a depth of 300 mm, over the rehabilitated area upon closure of the site. The permit holder must strive to re-instate topsoil to its previous natural state at a time of year when vegetation cover can be established as quickly as possible afterwards, so that erosion of returned topsoil by both rain and wind, before vegetation is established, is minimized. The best time of year is at the end of the rainy season, when there is moisture in the soil for vegetation establishment and the risk of heavy rainfall events is minimal. The rehabilitated area must be monitored for erosion, and appropriately stabilized if any erosion occurs for at least 12 months after reinstatement. Control: Implementing the WUL conditions and specifications.		
Site establishment	Infestation of denuded areas with invader plant species	Management of Invader Plant Species: An invasive plant species management plan (Appendix I) must be implemented at the site to ensure the management and control of all	Throughout the site establishment-, operational, and decommissioning phase.	Invader plants must be managed in accordance with the: CARA, 1983 NEM:BA 2004

ACTIVITY	POTENTIAL IMPACT	MITIGATION TYPE	TIME PERIOD FOR IMPLEMENTATION	COMPLIANCE WITH STANDARDS
 Screening, stockpile, and transporting material from site. Sloping and landscaping upon closure of the mining area. 	Infestation of the reinstated area with invader plant species.	species regarded as Category 1a and 1b invasive species in terms of NEM:BA (National Environmental Management: Biodiversity Act 10 of 2004 and regulations applicable thereto). Weed/alien clearing must be done on an ongoing basis throughout the life of the mining activities. All stockpiles (topsoil) must be kept free of invasive plant species.		Invasive Plant Species Management Plan (Appendix I)
Construction of site access road		 Management must take responsibility to control declared invader or exotic species on the rehabilitated areas. The following control methods can be used: The plants can be uprooted, felled or cut off and can be destroyed completely. The plants can be treated chemically by a registered pest control officer (PCO) using an herbicide recommended for use by the PCO in accordance with the directions for the use of such an herbicide. 		
 Site establishment. Mining of silty sand and quartzitic sandstone pebbles. 	Potential impact on fauna within the footprint area.	Protection of Fauna: The site manager must ensure no fauna is caught, killed, harmed, sold or played with. Workers must be instructed to report any animals that may be trapped in the working area. No snares may be set or nests raided for eggs or young.	Throughout the site establishment-, and operational phase.	Fauna must be managed in accordance with the: NEM:BA 2004
Site establishment	Dust nuisance as a result of the mining activities.	Fugitive Dust Emission Mitigation: The liberation of dust into the surrounding environment must be effectively controlled by the use of, inter alia, straw, water	Throughout the site establishment-, operational, and decommissioning phase.	Dust generation must be managed in accordance with the: NEM: AQA. 2004 Regulation 6(1)

ACTIVITY	POTENTIAL IMPACT	MITIGATION TYPE	TIME PERIOD FOR	COMPLIANCE WITH STANDARDS
Screening, stockpile, and transporting material from site. Construction of site access road	Dust nuisance as a result of the mining activities.	spraying and/or environmentally friendly dust-allaying agents that contains no PCB's (e.g. DAS products). The site manager must ensure continuous assessment of all dust suppression equipment to confirm its effectiveness in addressing dust suppression. Speed on the access road must be limited to 40 km/h to prevent the generation of excess dust. Areas devoid of vegetation, which could act as a dust source, must be minimized and vegetation removal may only be done immediately prior to mining. Loads must be flattened and covered to ensure that minimal spillage of material takes place during transportation, also preventing windblown dust. Weather conditions must be taken into consideration upon commencement of daily operations. Limiting operations during very windy periods would reduce airborne dust and resulting impacts. All dust generating activities shall comply with the National Dust Control Regulations, GN No R827 promulgated in terms of NEM: AQA (Act 39 of 2004) and ASTM D1739 (SANS 1137:2012). Best practice measures shall be implemented during the stripping of topsoil, loading, and transporting of the silty sand and quartzitic sandstone pebbles from site to	TIME PERIOD FOR IMPLEMENTATION	National Dust Control Regulations, GN No R827 ASTM D1739 (SANS 1137:2012)
Site establishment	Noise nuisance as a result of the mining activities.	minimize potential dust impacts. Noise Handling:	Throughout the site establishment-, operational-, and decommissioning phase.	Noise generation must be managed in accordance with the:
				221

AC	TIVITY	POTENTIAL IMPACT	MITIGATION TYPE	TIME PERIOD FOR IMPLEMENTATION	COMPLIANCE WITH STANDARDS
	Mining of silty sand and quartzitic sandstone pebbels Screening, stockpile, and transporting material from site. Sloping and landscaping upon closure of the mining area. Construction of site access road	Noise nuisance as a result of the decomissiononig activities.	The permit holder must ensure that employees and staff conduct themselves in an acceptable manner while on site. No loud music may be permitted at the mining area. All mining vehicles must be equipped with silencers and maintained in a road worthy condition in terms of the National Road Traffic Act, 1996 (Act No 93 of 1996). The generation of noise on-site must comply with the Western Cape Noise Control Regulations gazetted in Provincial Notice 200/2013. Best practice measures shall be implemented in order to minimize potential noise impacts. A qualified occupational hygienist must be contracted to quarterly monitor and report on the personal noise exposure of the employees working at the mine. The monitoring must be done in accordance with the SANS 10083:2004 (Edition 5) sampling method as well as NEM: AQA, 2004, SANS 10103:2008.		NEM: AQA. 2004 Regulation 6(1) NRTA, 1996
	Mining of silty sand and quartzitic sandstone pebbels Screening, stockpile, and transporting material from site. Sloping and landscaping upon closure of the mining area.	 Soil contamination from hydrocarbon spills. Potential impact assocaited with littering and hydrocarbon spills. Potential impact associated with litter left at the mining area. 	Waste Management: Regular vehicle maintenance, repairs and services may only take place in a demarcated service area of the permit holder. If emergency repairs are needed on equipment not able to move to the workshop / service area, drip trays must be present. All waste products must be disposed of in a 200-litre closed container/bin to be removed from the emergency service area to the workshop in order to ensure proper disposal.	Throughout the site establishment-, operational-, and decommissioning phase.	Mining related waste must be managed in accordance with the: NWA, 1998 NEM: WA, 2008 NEM: WA, 2008: National norms and standards for the storage of waste (GN 926) NEMA, 1998 (Section 30)

ACTIVITY	POTENTIAL IMPACT	MITIGATION TYPE	TIME PERIOD FOR	COMPLIANCE WITH STANDARDS
			IMPLEMENTATION	
		Ablution facilities must be provided in the		
		form of a chemical toilets. The chemical		
		toilets must be placed outside the 1:100-		
		year floodline of any open water resource		
		and must be serviced at least once every		
		two weeks for the duration of the mining		
		activities.		
		▶ The use of any temporary, chemical toilet		
		facilities may not cause any pollution to		
		water sources or pose a health hazard. In		
		addition, no form of secondary pollution		
		should arise from the disposal of refuse or		
		sewage from the temporary, chemical		
		toilets. Any pollution problems arising from		
		the above are to be addressed immediately		
		by the permit holder.		
		If a diesel bowser is used on site, it must be		
		equipped with a drip tray at all times. Drip		
		trays must be used during each and every		
		refuelling event. The nozzle of the bowser		
		needs to rest in a sleeve to prevent dripping		
		after refuelling.		
		Site management must ensure drip trays are		
		cleaned after each use. No dirty drip trays		
		may be used on site.		
		A spill kit must be available on-site which		
		can be operated by trained employees for		
		the ad hoc remediation of minor chemical		
		and hydrocarbon spillages.		
		Any effluents containing oil, grease or other		
		industrial substances must be collected in a		
		suitable receptacle and removed from the		
		site, either for resale or for appropriate		
		disposal at a recognized facility.		
		Should spillage occur, such as oil or diesel		
		leaking from a burst pipe, the contaminated		
		soil must, within the first hour of occurrence,		

ACTIVITY	POTENTIAL IMPACT	MITIGATION TYPE	TIME PERIOD FOR IMPLEMENTATION	COMPLIANCE WITH STANDARDS
		be collected in a suitable receptacle and removed from the site, either for resale or for appropriate disposal at a recognized facility. Proof must be filed. A waste management plan must be compiled by site management and implemented on site. The plan must focus on the waste hierarchy of the NEM: WA. General waste must be contained in marked, sealable, refuse bins placed at a designated area, to be removed when filled to capacity to a recognised general waste landfill site. No waste may be buried or burned on the site. Separate bins for paper, plastics, metals and glass at the source (office, workshop, and processing areas) for recycling purposes should be provided. No chemicals or hazardous materials may be stored at the mining area. It is important that any significant spillage of chemicals, fuels etc. during the lifespan of the mining activities is reported to the Department of Water and Sanitation and other relevant authorities.		
Mining of silty sand and quartzitic sandstone pebbels		Archaeological, Heritage and Palaeontological Aspects: All mining must be confined to the development footprint area. If during the pre-construction phase, construction, operations or closure phases of this project, any person employed by the developer, one of its subsidiaries, contractors and subcontractors, or service	Throughout the operational phase.	Cultural/heritage aspects must be managed in accordance with the: NHRA, 1999

AC	TIVITY	POTENTIAL IMPACT	MITIGATION TYPE	TIME PERIOD FOR IMPLEMENTATION	COMPLIANCE WITH STANDARDS
			provider, finds any artefact of cultural significance or heritage site, this person must cease work at the site of the find and report this find to their immediate supervisor, and through their supervisor to the senior on-site manager.		
			 It is the responsibility of the senior on-site Manager to make an initial assessment of the extent of the find and confirm the extent of the work stoppage in that area. The senior on-site Manager must inform the ECO of the chance find and its immediate impact on operations. The ECO must then contact a professional archaeologist for an assessment of the finds who must notify HWC. Work may only continue once the go-ahead was issued by SAHRA. 		
	Crushing, screening, stockpiling and transporting material from site.	Loss of stockpiled material due to ineffective storm water control.	Storm Water Mitigation: Storm water must be diverted around the topsoil heaps and mining area to prevent erosion.	Throughout the operational phase.	Storm water must be managed in accordance with the: CARA, 1983 NEMA, 1998
8 8	Mining of silty sand and quartzitic sandstone pebbels Construction of site access road.		Mining must be conducted only in accordance with the Best Practice Guideline for small scale mining that relates to storm water management, erosion and sediment control and waste management, developed by the Department of Water and Sanitation		NWA, 1998
			 (DWS), and any other conditions which that Department may impose: Clean water (e.g. rainwater) must be kept clean and be routed to a natural watercourse by a system separate from the dirty water system. You must 		

AC	TIVITY	POTENTIAL IMPACT	MITIGATION TYPE	TIME PERIOD FOR IMPLEMENTATION	COMPLIANCE WITH STANDARDS
			prevent clean water from running or spilling into dirty water systems. Dirty water must be collected and contained in a system separate from the clean water system. Dirty water must be prevented from spilling or seeping into clean water systems.		
	Construction of site access road Screening, stockpile, and transporting material from site.	 Deterioration of the access road to the mining area. Overloading of trucks having an impact on the public roads. 	Access Road Mitigation: Storm water must be diverted around the access road to prevent erosion. Vehicular movement must be restricted to the existing access road to prevent crisscrossing of tracks through undisturbed and inactive areas. Rutting and erosion of the access road caused as a direct result of the mining activities must be repaired by the permit holder. Overloading of the truck must be prevented, and proof of load weights must be filed for auditing purposes.	Throughout the operational phase.	The access road must be managed in accordance with the: NRTA, 1996
	Site establishment. Mining of silty sand and quartzitic sandstone pebbels. Crushing, screening, stockpiling and transporting material from site.	Potential health and safety risk to employees.	 Management of Health and Safety Risks: Adequate ablution facilities and water for human consumption must daily be available on site. Workers must have access to the correct personal protection equipment (PPE) as required by law. All operations must comply with the Mine Health and Safety Act, 1996 (Act No 29 of 1996). 	Throughout the site establishment-, operational and decommissioning phase.	Health and safety aspects must be managed in accordance with the: MHSA, 1996 OHSA, 1993 OHSAS, 18001

ACTIVITY	POTENTIAL IMPACT	MITIGATION TYPE	TIME PERIOD FOR IMPLEMENTATION	COMPLIANCE WITH STANDARDS
Sloping and landscaping upon closure of the mining area.				

i) Financial Provision

- (1) Determination of the amount of Financial Provision.
 - (a) Describe the closure objectives and the extent to which they have been aligned to the baseline environment described under the Regulation.

The decommissioning phase will entail the reinstatement of the processing area by removing the mining machinery from the site. Removal of the crushing and screening plant, containers and chemical toilets from the mining area, removal/levelling of all stockpiled material and the landscaping of the mining area to allow the replacement of stockpiled topsoil.

The reinstated area will be vegetated, and invasive plant species will be controlled during a 12 months' aftercare period to address germination of problem plants in the area. The Applicant will comply with the minimum closure objectives as prescribed by DMRE.

(b) Confirm specifically that the environmental objectives in relation to closure have been consulted with landowner and interested and affected parties.

This report, the Draft Basic Assessment Report, includes all the environmental objectives in relation to closure and will be made available for perusal by the landowner, registered I&AP's and stakeholders over a 30-days commenting period. Comments received during this period will be included in the FBAR.

(c) Provide a rehabilitation plan that describes and shows the scale and aerial extent of the main mining activities, including the anticipated mining area at the time of closure.

The requested rehabilitation plan is attached as Appendix L.

(d) Explain why it can be confirmed that the rehabilitation plan is compatible with the closure objectives.

The rehabilitation plan is confirmed as compatible with the closure objectives based on the following considerations and its alignment with the applicable legislation detailed in Appendix L:

Progressive Rehabilitation Ensures Compatibility

Rehabilitation is performed progressively in sections of 1 to 1.5 hectares, minimizing environmental disruption and allowing immediate stabilization of disturbed areas. This approach aligns with the closure objective of rendering the site safe and suitable for agricultural use, reducing the likelihood of long-term environmental degradation. Section 44 of the Mineral and Petroleum Resources Development Act, 2002 (Act 28 of 2002) requires phased rehabilitation to mitigate environmental harm during and after mining operations.

Landform Stabilization and Drainage

The plan involves contouring and sloping the land to ensure proper drainage and prevent water pooling. The adaptation of the access road as a drainage pathway facilitates natural water flow, crucial for long-term stability and agricultural potential. The DMRE's minimum closure objectives mandate erosion control and land stabilization to ensure the site's safety and suitability for future use.

Topsoil Management

Despite limited topsoil, the plan emphasizes the redistribution of available soil to stabilize the land, promote vegetation, and reduce erosion. This effort ensures that the site can either support agriculture or revert to natural vegetation. Section 44 of the MPRDA, 2002 requires topsoil replacement and preparation of the area to support regrowth. The National Environmental Management: Biodiversity Act (NEM, 2004) regulations also emphasize soil preservation and invasive species control.

Restoration to Agricultural Potential

The plan aims to create a modest landscape feature, as restoring the site to its original topography is impractical. This approach supports its future use as low-potential agricultural land, aligning with the site's existing agricultural state and ensuring compatibility with closure objectives. The DMRE closure requirements focus on preparing land for post-mining use that aligns with its historical or intended future purpose.

Compliance with DMRE Standards

The plan meets the DMRE's minimum closure objectives, including removing stockpiles, equipment, and waste, along with restoring disturbed areas through landscaping, erosion control, and invasive species management. Section 43(4) of the MPRDA, 2002 and NEM (2004) mandate waste removal, invasive species control, and compliance with environmental rehabilitation standards.

Erosion and Invasive Species Control

The rehabilitation plan integrates erosion control through scarification and grading while monitoring and eradicating invasive species, particularly those categorized under NEM Regulations in terms of NEM (2004) requires the eradication of Category 1a and 1b invasive species, while the DMRE closure objectives emphasize maintaining ecological stability through erosion and invasive species management.

Final Rehabilitation

The plan includes final landscaping, levelling, removal of equipment, and waste disposal at recognized facilities. Compacted soil will be scarified, and vegetation will be reestablished where necessary using indigenous seed mixes. Monitoring will ensure vegetation regrowth aligns with closure goals as required in terms of Section 44 of the MPRDA, 2002 and Regulation 62 require comprehensive rehabilitation measures, including waste management and vegetation restoration.

The rehabilitation plan adheres to legislative requirements under the MPRDA, 2002 and NEM (2004) while fulfilling the DMRE's closure objectives. Its phased, environmentally conscious approach ensures the site's safety and agricultural potential, confirming its compatibility with the closure goals.

(e) Calculate and state the quantum of the financial provision required to manage and rehabilitate the environment in accordance with the applicable guideline.

The calculation of the quantum for financial provision was according to Section B of the working manual.

Mine type and saleable mineral by-product

According to Tables B.12, B.13 and B.14

Mine type	Quartzite/Sandstone/Sand
Saleable mineral by-product	None

Risk ranking

According to Tables B.12, B.13 and B.14

Primary risk ranking (either Table B.12 or B.13)	C (Low risk).
Revised risk ranking (B.14)	N/A

Environmental sensitivity of the mine area

According to Table B.4

Environmental sensitivity of the mine area	Low
--	-----

Level of information

According to Step 4.2:

Level of information available Limited
--

Identify closure components.

According to Table B.5 and site-specific conditions

Component No.	Main description	Applicability of closure components (Circle Yes or No)	
1	Dismantling of processing plant and related structures (including overland conveyors and power lines)	-	NO
2(A)	Demolition of steel buildings and structures	-	NO
2(B)	Demolition of reinforced concrete buildings and structures	-	NO
3	Rehabilitation of access roads	-	NO
4(A)	Demolition and rehabilitation of electrified railway lines	-	NO
4(B)	Demolition and rehabilitation of non-electrified railway lines	-	NO
5	Demolition of housing and facilities	-	NO
6	Opencast rehabilitation including final voids and ramps	YES	
7	Sealing of shafts, adits and inclines	-	NO

Component No.	Main description	Applicability of closure components (Circle Yes or No)			
8(A)	Rehabilitation of overburden and spoils	-	NO		
8(B)	Rehabilitation of processing waste deposits and evaporation ponds (basic, salt-producing)	-	NO		
8(C)	8(C) Rehabilitation of processing waste deposits and evaporation ponds (acidic, metal-rich)				
9	Rehabilitation of subsided areas	-	NO		
10	General surface rehabilitation, including grassing of all denuded areas	YES	-		
11	River diversions	-	NO		
12	Fencing	-	NO		
13	Water management (Separating clean and dirty water, managing polluted water and managing the impact on groundwater)		NO		
14	2 to 3 years of maintenance and aftercare	YES			

Unit rates for closure components

According to Table B.6 master rates and multiplication factors for applicable closure components.

Component No.	Main description	Master rate	Multiplication factor
1	Dismantling of processing plant and related structures (including overland conveyors and power lines)	-	-
2(A)	Demolition of steel buildings and structures	-	-
2(B)	Demolition of reinforced concrete buildings and structures		-
3	Rehabilitation of access roads	-	-
4(A)	Demolition and rehabilitation of electrified railway lines	-	-
4(B)	Demolition and rehabilitation of non-electrified railway lines	-	-
5	Demolition of housing and facilities	-	-
6	Opencast rehabilitation including final voids and ramps	319 431	0.04
7	Sealing of shafts, adits and inclines	-	-
8(A)	Rehabilitation of overburden and spoils	212 954	1.00
8(B)	Rehabilitation of processing waste deposits and evaporation ponds (basic, salt-producing)	-	-
8(C)	Rehabilitation of processing waste deposits and evaporation ponds (acidic, metal-rich)	-	-
9	Rehabilitation of subsided areas	-	-
10	General surface rehabilitation, including grassing of all denuded areas	168 695	1.00
11	River diversions	-	-
12	Fencing	-	-
13	Water management (Separating clean and dirty water, managing polluted water and managing the impact on groundwater)	-	-
14	2 to 3 years of maintenance and aftercare	22 450	1.00

Determine weighting factors

According to Tables B.7 and B.8

Weighting factor 1: Nature of terrain/accessibility	1.1 (Undulating)
Weighting factor 2: Proximity to urban area where goods and services are to be supplied	1.05

Calculation of closure costs

Table B.10 Template for Level 2: "Rules-based" assessment of the quantum for financial provision

Table 28: Calculation of closure cost

	CALCULAT	ION OF	THE QUANT	JM			
Mine:	Power Construction (Pty) Ltd			Location:	Gouda		
Evaluators:	Sonette Smit			Date:	15 November 2024		
No	No Description		A Quantity	B Master rate	C Multiplication factor	D Weighting factor 1	E=A *B*C*D Amount (Rand)
			Step 4.5	Step 4.3	Step 4.3	Step 4.4	
1	Dismantling of processing plant and related structures (including overland conveyors and power lines)	m²	0	22	1.00	1.1	R 0,00
2(A)	Demolition of steel buildings and structures	m ²	0	305	1.00	1.1	R 0,00
2(B)	Demolition of reinforced concrete buildings and structures	m ²	0	449	1.00	1.1	R 0,00
3	Rehabilitation of access roads	m ²	0	55	1.00	1.1	R 0,00
4(A)	4(A) Demolition and rehabilitation of electrified railway lines		0	529	1.00	1.1	R 0,00
4(B)	Demolition and rehabilitations of non-electrified railway lines	m	0	289	1.00	1.1	R 0,00
5	Demolition of housing and/or administration facilities	m²	0	609	1.00	1.1	R 0,00
6	Opencast rehabilitation including final voids and ramps	ha	1,5	319 431,00	0.04	1.1	R 19 165,86
7	Sealing of shaft, audits and inclines	m ³	0	164	1.00	1.1	R 0,00
8(A)	Rehabilitation of overburden and spoils	ha	0	212954	1.00	1.1	R 0,00
8(B)	Rehabilitation of processing waste deposits and evaporation ponds (basic, salt-producing waste)	ha	0	265230	1.00	1.1	R 0,00
8(C)	Rehabilitation of processing waste deposits and evaporation ponds (acidic, metal-rich waste)	ha	0	770354	0.51	1.1	R 0,00
9	Rehabilitation of subsided areas	ha	0	178317	1.00	1.1	R 0,00
10	General surface rehabilitation	ha	0,1	168695	1.00	1.1	R 21 295,40
11	River diversions	ha	0	168695	1.00	1.1	R 0,00

12	Fencing	m	0	192	1.00	1.1	R 0,00
13	Water Management	ha	0	64143	0.17	1.1	R 0,00
14	2 to 3 years of maintenance and aftercare	ha	1	22450	1.00	1.1	R 84 347,50
15(A)	Specialists study	Sum	0				R 0,00
15(B)	Specialists study	Sum	0				R 0,00
Sum of items 1	Sum of items 1 to 15 above						R 147 258,76
Multiply Sum of 1-15 by Weighting factor 2 (Step 4.4) 1,05 Sub Total 1					R 154 621,70		

1 Preliminary and General		6% of Subtotal 1 if Subtotal 1 <r100 000="" 000.00<="" th=""><th>R 9 277,30</th></r100>	R 9 277,30
		12% of Subtotal 1 if Subtotal 1 >R100 000 000.00	-
2	Contingency	10.0% of Subtotal 1	R 15 462,17
		Sub Total 2	
		(Subtotal 1 plus management and contingency)	R 179 361,17
		Vat (15%)	R 26 904,18
		GRAND TOTAL	
		(Subtotal 3 plus VAT)	R 206 265,35

The amount that will be necessary for the rehabilitation of damages caused by the operation, both sudden closures during the normal operation of the project and at final, planned closure gives a sum total of R 206 265,35. This calculation was done in accordance with the applicable guidelines for financial provision.

(f) Confirm that the financial provision will be provided as determined.

Herewith I, the person, whose name is stated below confirm that I am the person authorised to act as representative of the Applicant in terms of the resolution submitted with the application. I herewith confirm that the company will provide the amount that will be determined by the Regional Manager in accordance with the prescribed guidelines.

Mechanisms for monitoring compliance with and performance assessment against the environmental management programme and reporting thereon, including

- g) Monitoring of Impact Management Actions
- h) Monitoring and reporting frequency
- i) Responsible persons
- j) Time period for implementing impact management actions
- k) Mechanisms for monitoring compliance

Table 29: Mechanisms for monitoring compliance with and performance assessment against the EMPR and reporting thereon.

SC	URCE ACTIVITY	IMPACTS REQUIRING	FUNCTIONAL	ROLES AND RESPONSIBILITIES	MONITORING AND REPORTING FREQUENCY	
	MONITORING PROGRAMMES		REQUIREMENTS FOR MONITORING	(FOR THE EXECUTION OF THE MONITORING PROGRAMMES)	AND TIME PERIODS FOR IMPLEMENTING IMPACT MANAGEMENT ACTIONS	
1	Demarcation of site with visible beacons	Maintenance of beacons	Visible beacons need to be placed at the corners of the mining area.	Role: Site Manager to ensure day-to-day compliance with the guidelines as stipulated in the EMPR. Compliance to be monitored by the independent Environmental Control Officer during the annual environmental audit. Responsibility: Ensure beacons are in place throughout the life of the mine.	Applicable throughout site establishment-, operational-, and decommissioning phases. Daily compliance monitoring by site management. Annual compliance monitoring of site by an Environmental Control Officer.	
*	Site establishment	Visual Characteristics: Visual intrusion as a result of site establishment.	Minimize the visual impact of the activity on the surrounding environment through proper site management and implementing good housekeeping practices.	Role: Site Manager to ensure day-to-day compliance with the guidelines as stipulated in the EMPR. Compliance to be monitored by the independent Environmental Control Officer during the annual environmental audit. Responsibility:	Applicable throughout site establishment-, operational-, and decommissioning phases. Daily compliance monitoring by site management. Annual compliance monitoring of site by an Environmental Control Officer.	

SOURCE ACTIVITY	IMPACTS REQUIRING MONITORING PROGRAMMES	FUNCTIONAL REQUIREMENTS FOR MONITORING	ROLES AND RESPONSIBILITIES (FOR THE EXECUTION OF THE MONITORING PROGRAMMES)	MONITORING AND REPORTING FREQUENCY AND TIME PERIODS FOR IMPLEMENTING IMPACT MANAGEMENT ACTIONS
			Contain mining to the boundaries of the permitted area. Ensure that the site have a neat appearance and is always kept in good condition. Limit vegetation removal, and only strip topsoil immediately prior to the use of a specific area. Rehabilitate and level the site upon closure to ensure that the visual impact on the aesthetic value of the area is kept to a minimum.	
 Site establishment Crushing, screening, stockpiling and transporting material from site. Sloping and landscaping upon closure of the mining area. 	Geology and Soil: Loss of topsoil and fertility during mining and stockpiling Loss of stockpiled material due to ineffective storm water control. Erosion of returned topsoil after rehabilitation.	Earthmoving equipment to reinstate mined-out areas. Erosion control infrastructure necessary)	Role: Site Manager to ensure day-to-day compliance with the guidelines as stipulated in the EMPR. Compliance to be monitored by the independent Environmental Control Officer during the annual environmental audit. Responsibility: Strip and stockpile the available soil. Carefully manage and conserve the topsoil throughout the stockpiling and rehabilitation process. Ensure topsoil stripping, stockpiling and respreading is done in a systematic way. Plan mining in such a way that topsoil is stockpiled for the minimum possible time. Place topsoil heaps on a levelled area within the mining footprint area. Do not stockpile topsoil in undisturbed and inactive areas. Protect topsoil stockpiles against losses by water and wind erosion. Position stockpiles so as not to be vulnerable to erosion by wind and water. Establishment of plants on the stockpiles will help prevent erosion. Ensure that topsoil heaps do not exceed 1.5 m in order to preserve micro-organisms within the	Applicable throughout site establishment-, operational-, and decommissioning phases. Daily compliance monitoring by site management. Annual compliance monitoring of site by an Environmental Control Officer.

SOURCE ACTIVITY	IMPACTS REQUIRING MONITORING PROGRAMMES	FUNCTIONAL REQUIREMENTS FOR MONITORING	ROLES AND RESPONSIBILITIES (FOR THE EXECUTION OF THE MONITORING PROGRAMMES) topsoil, which can be lost due to compaction and lack of oxygen. Keep temporary stockpiles free of invasive plant species. Divert storm- and runoff water around the mining area to prevent erosion. Strive to re-instate topsoil at a time of the year when vegetation cover can be established as quickly as possible afterwards, to that erosion of returned topsoil is minimized. The best time of year is at the end of the rainy season. Monitor the rehabilitated area for erosion, and appropriately stabilize if erosion do occur, for at least 12 months after reinstatement.	MONITORING AND REPORTING FREQUENCY AND TIME PERIODS FOR IMPLEMENTING IMPACT MANAGEMENT ACTIONS
 Site establishment Screening, stockpile, and transporting material from site. Sloping and landscaping upon closure of the mining area. 	Groundcover: Infestateion of denuded areas with invader plant species. Infestation of the reinstated area with invader plant species.	Designated team to cut or pull-out invasive plant species that germinated on site. Herbicide application equipment.	Role: Site Manager to ensure day-to-day compliance with the guidelines as stipulated in the EMPR. Compliance to be monitored by the independent Environmental Control Officer during the annual environmental audit. Responsibility: Implement an invasive plant species management plan to control all invasive plant species on site in terms of NEM:BA, 2004 and CARA, 1983. Keep all stockpiles (topsoil) free of invasive plant species. Control declared invader or exotic species on the rehabilitated areas.	Applicable throughout site establishment-, operational-, and decommissioning phases. Daily compliance monitoring by site management. Annual compliance monitoring of site by an Environmental Control Officer.
Site establishment.	Fauna:	Toolbox talks to educate employees how to handle fauna that enter the work areas.	Role: Site Manager to ensure day-to-day compliance with the guidelines as stipulated in the EMPR.	Applicable throughout site establishment-, and operational phases. Daily compliance monitoring by site management.

SOURCE ACTIVITY	IMPACTS REQUIRING MONITORING PROGRAMMES	FUNCTIONAL REQUIREMENTS FOR MONITORING	PROGRAMMES)	MONITORING AND REPORTING FREQUENCY AND TIME PERIODS FOR IMPLEMENTING IMPACT MANAGEMENT ACTIONS
Mining of silty sand and quartzitic sandstone pebbles.	·		Compliance to be monitored by the independent Environmental Control Officer during the annual environmental audit. Responsibility: Ensure no fauna is caught, killed, harmed, sold or played with. Instruct workers to report any animals that may be trapped in the working area. Ensure no snares are set or nests raided for eggs or young.	Annual compliance monitoring of site by an Environmental Control Officer.
Site establishment Screening, stockpile, and transporting material from site.	Air Quality: Dust nuisance as a result of the mining activities.	Dust suppression equipment such as a water car. Signage that clearly reduce the speed on the access roads.	Role: Site Manager to ensure day-to-day compliance with the guidelines as stipulated in the EMPR. Compliance to be monitored by the independent Environmental Control Officer during the annual environmental audit. Responsibility: Control the liberation of dust into the surrounding environment by the use of; inter alia, straw, water spraying and/or environmentally friendly dust-allaying agents that contains no PCB's (e.g. DAS products). Ensure continuous assessment of all dust suppression equipment to confirm its effectiveness in addressing dust suppression. Limit speed on the haul roads to 40 km/h to prevent the generation of excess dust. Minimise areas devoid of vegetation. Flatten and cover loads to prevent spillage and windblown dust during transportation. Take weather conditions into consideration upon commencement of daily operations. Limit operations during very windy periods to reduce airborne dust and resulting impacts.	Applicable throughout site establishment-, operational-, and decommissioning phases. Daily compliance monitoring by site management. Annual compliance monitoring of site by an Environmental Control Officer.

SOURCE ACTIVITY IMPACTS MONITO PROGRA	RING REQUIREMENTS	FOR (FOR THE EXECUTION OF THE MONITORING PROGRAMMES)	IMPACT MANAGEMENT ACTIONS
		 Ensure dust generating activities comply with the National Dust Control Regulations, GN Not R827 promulgated in terms of NEM: AQA, 2004 and ASTM D1739 (SANS 1137:2012). Implement best practice measures during the stripping of topsoil, loading, and transporting of material from site to minimize potential dusimpacts. 	
and quartzitic result sandstone pebbels activ Screening, stockpile, and transporting result	project related ve and the use of ve that are in road verties. condition in terms National Road Traff t of the missiononig	o all Role: iccles, Site Manager to ensure day-to-day compliance with the guidelines as stipulated in the EMPR. Compliance to be monitored by the independent Environmental Control Officer during the annual	Daily compliance monitoring by site management. Annual compliance monitoring of site by an Environmental Control Officer.

SOURCE ACTIVITY	IMPACTS REQUIRING MONITORING PROGRAMMES	FUNCTIONAL REQUIREMENTS FOR MONITORING	ROLES AND RESPONSIBILITIES (FOR THE EXECUTION OF THE MONITORING PROGRAMMES)	MONITORING AND REPORTING FREQUENCY AND TIME PERIODS FOR IMPLEMENTING IMPACT MANAGEMENT ACTIONS
Mining of silty sand and quartzitic sandstone pebbels Screening, stockpile, and transporting material from site. Sloping and landscaping upon closure of the mining area.			,	
			Clean drip trays after use. Do not use dirty drip trays.	

SOURCE ACTIVITY	IMPACTS REQUIRING MONITORING PROGRAMMES	FUNCTIONAL REQUIREMENTS FOR MONITORING	ROLES AND RESPONSIBILITIES (FOR THE EXECUTION OF THE MONITORING PROGRAMMES)	MONITORING AND REPORTING FREQUENCY AND TIME PERIODS FOR IMPLEMENTING IMPACT MANAGEMENT ACTIONS
	PROGRAMINES	MONITORING	Keep a spill kit on site. Collect any effluents containing oil, grease or other industrial substances in a suitable receptacle and removed from the site, either for resale or for appropriate disposal at a recognized facility. Collect the contaminated soil from spillage that occurred, such as oil or diesel leaking from a burst pipe, within the first hour of occurrence, in a suitable receptacle and removed from the site, either for resale or for appropriate disposal at a recognized facility. File proof. Compile a waste management plan and implement it on site. The plan must focus on the waste hierarchy of the NEM: WA. Contain general waste in marked, sealable, refuse bins placed at a designated area and remove waste from the mining area to a recognised general waste landfill site. Separate bins for paper, plastics, metals and glass at the source (office, workshop, and processing areas) for recycling purposes should be provided. Prevent the burning or burying of waste on site. Report any significant spillage of chemicals, fuels etc. during the lifespan of the mining activities to the Department of Water and	IMPACT MANAGEMENT ACTIONS
			Sanitation and other relevant authorities. Park the machinery at the mining area with drip trays placed underneath stationary vehicles.	
Mining of silty sand and quartzitic sandstone pebbels		Contact number of an archaeologist that can be contacted when a discovery is made on site.	Role: Site Manager to ensure day-to-day compliance with the guidelines as stipulated in the EMPR. Compliance to be monitored by the independent Environmental Control Officer during the annual environmental audit.	Applicable throughout site establishment-, operational-, and decommissioning phases. Daily compliance monitoring by site management. Annual compliance monitoring of site by an Environmental Control Officer.

SO	URCE ACTIVITY	IMPACTS REQUIRING MONITORING PROGRAMMES	FUNCTIONAL REQUIREMENTS FOR MONITORING	ROLES AND RESPONSIBILITIES (FOR THE EXECUTION OF THE MONITORING PROGRAMMES)	MONITORING AND REPORTING FREQUENCY AND TIME PERIODS FOR IMPLEMENTING IMPACT MANAGEMENT ACTIONS
				Responsibility: Confine all mining to the development footprint area. Implement the following change find procedure when discoveries are made on site: If during the pre-construction phase, construction, operations or closure phases of this project, any person employed by the developer, one of its subsidiaries, contractors and subcontractors, or service provider, finds any artefact of cultural significance or heritage site, this person must cease work at the site of the find and report this find to their immediate supervisor, and through their supervisor to the senior on-site manager. It is the responsibility of the senior on-site Manager to make an initial assessment of the extent of the find and confirm the extent of the work stoppage in that area. The senior on-site Manager will inform the ECO of the chance find and its immediate impact on operations. The ECO will then contact a professional archaeologist for an assessment of the finds who will notify SAHRA. Work may only continue once the go-ahead was issued by SAHRA.	
	Crushing, screening, stockpiling and transporting material from site. Mining of silty sand and quartzitic sandstone pebbels .	Hydrology: Storm water management	Storm water management structures such as berms to direct storm- and runoff water around the stockpiled topsoil area (when needed).	Role: Site Manager to ensure day-to-day compliance with the guidelines as stipulated in the EMPR. Compliance to be monitored by the independent Environmental Control Officer during the annual environmental audit. Adhere to the specifications of the water use licence for the duration of the mining operation.	Applicable throughout site establishment-, operational-, and decommissioning phases. Daily compliance monitoring by site management. Annual compliance monitoring of site by an Environmental Control Officer.

SC	OURCE ACTIVITY	IMPACTS REQUIRING MONITORING PROGRAMMES	FUNCTIONAL REQUIREMENTS FOR MONITORING	ROLES AND RESPONSIBILITIES (FOR THE EXECUTION OF THE MONITORING PROGRAMMES)	MONITORING AND REPORTING FREQUENCY AND TIME PERIODS FOR IMPLEMENTING IMPACT MANAGEMENT ACTIONS
			Water use licence issued by the DWS.	Responsibility: Divert storm water around stockpiles to prevent erosion. Conduct activity in terms of the Best Practice Guidelines for small-scale mining as developed by DWS.	
	Screening, stockpile, and transporting material from site.	Existing Infrastructure: Deterioration of the access road to the mining area. Overloading of trucks having an impact on the public roads.	Grader to restore the road surface when needed.	Role: Site Manager to ensure day-to-day compliance with the guidelines as stipulated in the EMPR. Compliance to be monitored by the independent Environmental Control Officer during the annual environmental audit. Responsibility: Divert storm water around the access road to prevent erosion. Restrict vehicular movement to the existing access road to prevent crisscrossing of tracks through undisturbed and inactive areas. Repair rutting and erosion of the access road caused as a direct result of the mining activities. Prevent the overloading of the truck, and file proof of load weights for auditing purposes.	Applicable throughout operational phases. Daily compliance monitoring by site management. Annual compliance monitoring of site by an Environmental Control Officer.
8 8	Site establishment. Mining of silty sand and quartzitic sandstone pebbels. Crushing, screening, stockpiling and transporting material from site.	Potential health and safety risks to employees.	 Stocked first aid box. Level 1 certified first aider. All appointments in terms of the Mine Health and Safety Act, 1996. 	Role: Site Manager to ensure day-to-day compliance with the guidelines as stipulated in the EMPR. Compliance to be monitored by the independent Environmental Control Officer during the annual environmental audit. Responsibility: Ensure adequate ablution facilities and water for human consumption is daily available on site.	Applicable throughout operational-, and decommissioning phases. Daily compliance monitoring by site management. Annual compliance monitoring of site by an Environmental Control Officer.

MON	NITORING	FUNCTIONAL REQUIREMENTS FOR MONITORING	ROLES AND RESPONSIBILITIES (FOR THE EXECUTION OF THE MONITORING PROGRAMMES)	MONITORING AND REPORTING FREQUENCY AND TIME PERIODS FOR IMPLEMENTING IMPACT MANAGEMENT ACTIONS
Sloping and landscaping upon closure of the mining area.			 Ensure that workers have access to the correct PPE as required by law. Manage all operations in compliance with the Mine Health and Safety Act, 1996 (Act No 29 of 1996). 	

I) Indicate the frequency of the submission of the performance assessment/environmental audit report.

The Environmental Audit Report in accordance with Appendix 7 as prescribed in Regulation 34 of the EIA Regulations, 2014 (as amended) will annually be submitted to DMRE for compliance monitoring purposes or in accordance with the time period stipulated by the Environmental Authorisation.

m) Environmental Awareness Plan

i) Manner in which the applicant intends to inform his or her employees of any environmental risk which may result from their work.

Once the Applicant received the mining permit and may commence with the proposed activity, a copy of the Environmental Management Programme will be handed to the site manager for his perusal. Issues such as the mining boundaries, fire principals and waste handling will be discussed.

An induction meeting will be held with all the site workers to inform them of the Basic Rules of Conduct regarding the environment.

ii) Manner in which risk will be dealt with in order to avoid pollution or the degradation of the environment.

The operations manager must ensure that he/she understands the EMPR document and its requirement and commitments before any mining takes place. An Environmental Control Officer needs to check compliance of the mining activity to the management programmes described in the EMPR.

The following list represents the basic steps towards environmental awareness, which all participants in this project must consider whilst carrying out their tasks.

• Site Management:

- Stay within boundaries of site do not enter adjacent properties.
- Keep tools and material properly stored.
- Smoke only in designated areas.
- Use toilets provided report full or leaking toilets.

Water Management and Erosion:

- Check that rainwater flows around work areas and are not contaminated.
- Report any erosion.
- Check that dirty water is kept from clean water.

• Waste Management:

- Take care of your own waste
- Keep waste separate into labelled containers report full bins.
- Place waste in containers and always close lid.
- Don't burn waste.
- Pick-up any litter laying around.

• Hazardous Waste Management (Petrol, Oil, Diesel, Grease)

- Never mix general waste with hazardous waste.
- Use only sealed, non-leaking containers.
- Keep all containers closed and store only in approved areas.
- Always put drip trays under vehicles and machinery.
- Empty drip trays after rain.
- Stop leaks and spills, if safe:
 - ✓ Keep spilled liquids moving away.
 - ✓ Immediately report the spill to the site manager/supervision.
 - ✓ Locate spill kit/supplies and use to clean-up, if safe.
 - ✓ Place spill clean-up wastes in proper containers.
 - ✓ Label containers and move to approved storage area.

Discoveries:

- Stop work immediately.
- Notify site manager/supervisor.
- Includes archaeological finds, cultural artefacts, contaminated water, pipes, containers, tanks and drums, any buried structures.

Air Quality:

- Wear protection when working in very dusty areas.
- Implement dust control measures:
 - ✓ Water all roads and work areas.

- ✓ Minimize handling of material.
- ✓ Obey speed limit and cover trucks.

Driving and Noise:

- Use only approved access roads.
- Respect speed limits.
- Only use turn-around areas no crisscrossing through undisturbed and inactive areas.
- Avoid unnecessary loud noises.
- Report or repair noisy vehicles.

• Vegetation and Animal life:

- Do not remove any plants or trees without approval of the site manager.
- Do not collect firewood.
- Do not catch, kill, harm, sell or play with any animal, reptile, bird or amphibian on site.
- Report any animal trapped in the work area.
- Do not set snares or raid nests for eggs or young.

Fire Management:

- Do not light any fires on site, unless contained in a drum at demarcated area.
- Put cigarette butts in a rubbish bin.
- Do not smoke near gas, paints or petrol.
- Know the position of firefighting equipment.
- Report all fires.
- Don't burn waste or vegetation.

n) Specific information required by the Competent Authority

(Among others, confirm that the financial provision will be reviewed annually)

The Applicant undertakes to annually review and update the financial provision calculation, upon which it will be submitted to DMRE for review and approved as being sufficient to cover the environmental liability at the time and for closure of the mine at that time.

2. UNDERTAKING

Date:

Th	e EAP herewith confirms
a)	the correctness of the information provided in the reports
b)	the inclusion of comments and inputs from stakeholders and I&AP's
c)	the inclusion of inputs and recommendations from the specialist reports where relevant,
	and
d)	that the information provided by the EAP to interested and affected parties and any
	response by the EAP to comments or inputs made by interested and affected parties are
	correctly reflected herein X
fine	
Signature	of the environmental assessment practitioner:
Greenmin	ed Environmental (Pty) Ltd
Name of C	Company:
17 Januar	y 2025
-	

APPENDIX A REGULATION 2(2) MINE MAP



APPENDIX B LOCALITY MAP AND LAND USE MAP



APPENDIX C SITE ACTIVITIES PLAN



APPENDIX D SCREENING REPORT



APPENDIX E REHABILITATION MAP



APPENDIX F PROOF OF PUBLIC PARTICIPATION



APPENDIX G SUPPORTING IMPACT ASSESSMENT



ENVIRONMENTAL IMPACT STATEMENT

Taking the assessment of potential impacts into account, herewith please receive an environmental impact statement that summarises the impact that the proposed activity may have on the environment <u>after</u> the management and mitigation of impacts have been taken into account, with specific reference to types of impact, duration of impacts, likelihood of potential impacts actually occurring and the significance of impacts.

+

SITE ALTERNATIVE 1

			T
TYPE OF IMPACT	DURATION	LIKELIHOOD	<u>SIGNIFICANCE</u>
Site establishment & infrastructure development			
Alteration of the agricultural sense of place;	Duration of site	Possible	Low-Medium Concern
Loss of agricultural land for duration of mining;	establishment phase	Low Possibility	Low-Medium Concern
Visual intrusion as a result of site establishment;	(<1 month)	Low Possibility	Low-Medium Concern
Potential impact on fauna within the footprint area;		Low Possibility	Low Concern
Potential impact on vegetation and listed and/or protected plant species		Low Possibility	Low Concern
Dust nuisance due to site establishment		Low Possibility	Low-Medium Concern
Potential impact on archaeological artefacts;		Low Possibility	Low Concern
Work opportunities to 6 local residents			
(Positive Impact)			
		Definite	Medium-High (+)
Construction of site access road:	Duration of site		
Visual intrusion caused by construction of site	establishment phase	Possible	Low Medium Concern
access road	(<1 month)		
Loss of stockpiled topsoil during construction		Low Possibility	Low-Medium Concern
of access road			
Dust nuisance as a result of the construction		Low Possibility	Low Concern
of access road			
Noise nuisance generated by earthmoving		Low Possibility	Low Concern
machinery.			
Potential erosion of denuded areas.		Low Possibility	Low Concern
Potential contamination of footprint area and		Low Dossibility	Low Company
surface runoff as a result of hydrocarbon		Low Possibility	Low Concern
spillages.			

ENVIRONMENTAL IMPACT STATEMENT

SITE ALTERNATIVE 1

	OHE ALIERWANIE		
Mining of silty sand and quartzitic sandstone pebbles: Soil contamination from hydrocarbon spills. Disturbance to fauna within the footprint area. Noise nuisance as a result of the mining activities. Potential impact on areas/infrastructure of heritage or cultural concern.	Duration of operational phase (5 years maximum)	Low Possibility Low Possibility Low Possibility Low Possibility Low Possibility	Low Concern Low Concern Low Concern Low Concern Low Concern
Stripping and stockpiling of topsoil and/or overburden: Visual intrusion caused by mining activities; Loss of stockpiled topsoil during mining and stockpiling; Dust nuisance as a result of the disturbance of soil; Noise nuisance generated by earthmoving machinery; Potential impact on local fauna due to disturbance and loss of available habitat; Potential erosion of denuded areas; Loss of stockpiled material due to ineffective storm water control	Duration of site establishment phase (<1 month)	Low Possibility Low Possibility Low Possibility Low Possibility Low Possibility Low Possibility Low Possibility	Low Medium Concern Low Medium Concern Low Concern Low Concern Low Concern Low Concern Low Concern Low Concern
Potential contamination of footprint area and surface runoff as a result of hydrocarbon spillages;		Possible	Low Concern
Excavation, loading and hauling to the processing plant: • Visual intrusion as a result of excavation and from loading and vehicles transporting the material	Duration of operational phase (5 years maximum)	Low Possibility	Low Medium Concern
 Dust nuisance due to excavation and from loading and vehicles transporting the material; Noise nuisance as a result of the mining 		Low Possibility Low Possibility	Low Concern
activities; Unsafe working environment for employees;		Low Possibility	Low Medium Concern

ENVIRONMENTAL IMPACT STATEMENT					
SITE ALTERNATIVE 1					
Soil contamination from hydrocarbon spills		Low Possibility	Low Medium Concern		
and/or littering;Potential impact on areas of palaeontological		Low Possibility	Low Concern		
concern;Facilitation of erosion due to mining activities;		Low Possibility	Low Concern		
Processing, stockpiling and transporting of material:	Duration of an autional				
Dust nuisance generated at the processing plant;	Duration of operational phase (5 years maximum)	Low Possibility	Low Concern		
Noise nuisance stemming from operation of the processing plant;		Low Possibility	Low Concern		
Visual intrusion as a result of operation of the processing plant		Low Possibility	Low Medium Concern		
Potential contamination of environment due to improper waste management;		Low Possibility	Low Concern		
Overloading of trucks impacting road infrastructure;		Low Possibility	Low Medium Concern		
Degradation of the access road;		Low Possibility	Low Medium Concern		
Cumulative impacts: Impact the broad-scale ecological processes;	Duration of all phases	LIKELIHOOD	SIGNIFICANCE		
Transformation of intact habitat would contribute to the fragmentation of the	Duration of all phases	Low Possibility	Low Medium Concern		
landscape and would potentially disrupt the connectivity of the landscape for fauna, avifauna, and flora and impair their ability to		Low Possibility	Low Medium Concern		
respond to environmental fluctuations Impact on existing infrastructure as a direct result of the mining operation;		Low Possibility	Low Medium Concern		
Sloping and landscaping upon closure of the mining area:	Duration of	LIKELIHOOD	SIGNIFICANCE		
Safety risk posed by un-sloped areas;Erosion after rehabilitation;	decommissioning phase (±2 months)	Low Possibility Low Possibility	Low Medium Concern Low Medium Concern		

	ENVIRONMENTAL IMPACT STATEMENT					
SITE ALTERNATIVE 1						
•	Infestation of the reinstated areas by weeds		Low Possibility	Low Medium Concern		
	and invader plant species;					
•	Potential impact associated with litter/waste		Low Possibility	Low Medium Concern		
	left at the mining area.					
•	Return of the mining area to landscape feature		Definite	Medium-High (+)		
	upon closure (Positive Impact).					

APPENDIX H FINANCIAL AND TECHNICAL ABILITY



APPENDIX I INVASIVE PLANT SPECIES MANAGEMENT PLAN



APPENDIX J PHOTOGRAPHS OF THE PROPOSED SITE



APPENDIX K CV AND EXPERIENCE RECORD OF EAP



APPENDIX L CLOSURE - REHABILITATION PLAN



APPENDIX M AGRICULTURE IMPACT ASSESSMENT



APPENDIX M1 RISK ASSESSMENT



APPENDIX M2 TERRESTRIAL BIODIVERSITY IMPACT ASSESSMENT



APPENDIX M3 NOTICE OF INTENT TO DEVELOP



APPENDIX M4 LAND USE APPLICATION



APPENDIX N SITE SENSITIVITY REPORT

